PLANNING AND ZONING COMMISSION MEETING AGENDACO CITY HALL, 385 SOUTH GOLIAD, ROCKWALL, TEXAS OCTOBER 10, 2023 IN THE CITY COUNCIL CHAMBERS AT 6:00 PM

NOTES: [1] ADDITIONAL CASE INFORMATION CAN BE FOUND AT HTTPS://SITES.GOOGLE.COM/SITE/ROCKWALLPLANNING/DEVELOPMENT/DEVELOPMENT-CASES, AND [2] TO PROVIDE INPUT ON A ZONING OR SPEICIFIC USE PERMIT CASE PLEASE CLICK HERE OR CLICK ON THE LINK ABOVE AND USE THE ZONING AND SPECIFIC USE PERMIT INPUT FORM ON THE CITY'S WEBSITE.

CALL TO ORDER (I)

OPEN FORUM (II)

This is a time for anyone to address the Planning and Zoning Commission on any topic that is not already listed on the agenda for a public hearing. Per the policies of the City of Rockwall, public comments are limited to three (3) minutes out of respect for the time of other citizens. On topics raised during the OPEN FORUM, please know that the Planning and Zoning Commission is not permitted to respond to your comments during the meeting per the Texas Open Meetings Act.

CONSENT AGENDA (III)

These agenda items are administrative in nature or include cases that meet all of the technical requirements stipulated by the Unified Development Code (UDC) and Chapter 38, Subdivisions, of the Municipal Code of Ordinances, and do not involve discretionary approvals.

(1) Approval of minutes for the September 26, 2023 Planning and Zoning Commission meeting.

(2) P2023-029 (BETHANY ROSS)

Consider a request by Dakota and Claire Brewer for the approval of a Final Plat for Lots 1-3, Block A, Brewer Bend Addition being a 5.41-acre tract of land identified as Tract 4-2 and a portion of Tract 4-06, of the W.W. Ford Survey, Abstract No. 80, City of Rockwall, Rockwall County, Texas, zoned Single-Family Estate 4.0 (SFE-4.0) District, addressed as 626 Cullins Road, and take any action necessary.

(IV) PUBLIC HEARING ITEMS

This is a time for anyone to speak concerning their issues with a public hearing case. If you would like to speak regarding an item listed in this section, please submit a Request to Address the Planning and Zoning Commission (i.e. the yellow forms available at the podium or from staff). The Planning and Zoning Commission Chairman will call upon you to come forward at the proper time or will ask if anyone in the audience would like to speak. Please limit all comments to three (3) minutes out of respect for the time of other citizens.

(3) Z2023-045 (HENRY LEE)

Hold a public hearing to discuss and consider a request by Cari Foote of CFPC Investments, LLC for the approval of a Zoning Change amending Planned Development District 50 (PD-50) [Ordinance No. 17-19] for the purpose of allowing the General Personal Services land use by Specific Use Permit (SUP) for all properties within the district, being a 21.266-acre tract of land situated within the S. S. McCurry Survey, Abstract No. 146 and B. F. Boydston Survey, Abstract No. 14, City of Rockwall, Rockwall County, Texas, zoned Planned Development District 50 (PD-50) for Residential-Office (RO) District land uses, situated within the North Goliad Corridor Overlay (NGC OV) District, generally located along N. Goliad Street [SH-205] north of Olive Street and south of Live Oak Street, and take any action necessary.

(4) Z2023-046 (ANGELICA GUEVARA)

Hold a public hearing to discuss and consider a request by Javier Silva of JMS Custom Homes, LLC on behalf of Ruben Fragoso of RSR Capital, LLC for the approval of a Specific Use Permit (SUP) for Residential Infill Adjacent to an Established Subdivision for the purpose of constructing a single-family home on a 0.22-acre parcel of land identified as Lot C, Block 112, B. F. Boydston Addition, City of Rockwall, Rockwall County, Texas, zoned Planned Development District 52 (PD-52) and Single-Family 7 (SF-7) District, situated within the Southside Residential Neighborhood Overlay (SRO) District, addressed as 715 Sherman Street, and take any action necessary.

(5) Z2023-047 (BETHANY ROSS)

Hold a public hearing to discuss and consider a request by Jeff Wolf of Nexcourt, Inc. on behalf of Rafael Hidalgo for the approval of a Specific Use Permit (SUP) for Tennis Courts (Pickleball Courts) on a 0.7940-acre parcel of land identified as Lot 3, Block B, Eagle Point Estates Addition, City of Rockwall, Rockwall County, Texas, zoned Single-Family 10 (SF-10) District, situated within the Scenic Overlay (SOV) District, addressed as 1400 Ridge Road, and take any action necessary.

(6) Z2023-048 (ANGELICA GUEVARA)

Hold a public hearing to discuss and consider a request by Clay Cristy of ClayMoore Engineering on behalf of Staci Bowen of Metroplex Acquisitions for the approval of a <u>Specific Use Permit (SUP)</u> for a *Restaurant with Less Than 2,000 SF with a Drive-Through or Drive-In* for the purpose of constructing a restaurant (*i.e. HTeaO*) on a 0.93-acre portion of a larger 5.16-acre parcel of land identified as Lot 13, Block A, Stone Creek Retail Addition, City of Rockwall, Rockwall County, Texas, zoned Planned Development District 70 (PD70) for General Retail (GR) District land uses, situated within North SH-205 Overlay (N. SH-205 OV) District, generally located at the northeast corner of the intersection of N. Goliad Street [*SH-205*] and Bordeaux Drive, and take any action necessary.

(V) DISCUSSION ITEMS

- (7) Director's Report of post City Council meeting outcomes for development cases (RYAN MILLER).
 - P2023-030: Final Plat for Lot 1, Block A, Reborn Skin Addition (APPROVED)
 - SP2023-029: Alternative Tree Mitigation Settlement Agreement for DuWest (APPROVED)
 - Z2023-038: Zoning Change for an Amendment to Planned Development District 3 (PD-3) (2ND READING; APPROVED)
 - Z2023-039: Text Amendment to Article 05, District Development Standards, of the Unified Development Code (UDC) (2ND READING; APPROVED)
 - Z2023-040: Specific Use Permit (SUP) for Residential Infill Adjacent to an Established Subdivision for 1325 Breezy Hill Lane (2ND READING; APPROVED)
 - Z2023-041: Zoning Change (AG & LI to C) (2ND READING; APPROVED)
 - Z2023-042: Specific Use Permit (SUP) for a Restaurant, with 2,000 SF of More, with Drive-Through or Drive-In at 3611 & 3775 N. Goliad Street [SH-205] (2ND READING; APPROVED)
 - Z2023-043: Specific Use Permit (SUP) for Residential Infill in an Established Subdivision for 303 Harborview Drive (2ND READING; APPROVED)

(VI) ADJOURNMENT

(VII) WORK SESSION

(1) <u>Work Session</u>. The Planning and Zoning Commission will hold a work session with City staff in the City Council meeting room immediately following the adjournment of the October 10, 2023 Planning and Zoning Commission meeting to discuss the outcomes of the 88th Legislative Session.

The City of Rockwall Planning and Zoning Commission reserves the right to adjourn into executive session at any time to discuss any matters listed on the agenda above, as authorized by Texas Local Government Code §55.071 (Consultation with City Attorney) or any other exception allowed under Chapter 551 of the Texas Local Government Code.

This facility is wheelchair accessible and accessible parking spaces are available. Request for accommodations or interpretive services must be made 48 hours prior to this meeting. Please contact the City Secretary's Office at (972) 772-6406 for further information.

I, Melanie Zavala, Planning and Zoning Coordinator for the City of Rockwall, Texas, do hereby certify that this Agenda was posted at City Hall, in a place readily accessible to the general public at all times, on <u>October 6, 2023</u> at 5:00 PM, and remained so posted for at least 72 continuous hours preceding the scheduled time of said meeting.

MINUTES

PLANNING AND ZONING COMMISSION WORK SESSION MEETING CITY HALL, 385 SOUTH GOLIAD STREET, ROCKWALL, TEXAS <u>SEPTEMBER 26, 2023</u> IN THE CITY COUNCIL CHAMBERS AT 6:00 PM

<u>NOTES</u>: [1] ADDITIONAL CASE INFORMATION CAN BE FOUND AT <u>HTTPS://SITES.GOOGLE.COM/SITE/ROCKWALLPLANNING/DEVELOPMENT/DEVELOPMENT-CASES</u>, AND [2] TO PROVIDE INPUT ON A ZONING OR SPEICIFIC USE PERMIT CASE PLEASE <u>CLICK HERE</u> OR CLICK ON THE LINK ABOVE AND USE THE ZONING AND SPECIFIC USE PERMIT INPUT FORM ON THE CITY'S WEBSITE.

I.CALL TO ORDER

Vice-Chairman Womble called the meeting to order at 6:00 PM. Commissioners present were Brian Llewelyn, Kyle Thompson, Jay Odom, Ross Hustings, and Jean Conway. Absent from the meeting was Chairman Derek Deckard. Staff members present were Director of Planning and Zoning Ryan Miller, Senior Planner Henry Lee, Planner Bethany Ross, Planning Technician Angelica Guevara, Planning Coordinator Melanie Zavala, City Engineer Amy Williams, Assistant City Engineer Jonathan Browning and Civil Engineer Madelyn Price.

II.APPOINTMENTS

1. Appointment with the Architectural Review Board (ARB) Chairman to receive the Architectural Review Board's recommendations and comments for items on the agenda requiring architectural review.

Director of Planning and Zoning Ryan Miller advised that staff would provide the ARB recommendations when staff presents the cases.

III.OPEN FORUM

This is a time for anyone to address the Planning and Zoning Commission on any topic that is not already listed on the agenda for a public hearing. Per the policies of the City of Rockwall, public comments are limited to three (3) minutes out of respect for the time of other citizens. On topics raised during the OPEN FORUM, please know that the Planning and Zoning Commission is not permitted to respond to your comments during the meeting per the Texas Open Meetings Act.

Vice-Chairman Womble explained how the open forum is conducted and asked if anyone who wished to speak to come forward at this time.

Bob Wacker 309 Featherstone Rockwall. TX 75087

Mr. Wacker came forward and expressed his concerns in regards to the Duwest Retail development, their detention pond and the conditions of approval for this project.

Director of Planning and Zoning Ryan Miller explained that the City Ordinance states the flood improvements need to be addressed before occupancy takes place. They would also need to meet the concept plan in order to build their buildings.

Stan Jefus

2606 Cypress Drive

Rockwall, TX 75087

Mr. Jefus came forward and expressed his concerns in regards to short term rentals.

Vice-Chairman Womble asked if anyone who wished to speak to come forward at this time; there being no one indicating such, Vice-Chairman Womble closed the open forum.

IV.CONSENT AGENDA

These agenda items are administrative in nature or include cases that meet all of the technical requirements stipulated by the Unified Development Code (UDC) and Chapter 38, Subdivisions, of the Municipal Code of Ordinances, and do <u>not</u> involve discretionary approvals.

2. Approval of minutes for the September 12, 2023 Planning and Zoning Commission meeting.

3. P2023-030 (BETHANY ROSS)

Consider a request by Ashley Egan for the approval of a *Final Plat* for Lot 1, Block A, Reborn Skin Addition being a 0.51-acre tract of land identified as Block 80B of the B.F. Boydston Addition, City of Rockwall, Rockwall County, Texas, zoned Residential-Office (RO) District, addressed as 108 St. Mary's Street, and take any action necessary.

60 4. SP2023-031 (HENRY LEE)

1 Consider a request by Scott Lewis of Scott Lewis Homes on behalf of Kris Sharp for the approval of an <u>Amended Site Plan</u> for a Warehouse/Office Building on 2 a 1.914-acre parcel of land identified as Lot 5, Block A, Sharp Addition, City of Rockwall, Rockwall County, Texas, zoned Planned Development District 46 (PD-

46) for Commercial (C) District land uses, generally located on the south side of Springer Road west of the intersection of Springer Road and Data Drive, and
 take any action necessary.

Commissioner Conway made a motion to approve the Consent Agenda. Commissioner Llewelyn seconded the motion which passed by a vote of 6-0.

V.ACTION ITEMS

65 66

67

68 69

70 71 72

73

92

These items are not advertised public hearings and deal with discretionary approvals for the Planning and Zoning Commission related to variances and special exceptions to the technical requirements of the Unified Development Code (UDC) or Chapter 38, Subdivisions, of the Municipal Code of Ordinances.

74 5. MIS2023-013 (ANGELICA GUEVARA)

Discuss and consider a request by Audrey Andrews for the approval of a <u>Miscellaneous Case</u> for an Exception for a Front Yard Fence for a 0.1446-acre parcel of land identified as Lot 6, Block D, Lynden Park Estates, Phase 2 Addition, zoned Planned Development District 17 (PD-17) for single-family detached, addressed as 146 Blanchard Drive, and take any action necessary.

79 Planning Technician Angelica Guevara provided a brief summary in regards to the request. On August 29, 2023 the Planning and Zoning Commission 80 denied a request with prejudice for an exception for a front yard fence that exceeded the height requirement. On August 30, 2023, the applicant 81 resubmitted a request to waive the one (1) year time limitation to resubmit an application for an exception for a front yard fence. Ultimately, on 82 September 12, 2023, the Planning and Zoning approved the applicant request to resubmit an application for an exception for a front yard fence on 83 the subject's property. The applicants fence exhibit indicates that the proposed front yard fence will be constructed using wrought-iron, be 48inches 84 in height and be more than 50% transparent, therefore the request meets all the criteria for an exception for a front yard fence. Staff should also point 85 out that that there is one other home with a wrought-iron, front yard fence in the same subdivision. Also, staff should note that the applicant's fence 86 does not appear to be intended to enclose or impair visibility of the primary structure nor appear to have a negative impact on any other adjacent 87 residential properties. With that being said, this request is a discretionary decision for the Planning and Zoning Commission.

88 89 Audrey Andrews

90 146 Blanchard Drive

91 Rockwall, TX 75032

Dr. Andrews came forward and provided additional details in regards to the request.

95 Commissioner Hustings made a motion to approve MIS2023-013. Commissioner Thompson seconded the motion which passed by a vote of 6-0. 96

97 6. SP2023-029 (HENRY LEE)

98 Discuss and consider a request by Bowen Hendrix of DuWest Realty, LLC for the approval of an <u>Amended Site Plan</u> for two (2) Restaurant/Retail Buildings on 99 an 8.63-acre tract of land identified as Tract 3-10 of the S. King Survey, Abstract No. 131, City of Rockwall, Rockwall County, Texas, being zoned Planned 100 Development District 70 (PD-70) for limited General Retail (GR) District land uses, situated within the North SH-205 Overlay (N. SH-205 OV) District, generally 101 located at the northeast corner of the intersection of E. Quail Run Road and N. Goliad Street [SH-205], and take any action necessary.

Senior Planner Henry Lee provided a brief summary in regards to the request. The applicant came forward last year and requested for approval of a site plan for two (2) restaurant buildings, since then they have decided to construct the buildings larger than before., The applicant will be keeping the same materials and same building form. The buildings will look exactly the same other than the building being larger. In addition, they updated the treescape plan to include the trees that are on the Northern side. The applicant is intending on removing the trees on that side to make the area ready for future development which will be included in the mitigation balance for this project. In addition to the amended site plan the applicant will also be requesting an alternative tree mitigation settlement agreement for a total of 371 caliper inches making a total mitigation balanceof \$37,300. If the amended site plan is approved, Planning and Zoning will be sending recommendation to City Council.

- 111 Commissioner Llewelyn asked if building B increased and building C stayed the same.
- 112113 Vice-Chairman Womble asked if it affected parking.
- 114 115 Lynn Rowland
- 116 ClayMoore Engineering
- 117 1903 Central Drive
- 118 Suite 406
- 119 **Bedford**, **TX 76021** 120

121 Mr. Rowland came forward and provided additional details in regards to the request. 122

123 Llewelyn asked if the retail side of the building is the one that's expanding.

124 125 Commissioner Conway made a motion to approve SP2023-029. Commissioner Odom seconded the motion which passed by a vote of 6-0.

126 127 VI. DISCUSSION ITEMS

128 129

129 These items are for discussion between staff and the Planning and Zoning Commission and relate to administrative information and/or cases that will come 130 forward for action or public hearing at a future Planning and Zoning Commission meeting. Public comment on these cases can take place when these items 131 are considered for action by the Planning and Zoning Commission. The anticipated Planning and Zoning Commission public hearing and/or action date for the 132 following cases is October 10, 2023.

134 7. Z2023-045 (HENRY LEE)

135 Hold a public hearing to discuss and consider a request by Cari Foote of CFPC Investments, LLC for the approval of a Zoning Change amending Planned 136 Development District 50 (PD-50) [Ordinance No. 17-19] for the purpose of allowing the General Personal Services land use by Specific Use Permit (SUP) for 137 all properties within the district, being a 21.266-acre tract of land situated within the S. S. McCurry Survey, Abstract No. 146 and B. F. Boydston Survey, 138 Abstract No. 14, City of Rockwall, Rockwall County, Texas, zoned Planned Development District 50 (PD-50) for Residential-Office (RO) District land uses, 139 situated within the North Goliad Corridor Overlay (NGC OV) District, generally located along N. Goliad Street [SH-205] north of Olive Street and south of Live 140 Oak Street, and take any action necessary. 141

142 Senior Planner Lee provided a brief summary in regards to the request. The applicant is requesting a change to Planned Development District 50 143 (PD-50) to allow general personal service land use through a Specific Use Permit (SUP) which will not change the underlying zoning of this 144 district, simply adding that land use with extra discretionary decision from Planning and Zoning Commission and City Council for each user that 145 would come in under that general personal service.

- 146 147
- Cari Foote 148 195 N Goliad
- 149 Rockwall TX 75087
- 150

133

151 Ms. Foote came forward and provided additional details in regards to the request. 152

153 Vice-Chairman Womble advised that this item will come back before the Commission for discussion or action on October 10, 2023. 154

155 8. Z2023-046 (ANGELICA GUEVARA)

156 Hold a public hearing to discuss and consider a request by Javier Silva of JMS Custom Homes, LLC on behalf of Ruben Fragoso of RSR Capital, LLC for the 157 approval of a Specific Use Permit (SUP) for Residential Infill Adjacent to an Established Subdivision for the purpose of constructing a single-family home on a 158 0.22-acre parcel of land identified as Lot C, Block 112, B. F. Boydston Addition, City of Rockwall, Rockwall County, Texas, zoned Single-Family 7 (SF-7) District, 159 situated within the Southside Residential Neighborhood Overlay (SRO) District, addressed as 715 Sherman Street, and take any action necessary. 160

161 Planning Technician Guevara provided a brief summary in regards to the request. The applicant is requesting approval of a Specific Use permit. Staff 162 would like to note that they meet all the requirements for a residential infill in a Single-Family 7 (SF-7) District, except for the garage orientation. 163

- 164 Ruben Fragoso
- 165 103 Dustin Drive
- 166 Fate, TX 75189
- 167

176

178

187

197

168 Mr. Fragoso came forward and provided additional details in regards to the request. 169

170 Planning Technician Guevara asked the applicant if they plan on subdividing the lot. 171

172 Director of Planning and Zoning Ryan Miller mentioned that the property was not subdivided correctly. They will be requiring for it to be re-platted 173 as part of this process to make sure that it is a legal subdivision of land. 174

175 Vice-Chairman Womble asked if this would affect the process.

177 Vice-Chairman Womble advised that this item will come back before the Commission for discussion or action on October 10, 2023.

179 9. Z2023-047 (BETHANY ROSS)

180 Hold a public hearing to discuss and consider a request by Jeff Wolf of Nexcourt, Inc. on behalf of Rafael Hidalgo for the approval of a Specific Use Permit 181 (SUP) for Tennis Courts (Pickleball Courts) on a 0.7940-acre parcel of land identified as Lot 3, Block B, Eagle Point Estates Addition, City of Rockwall, Rockwall 182 County, Texas, zoned Single-Family 10 (SF-10) District, situated within the Scenic Overlay (SOV) District, addressed as 1400 Ridge Road, and take any action 183 necessary. 184

185 Planner Bethany Ross provided a brief summary in regards to the request. The applicant is requesting a Specific Use Permit for a private tennis 186 court. Staff made comments in regards to the lighting of that property.

188 Jeff Wolf 189 1127 S. Airport Circle 190 Euless, TX 76040 191 192 Mr. Wolf came forward and provided additional details in regards to the request. 193 194 Commissioner Conway asked what kind of lighting it would be. 195 196

Vice-Chairman Womble asked how tall the light pole would be.

198 Vice-Chairman Womble advised that this item will come back before the Commission for discussion or action on October 10, 2023. 199

200 10. Z2023-048 (ANGELICA GUEVARA)

201 202 203 204 205 206		Hold a public hearing to discuss and consider a request by Clay Cristy of ClayMoore Engineering on behalf of Staci Bowen of Metroplex Acquisitions for the approval of a <u>Specific Use Permit (SUP)</u> for a Restaurant with Less Than 2,000 SF with a Drive-Through or Drive-In for the purpose of constructing a restaurant (<i>i.e. HTeaO</i>) on a 0.93-acre portion of a larger 5.16-acre parcel of land identified as Lot 13, Block A, Stone Creek Retail Addition, City of Rockwall, Rockwall County, Texas, zoned Planned Development District 70 (PD70) for General Retail (GR) District land uses, situated within North SH-205 Overlay (N. SH-205 OV) District, generally located at the northeast corner of the intersection of N. Goliad Street [SH-205] and Bordeaux Drive, and take any action necessary.
207 208 209		Planning Technician Guevara provided a brief summary in regards to the request. The applicant is requesting a Specific Use Permit for a restaurant with less than 2,000 SF with a drive-through. Staff is still working with the applicant to address staff comments.
210 211 212 213 214		Lynn Rowland ClayMoore Engineering 1903 Central Drive Suite 406 Bedford, TX 76021
215 216		Mr. Rowland came forward and provided additional details in regards to the request.
217 218 219		Vice-Chairman Womble advised that this item will come back before the Commission for discussion or action on October 10, 2023.
	11.	P2023-029 (BETHANY ROSS) Discuss and consider a request by Dakota and Claire Brewer for the approval of a <i>Final Plat</i> for Lots 1-3, Block A, Brewer Bend Addition being a 5.41-acre tract of land identified as Tract 4-2 and a portion of Tract 4-06, of the W.W. Ford Survey, Abstract No. 80, City of Rockwall, Rockwall County, Texas, zoned Single-Family Estate 4.0 (SFE-4.0) District, addressed as 626 Cullins Road, and take any action necessary.
225 226 227		Planner Bethany Ross provided a brief summary in regards to the request. This case will be going to Parks Board on October 3, 2023 since they will be creating two (2) lots and then it'll come back to Planning and Zoning commission.
228 229 230		John Young Willis Point, TX
231 232		Mr. Young came forward and provided additional details in regards to the request.
233 234		Vice-Chairman Womble advised that this item will come back before the Commission for discussion or action on October 10, 2023.
235 236 237 238 239	12.	SP2023-032 (HENRY LEE) Discuss and consider a request by Salvador Salcedo for the approval of a <u>Site Plan</u> for an Office/Warehouse Building on a 0.45-acre parcel of land identified as Lot 10, Block A, Municipal Industrial Park Addition, City of Rockwall, Rockwall County, Texas, being zoned Light Industrial (LI) District, addressed as 855 Whitmore Drive, and take any action necessary.
240 241 242 243 244 245 246		Senior Planner Lee provided a brief summary in regards to the request. The applicant is requesting an approval of a site plan for an office warehouse building. They do have numerous exceptions for the building, because it is completely constructed of metal. The subject property is zoned Light Industrial (LI) District, which has material requirements. The exceptions are 90% masonry, 20% stone, 10% secondary materials, primary and secondary articulation, the roof pitch and using accent brick and stone on the building. The Architectural Review Board did look at this case and they did want them to meet the roof pitch requirements and the material requirements. They also wanted them to dress up the front and to attempt to match the building that is west of the subject property.
247		Commissioner Hustings asked if there were compensatory measures.
248 249 250		Vice-Chairman Womble advised that this item will come back before the Commission for discussion or action on October 10, 2023.
	13.	Director's Report of post City Council meeting outcomes for development cases (RYAN MILLER).
253 254 255 256 257 258 259 260		 Z2023-038: Zoning Change for an Amendment to Planned Development District 3 (PD-3) (1ST READING; APPROVED) Z2023-039: Text Amendment to Article 05, <i>District Development Standards</i>, of the Unified Development Code (UDC) (1ST READING; APPROVED) Z2023-040: Specific Use Permit (SUP) for <i>Residential Infill Adjacent to an Established Subdivision</i> for 1325 Breezy Hill Lane (1ST READING; APPROVED) Z2023-041: Zoning Change (AG & LI to C) (1ST READING; APPROVED) Z2023-042: Specific Use Permit (SUP) for a <i>Restaurant, with 2,000 SF of More, with Drive-Through or Drive-In</i> at 3611 & 3775 N. Goliad Street [<i>SH-205</i>] (1ST READING; APPROVED) Z2023-043: Specific Use Permit (SUP) for <i>Residential Infill in an Established Subdivision</i> for 303 Harborview Drive (1ST READING; APPROVED)
261		Director of Planning and Zoning Ryan Miller provided a brief update about the outcome of the above referenced cases at the City Council meeting.
262 263 264	VI	. <u>ADJOURNMENT</u>
264 265 266	١	Vice-Chairman Womble adjourned the meeting at 6:44PM.
267 268		PASSED AND APPROVED BY THE PLANNING & ZONING COMMISSION OF THE CITY OF ROCKWALL, Texas, this day of, 2023.

 Attest:

Melanie Zavala, Planning Coordinator

Derek Deckard, Chairman



CITY OF ROCKWALL

PLANNING AND ZONING COMMISSION MEMORANDUM

PLANNING AND ZONING DEPARTMENT 385 S. GOLIAD STREET • ROCKWALL, TX 75087 PHONE: (972) 771-7745 • EMAIL: PLANNING@ROCKWALL.COM

TO:	Planning and Zoning Commission
DATE:	October 10, 2023
APPLICANT:	Dakota Brewer
CASE NUMBER:	P2023-029; Final Plat for Lots 1-3, Block A, Brewer Bend Addition

SUMMARY

Consider a request by Dakota Brewer for the approval of a *Final Plat* for Lots 1-3, Block A, Brewer Bend Addition being a 5.41acre tract of land identified as *Tract 4-2 and a portion of Tract 4-06, of the W.W. Ford Survey, Abstract No. 80*, City of Rockwall, Rockwall County, Texas, zoned Single-Family Estate 4.0 (SFE-4.0) District, addressed as 626 Cullins Street, and take any action necessary.

PLAT INFORMATION

- Purpose. The applicant is requesting the approval of a <u>Final Plat</u> for a 5.41-acre tract of land (*i.e. Tract 4-2 and a portion of Tract 4-06, of the W.W. Ford Survey, Abstract No. 80*) for the purpose of creating (3) parcels of land (*i.e. Lot 1-3, Block A, Brewer Bend Addition*) to facilitate the future construction of two (2) single-family homes. There is currently an existing single-family home on Lot 1, Block A.
- Background. The City Council approved Ordinance No. 04-34 annexing the subject property into the City of Rockwall on May 17, 2004 [*i.e. Case No. A2004-001*]. At the time of annexation, the subject property was zoned Agricultural (AG) District. According to the Rockwall Central Appraisal District (RCAD), currently situated on the subject property is a ~1,849 SF single-family home that was constructed in 1994, a 462 SF detached garage also constructed in 1994, a 210 SF storage shed constructed in 1999, and a 378 SF attached carport that was constructed in 2006. On March 6, 2023, the City Council approved a zoning change [*Case No. Z2023-006*] from Agricultural (AG) District to Single-Family Estate 4.0 (SFE-4.0) District. On July 13, 2023, the Board of Adjustments (BOA) approved a variance [*BOA2023-002-V*] to allow a decrease in lot depth from 250-feet to 208-feet, 9-inches on the 2.66-acre tract of land addressed as 626 Cullins Road. On August 21, 2023, the City Council approved a zoning change [*Case No. Z2023-034*] from Single-Family Estate 4.0 (SFE-4.0) District to Single-Family Estate 1.5 (SFE-1.5) District.
- ☑ On October 3, 2023, the Parks and Recreation Board reviewed the *Final Plat* and made the following recommendations concerning the proposed subdivision:
 - The property owner shall pay pro-rata equipment fees of \$1,794 (*i.e.* \$897.00 x 2 Lots), which will be due prior to the issuance of a building permit.
 - The property owner shall pay cash-in-lieu of land fees of \$3,708 (*i.e.* \$1,854.00 x 2 Lots), which will be due prior to the issuance of a building permit.
- Conformance to the Subdivision Ordinance. The surveyor has completed the majority of the technical revisions requested by staff, and this plat -- conforming to the requirements for plats as stipulated by the Chapter 38, Subdivisions, of the Municipal Code of Ordinances -- is recommended for conditional approval pending the completion of final technical modifications and submittal requirements.
- Conditional Approval. Conditional approval of this <u>Final Plat</u> by the City Council shall constitute approval subject to the conditions stipulated in the Conditions of Approval section below.

CONDITIONS OF APPROVAL

If the Planning and Zoning Commission chooses to recommend approval of the <u>Final Plat</u> for Lots 1-3, Block A, Brewer's Bend Addition staff would propose the following conditions of approval:

- (1) All technical comments from the Engineering, Planning and Fire Departments shall be addressed prior to the filing of this *Final Plat*; and,
- (2) Any construction resulting from the approval of this <u>Final Plat</u> shall conform to the requirements set forth by the Unified Development Code (UDC), the International Building Code (IBC), the Rockwall Municipal Code of Ordinances, city adopted engineering and fire codes and with all other applicable regulatory requirements administered and/or enforced by the state and federal government.

PLATTING APPLICAT MASTER PLAT (\$1 PRELIMINARY PL/ FINAL PLAT (\$300) REPLAT (\$300.00 AMENDING OR MI PLAT REINSTATE SITE PLAN APPLICA	00.00 + \$15.00 ACRE) ¹ AT (\$200.00 + \$15.00 ACRE) ¹ .00 + \$20.00 ACRE) ¹ + \$20.00 ACRE) ¹ NOR PLAT (\$150.00) MENT REQUEST (\$100.00) TION FEES: 00 + \$20.00 ACRE) ¹	ng Department 37 INDICATE THE TYPE OF D	DEVELOPMEN ZONING DEVELOPMEN ZONIN DEVELOPMEN SPEC DEVELOPMEN SPEC DEVELOPMEN SPEC NOTES: 1: IN DETER PER AGRE A	PLANI NOTE: CITY L SIGNE DIREC CITY E NT REQ NG CHAI IFIC USI EVELOP APPLICA REMOV NCE RE MINING TH	UNTIL THE PLANNING D BELOW. TOR OF PLANNING: MGINEER: UEST [SELECT ON ATION FEES: NGE (\$200.00 + \$1: E PERMIT (\$200.00 MENT PLANS (\$20 MENT PLANS (\$20 ATION FEES: YAL (\$75.00) EQUEST/SPECIAL WE FEE, PLEASE USE THI TOR REQUESTS ON LESS TOR REQUESTS ON LESS	S NOT CONSIDE S DIRECTOR AN ILY ONE BOXJ 5.00 ACRE) ¹ 9 + \$15.00 ACR 0.00 + \$15.00 A EXCEPTIONS E EXACT ACREAGE THAN ONE ACRE.	E) 1 & 2 ACRE) 1 (\$100.00) 2 WHEN MULTIPLYING BY THE ROUND UP TO ONE (1) ACRE.
AMENDED SITE P	LAN/ELEVATIONS/LANDSCA	PING PLAN (\$100.00)	2: A <u>\$1,000.</u> INVOLVES (PERMIT.	ONSTRUC	TION WITHOUT OR NO	IN COMPLIANCE	E FOR ANY REQUEST THAT TO AN APPROVED BUILDING
ADDRESS	CMATION [PLEASE PRINT] 626 CULLINS	Rd.					
SUBDIVISION	W.W. Ford Sn.	WEY A-80			LOT		BLOCK
	Cullins Rd. 9	I FM 549					
GENERAL LOCATION	towned that you have a second s						
	N AND PLATTING IN	FURMATION [PLEASE]	P RINT] CURREN	IT 110=	SFE - a	0	
CURRENT ZONING	SFE - 4 Cre - 15				SFE-		
PROPOSED ZONING	SFE - 1.5		PROPOSE	DUSE			2
ACREAGE	5.41	LOTS [CURRENT]				PROPOSED]	3
REGARD TO ITS AF RESULT IN THE DEI	PLATS: BY CHECKING THIS BC PROVAL PROCESS, AND FAILU VIAL OF YOUR CASE.	IRE TO ADDRESS ANY OF ST	AFF'S COMME	ENTS BY	THE DATE PROVIDE	ED ON THE DEV	ELOPMENT CALENDAR WILL
OWNER/APPLICA	NT/AGENT INFORMA Dakota & Clain Austen & Sar	TION IPLEASE PRINT/CHEC	CK THE PRIMA	RY CON	TACT/ORIGINAL SIG	NATURES ARE	REQUIRED]
	Austen & Sar	a Brewer			Same as	owner	
CONTACT PERSON	Dakota Brei		CONTACT PE				
ADDRESS	lette Cullins K	1 75030	ADD	RESS			
	Rockwall, T			2 710			
CITY, STATE & ZIP	072 712 110		CITY, STATE	HONE			
PHONE	972 743 668 Pakota. Brewer			-MAIL			
NOTARY VERIFIC BEFORE ME, THE UNDERS STATED THE INFORMATIO	ATION [REQUIRED] SIGNED AUTHORITY, ON THIS D N ON THIS APPLICATION TO BE	AY PERSONALLY APPEARED TRUE AND CERTIFIED THE F	Dakota	5 A	usten Brew	[OWNER]	THE UNDERSIGNED, WHO
	AM THE OWNER FOR THE PURPO TO COVER THE CO 20 BY SIGNIN WITHIN THIS APPLICATION TO N WITH THIS APPLICATION, IF SU	ST OF THIS APPLICATION, HAS G THIS APPLICATION, I AGREE THF PUBLIC THF CITY IS A	BEEN PAID TO THAT THE CIT ALSO AUTHORI	THE CITY TY OF RO IZED ANU	y of Rockwall on ()CKWALL (I.E. "CITY")) PERMITTED TO RE	HIS THE IS AUTHORIZED PRODUCE ANY	AND PERMITTED TO PROVIDE COPYRIGHTED INFORMATION
		10 RUS	vst	202	5 JULIARY	1111	T ESQUIVEL Public, State of Texas
GIVEN UNDER MY HAND A	ND SEAL OF OFFICE ON THIS T	Jahote Blower	or toxis	 140161		Comm	. Expires 02-11-2025
NOTARY PUBLIC IN AND F	OWNER'S SIGNATORE	T. 285	-			INDIAL EVIDENC	8H-HD-124933117
DE	ELOPMENT APPLICATION + C	TY OF ROCKWALL + 385 GOL	ITH GOLIAD S	TREET +	ROCKWALL, TX 750		an un a constant a second de la calega de la c

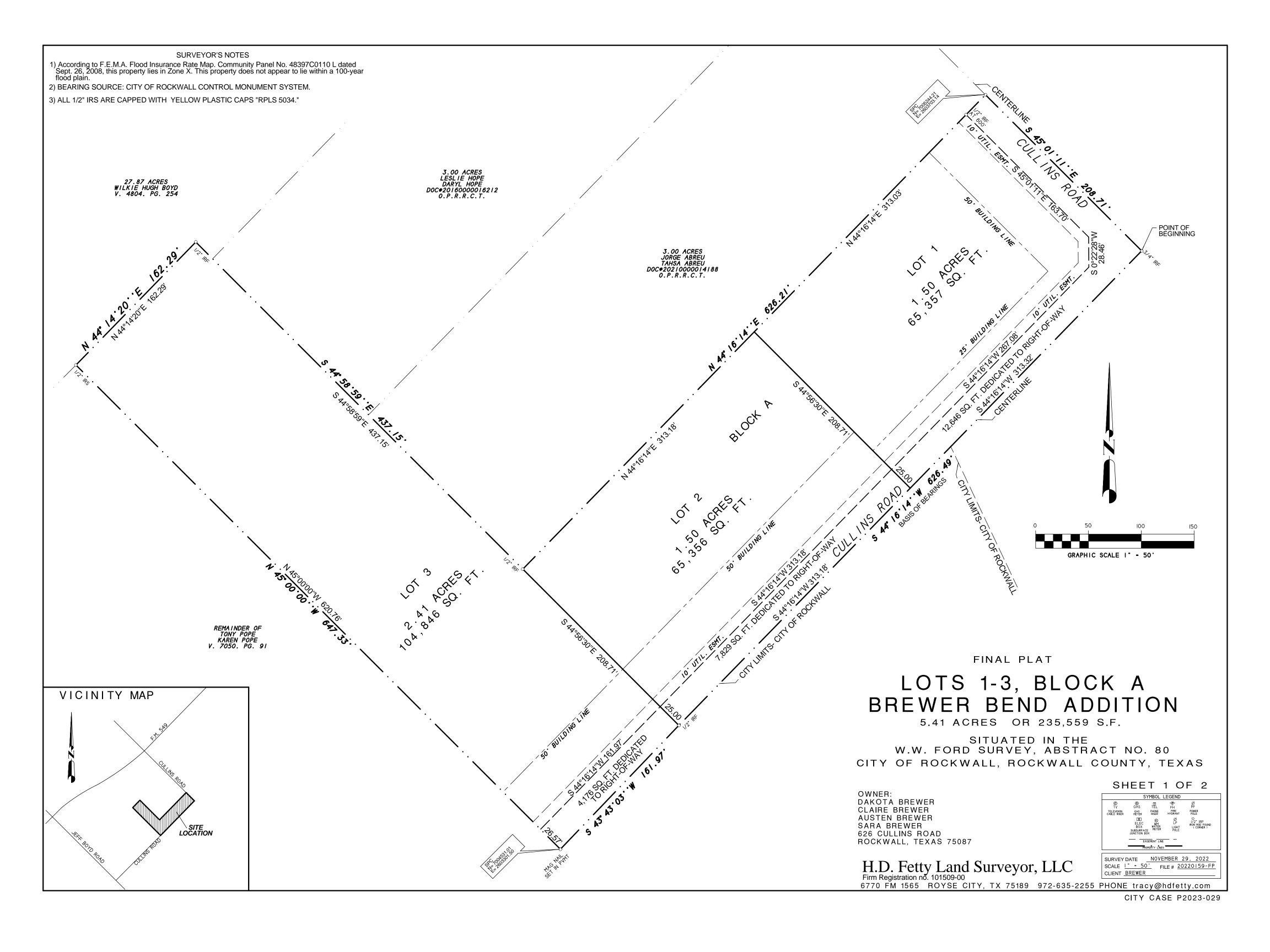




City of Rockwall Planning & Zoning Department 385 S. Goliad Street Rockwall, Texas 75087 (P): (972) 771-7745 (W): www.rockwall.com

The City of Rockwall GIS maps are continually under development and therefore subject to change without notice. While we endeavor to provide timely and accurate information, we make no guarantees. The City of Rockwall makes no warranty, express or implied, including warranties of merchantability and fitness for a particular purpose. Use of the information is the sole responsibility of the user.





OWNER'S CERTIFICATE (Public Dedication

STATE OF TEXAS COUNTY OF ROCKWALL

WHEREAS DAKOTA BREWER & CLAIRE BREWER and AUSTEN BREWER & SARA BREWER, BEING THE OWNERS OF A TRACT OF land in the County of Rockwall, State of Texas, said tract being described as follows:

All that certain lot, tract or parcel of land situated in the W. W. Ford Survey, Abstract No. 80, City of Rockwall, Rockwall County, Texas, and being all of a tract of land as described in a Warranty deed from Erin Pope to Tony Pope and Karen Pope, dated June 14, 1994 and being recorded in Volume 915, Page 141 of the Real Property Records of Rockwall County, Texas, and being part of a 90 acre tract as recorded in Volume 67, Page 417, Deed Records, Rockwall County, Texas, and being a part of a 23.429 acres tract of land as described in a Warranty deed from Erin Pope to Tony Pope and Karen Pope, dated December 15, 2012 and being recorded in Volume 7050, Page 91 of the Official Public Records of Rockwall County, Texas, and being recorded in Volume 7050.

BEGINNING at a 3/4" iron rod found for corner at the intersection of a turn in Cullins Road, said point being at the east most corner of said Pope tract and 90 acres tract of land;

THENCE S. 44 deg. 16 min. 14 sec. W. along the center of Cullins Road and southeast boundary of said Pope tract and 90 acres tract, a distance of 626.49 feet to a 1/2" iron rod found for corner; THENCE S. 43 deg. 43 min. 03 sec. W. along the pavement of Cullins Road and southeast boundary of said Pope 23.429 acres tract, a distance of 161.97 feet to a Mag Nail set for corner;

THENCE N. 45 deg. 00 min. 00 sec. W., at 28.5 feet pass a 1/2" iron rod set for witness and continuing for a total distance of 647.33 feet to a 1/2" iron rod set for corner in the northwest boundary line of said Pope 23.429 acres tract of land;

THENCE N. 44 deg. 14 min. 20 sec. E. along the northwest boundary of Pope 23.429 acres tract, a distance of 162.29 feet to a 1/2" iron rod found for corner at the north most corner of Pope 23.429 acres tract of land;

THENCE S. 44 deg. 58 min. 59 sec. E. a distance of 437.15 feet to a 1/2" iron rod found for corner at the west corner of said 3.00 acres tract;

THENCE N. 44 deg. 16 min. 14 sec. E. at 600.0 feet pass a 1/2" iron rod found for witness and continuing for a total distance of 626.21 feet to a point for corner in Cullins Road

THENCE S. 45 deg. 01 min. 11 sec. E. along the center of Cullins Road, a distance of 208.71 feet to the POINT OF BEGINNING and containing 235,559 square feet or 5.41 acres of land. NOW, THEREFORE, KNOW ALL MEN BY THESE PRESENTS:

STATE OF TEXAS COUNTY OF ROCKWALL

We the undersigned owners of the land shown on this plat, and designated herein as BREWER BEND ADDITION, LOTS 1-3, BLOCK A, an Addition to the City of Rockwall, Texas, and whose name is subscribed hereto, hereby dedicate to the use of the public forever all streets, alleys, parks, water courses, drains, easements and public places thereon shown on the purpose and consideration therein expressed. I further certify that all other parties who have a mortgage or lien interest in BREWER BEND ADDITION, LOTS 1-3, BLOCK A, have been notified and signed this plat.

We understand and do hereby reserve the easement strips shown on this plat for the purposes stated and for the mutual use and accommodation of all utilities desiring to use or using same. We also understand the following;

No buildings shall be constructed or placed upon, over, or across the utility easements as described herein.

2. Any public utility shall have the right to remove and keep removed all or part of any buildings, tences, trees, shrubs, or other growths or improvements which in any way endanger or interfere with construction, maintenance or efficiency of their respective system on any of these easement strips; and any public utility shall at all times have the right of ingress or egress to, from and upon the said easement strips for purpose of construction, reconstruction, inspecting, patrolling, maint aining, and either adding to or removing all or part of their respective system without the necessity of, at any time, procuring the permission of anyone.

3. The City of Rockwall will not be responsible for any claims of any nature resulting from or occasioned by the establishment of grade of streets in the subdivision.

4. The developer and subdivision engineer shall bear total responsibility for storm drain

5. The developer shall be responsible for the necessary facilities to provide drainage patterns and drainage controls such that properties within the drainage area are not adversely affected by storm drainage from the development.

6. No house dwelling unit, or other structure shall be constructed on any lot in this addition by the owner or any other person until the developer and/or owner has complied with all requirements of the Subdivision Regulations of the City of Roc kwall regarding improvements with respect to the entire block on the street or streets on which property abuts, including the actual installation of streets with the required base and paving, curb and gutter, water and sewer, drainage structures, storm structures, storm sewers, and alleys, all according to the specifications of the City of Rockwall; or

Until an escrow deposit, sufficient to pay for the cost of such improvements, as determined by the city's engineer and/or city administrator, computed on a private commercial rate basis, has been made with the city secretary, accompanied by an agreement signed by the developer and/or owner, authorizing the city to make such improvements at prevailing private commercial rates, or have the same made by a contractor and pay for the same out of the escrow deposit, should the developer an d/or owner fail or refuse to install the required improvements within the time stated in such written agreement, but in no case shall the City be obligated to make such improvements itself. Such deposit may be used by the owner and/or developer as progress payments as the work progresses in making such improvements by making certified requisitions to the city secretary, supported by evidence of work done; or

Until the developer and/or owner files a corporate surety bond with the city secretary in a sum equal to the cost of such improvements for the designated area, guaranteeing the installation thereof within the time stated in the bond, which time shall be fixed by the city council of the City of Rockwall.

We further acknowledge that the dedications and/or exaction's made herein are proportional to the impact of the subdivision upon the public services required in order that the development will comport with the present and future growth needs of the City; We, our successors and assigns hereby waive any claim, damage, or cause of action that We may have as a result of the dedication of exaction's made herein.

DAKOTA BREWER

CLAIRE BREWER

AUSTEN BREWER

SARA BREWER

STATE OF TEXAS COUNTY OF ROCKWALL

Before me, the undersigned authority, on this day personally appeared DAKOTA BREWER known to be the person whose name is subscribed to the foregoing instrument, and acknowledged to me that he executed the same for the purpose and consideration therein stated.

Given upon my hand and seal of office this _____day of _

Notary Public in and for the State of Texas

My Commission Expires:

STATE OF TEXAS COUNTY OF ROCKWALL

Before me, the undersigned authority, on this day personally appeared AUSTEN BREWER known to me to be the person whose name is subscribed to the foregoing instrument, and acknowledged to me that he executed the same for the purpose and consideration therein stated.

Given upon my hand and seal of office this _____day of _

Notary Public in and for the State of Texas

My Commission Expires:

GENERAL NOTES

(1) Subdivider's Statement. Selling a portion of this addition by metes and bounds is unlawful and a violation of the Subdivision Ordinance of the City of Rockwall and Chapter 212, Municipal Regulation of Subdivisions and Property Development, of the Texas Local Government Code, and shall be subject to the City of Rockwall withholding utilities and building permits.

(2) Public Improvement Statement. It shall be the policy of the City of Rockwall to withhold issuing buildings permits until all streets, water, sewer and storm drainage systems have been accepted by the City. The approval of a subdivision plat by the City of Rockwall does not constitute any representation, assurance or guarantee that; any building within such subdivision plat shall be approved, authorized, or permit issued, nor shall such approval constitute any representation, assurance or guarantee by the City of Rockwall of the adequacy and availability for water and sanitary sewer for personal use and fire protection within such subdivision plat, as required under the Subdivision Ordinance of the City of Rockwall.

(3) Drainage and Detention Easements. The property owner shall be responsible for maintaining, repairing, and replacing and shall bear sole liability of all systems within the drainage and detention easements.

(4) Fire Lanes. All Fire Lanes will be constructed, maintained, repaired and replaced by the property owner. Fire Lanes shall be constructed in accordance with the approved Civil Engineering Plans for both on-site and off-site Fire Lane improvements. (5) Street Appurtenances. All decorative signage, posts, or lights installed in public right-of-way shall be installed, maintained, repaired, and replaced by the Homeowner's Association (HOA).

known to me to be the person whose name is subscribed to the

Given upon my hand and seal of office this _____day of __

Notary Public in and for the State of Texas

My Commission Expires:

STATE OF TEXAS COUNTY OF ROCKWALL

STATE OF TEXAS COUNTY OF ROCKWALL

consideration therein stated.

Before me, the undersigned authority, on this day personally appeared SARAH BREWER known to me to be the person whose name is subscribed to the foregoing instrument, and acknowledged to me that he executed the same for the purpose and consideration therein stated.

Before me, the undersigned authority, on this day personally appeared CLAIRE BREWER

foregoing instrument, and acknowledged to me that he executed the same for the purpose and

Given upon my hand and seal of office this _____day of

Notary Public in and for the State of Texas

My Commission Expires:

SURVEYOR'S CERTIFICATE NOW, THEREFORE KNOW ALL MEN BY THESE PRESENTS: THAT I, Harold D. Fetty, III, R.P.L.S. No. 5034, do hereby certify that I prepared this plat from an actual and accurate survey of the land, and that the corner monuments shown thereon were properly placed under my personal supervision.

Harold D. Fetty, III Registered Professional Land Surveyor No. 5034



APPROVED

I hereby certify that the above and foregoing plat of BREWER BEND ADDITION, LOTS 1-3, BLOCK A, an addition to the City of Rockwall, Texas, an addition to the City of Rockwall, Texas, was approved by the City Council of the City of Rockwall on the _____ day of ______. This approval shall be invalid unless the approved plat for such addition is recorded in the office of the County Clerk of Rockwall, County, Texas, within one hundred eighty (180) days from said date of final approval. Said addition shall be subject to all the requirements of the Subdivision Regulations of the City of Rockwall

Mayor, City of Rockwall

Planning and Zoning Commission Chairman

City Secretary

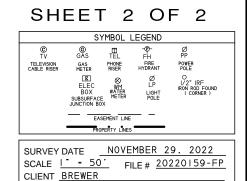
City Engineer

FINAL PLAT

LOTS 1-3, BLOCK A BREWER BEND ADDITION 5.41 ACRES OR 235,559 S.F.

SITUATED IN THE W.W. FORD SURVEY, ABSTRACT NO. 80 CITY OF ROCKWALL, ROCKWALL COUNTY, TEXAS

OWNER: DAKOTA BREWER CLAIRE BREWER AUSTEN BREWER SARA BREWER 626 CULLINS ROAD ROCKWALL, TEXAS 75087



H.D. Fetty Land Surveyor, LLC Firm Registration no. 101509-00 6770 FM 1565 ROYSE CITY, TX 75189 972-635-2255 PHONE tracy@hdfetty.com

CITY CASE P2023-029



CITY OF ROCKWALL

PLANNING AND ZONING COMMISSION MEMORANDUM

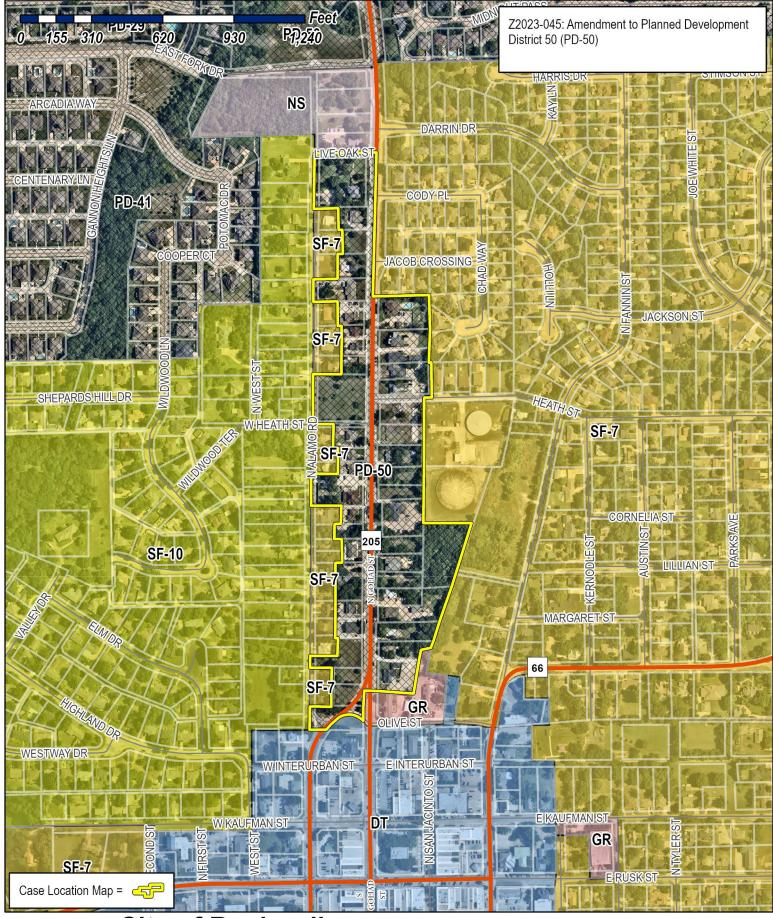
PLANNING AND ZONING DEPARTMENT 385 S. GOLIAD STREET • ROCKWALL, TX 75087 PHONE: (972) 771-7745 • EMAIL: PLANNING@ROCKWALL.COM

TO:	Planning and Zoning Commission
DATE:	October 10, 2023
APPLICANT:	Cari Foote; CFPC Investments, LLC
SUBJECT:	Z2023-045; Amendment to Planned Development District 50 (PD-50)

On September 15, 2023, the applicant, Cari Foote of CFPC Investments, submit an application requesting that Planned Development District 50 (PD-50) be amended to allow the *General Personal Service* land use through a Specific Use Permit (SUP). According to the applicant's letter, the intent of the request is to allow for a greater variety of tenants within Planned Development District 50 (PD-50). According to Article 13, *Definitions*, of the Unified Development Code (UDC) the definition of the *General Personal Service* land use is an "(e)stablishment primarily engaged in providing services generally involving the care of the person and/or his/her apparel including but not limited to barber and beauty shops, dressmaking, shoe shining, dry-cleaning and laundry pick-up stations, tailor or seamstress, and salons/health clubs." Planned Development District 50 (PD-50) is a highly restrictive zoning district that was originally created to allow the residential properties along N. Goliad Street [*SH-205*] the flexibility to convert to a live/work or non-residential land use permitted within the Residential-Office (RO) District (*e.g. Antique/Collectable Sales, Banquet Facility, and/or Animal Clinic for Small Animals*) on a *case-by-case* basis through a Specific Use Permit (SUP). In reviewing the applicant's request, staff acknowledges that not all of the potential land uses permitted under the *General Personal Services* land use may not be appropriate within the district, and -- *that by allowing this land use through a Specific Use Permit (SUP)* -- the Planning and Zoning Commission and City Council retain discretion to determine if a particular use is in character with the district.

As the proposed zoning case involves modifying the land uses permitted within Planned Development District 50 (PD-50), staff has notified all property owners and residents within the Planned Development District. In addition, staff mailed out notifications to all property owners and occupants within 500-feet of the boundary of Planned Development District 50 (PD-50), and to all Homeowner's Associations (HOAs) within 1,500-feet of the boundaries of the district (*i.e. Lakeview Summit, The Preserve, and Caruth Lakes Homeowner's Associations*). This was done in accordance with the requirements of Subsection 02.03(A), *Notice of Public Hearing*, of Article 11, *Development Applications and Review Procedures*, of the Unified Development Code (UDC). Of the 378 notices mailed, staff has received three (3) notices in opposition and two (2) notices in favor of the applicant's request. Should the Planning and Zoning Commission have any questions, staff will be available at the meeting on <u>October 10, 2023</u>.

PLEASE CHECK THE	DEVELOPMENT APPLICA City of Rockwall Planning and Zoning Department 385 S. Goliad Street Rockwall, Texas 75087		PLAN NOTE CITY SIGNE DIREC CITY I	F USE ONLY NING & ZONING C THE APPLICATIC UNTIL THE PLANN ED BELOW. CTOR OF PLANNIN ENGINEER:	DN IS NOT CONS ING DIRECTOR	AND CITY ENGI	
PLATTING APPLI MASTER PLAT PRELIMINARY FINAL PLAT (\$ REPLAT (\$300. AMENDING OR PLAT REINSTA SITE PLAN APPLI SITE PLAN (\$25 AMENDED SITE	CATION FEES: (\$100.00 + \$15.00 ACRE) ¹ PLAT (\$200.00 + \$15.00 ACRE) ¹ 300.00 + \$20.00 ACRE) ¹ 00 + \$20.00 ACRE) ¹ MINOR PLAT (\$150.00) TEMENT REQUEST (\$100.00) CATION FEES: 50.00 + \$20.00 ACRE) ¹ E PLAN/ELEVATIONS/LANDSCAPING PLAN (\$100.00)	ZONING J ZONIN SPEC PD DE OTHER A TREE VARIA NOTES: N DETERI PER ACRE A 3 A \$1,000.0	APPLIC IG CHA IFIC US VELOP IPPLICA REMOV NCE RI MINING TH MOUNT. F 20 FEE W	ATION FEES: NGE (\$200.00 + E PERMIT (\$200 MENT PLANS (\$ ATION FEES: /AL (\$75.00) EQUEST/SPECIA EQUEST/SPECIA FOR REQUESTS ON LI /ILL BE ADDED TO TION WITHOUT OR I	\$15.00 ACRE) .00 + \$15.00 A 200.00 + \$15.0 AL EXCEPTION THE EXACT ACRE ESS THAN ONE ACI THE APPLICATION	1 CRE) 18.2)0 ACRE) 1 NS (\$100.00) 2 AGE WHEN MULTIPL RE, ROUND UP TO O FEE FOR ANY RE	NE (1) ACRE. QUEST THAT
	DRMATION [PLEASE PRINT]						
ADDRES	ILVIN UUVINU SINCL						
SUBDIVISIO	ISAAC PENA ADDITION	J		LOT	1	BLOCK	A
GENERAL LOCATIO						Prop. 1D	:71940
ZONING, SITE P	LAN AND PLATTING INFORMATION [PLEASE F	PRINT]					
CURRENT ZONING	RO / PD-50	CURREN	T USE	R/O			110
PROPOSED ZONIN	Amending PD-50	PROPOSEI	D USE	General Per	sonalSer	vice-SUF	>
ACREAG		1.0			S [PROPOSED		-
REGARD TO ITS RESULT IN THE L	D PLATS: BY CHECKING THIS BOX YOU ACKNOWLEDGE THA APPROVAL PROCESS, AND FAILURE TO ADDRESS ANY OF ST DENIAL OF YOUR CASE.	AFF'S COMMEI	NTS BY	THE DATE PROVI	DED ON THE DI	EVELOPMENT C	
	ANT/AGENT INFORMATION [PLEASE PRINT/CHEC			ACT/ORIGINAL S	GNATURES AR	E REQUIRED]	
	CFPC INVESTMENTS, UC						
CONTACT PERSON	onna foote	ONTACT PER					
ADDRESS	P.O. BOX 1731 MARBLE FALLS	ADDR	ESS				
CITY, STATE & ZIP	TX. 78654 830, 798, 5884	CITY, STATE 8	ZIP				
PHONE	830. 798. 5884		ONE				
E-MAIL	CFOOTE PROFESSIONAL COUNSELING.	HC E-I	MAIL				
BEFORE ME, THE UNDER	CATION [REQUIRED] RSIGNED AUTHORITY, ON THIS DAY PERSONALLY APPEARED ION ON THIS APPLICATION TO BE TRUE AND CERTIFIED THE FO	Cari Fo	de		[OWNER] THE UNDERS	GNED, WHO
"I HEREBY CERTIFY THAT LAM THE OWNER FOR THE PURPOSE OF THIS APPLICATION; ALL INFORMATION SUBMITTED HEREIN IS TRUE AND CORRECT; AND THE APPLICATION FEE OF TO COVER THE COST OF THIS APPLICATION, HAS BEEN PAID TO THE CITY OF ROCKWALL ON THIS THE DAY OF 2023 BY SIGNING THIS APPLICATION, I AGREE THAT THE CITY OF ROCKWALL (I.E. "CITY") IS AUTHORIZED AND PERMITTED TO PROVIDE INFORMATION CONTAINED WITHIN THIS APPLICATION, IF APPLICATION, I AGREE THAT THE CITY OF ROCKWALL (I.E. "CITY") IS AUTHORIZED AND PERMITTED TO PROVIDE SUBMITTED IN CONJUNCTION WITH THIS APPLICATION, IF SUCH REPRODUCTION IS ASSOCIATED OR IN RESPONSE TO A REQUEST FOR PUBLIC INFORMATION." GIVEN UNDER MY HAND AND SEAL OF OFFICE ON THIS THE <u>ID</u> DAY OF <u>CUTY</u> 20 2.3							
OWNER'S SIGNATURE					-05-2026		
NOTARY PUBLIC IN AND	NOTARY PUBLIC IN AND FOR THE STATE OF TEXAS					2026	
D	EVELOPMENT APPLICATION • CITY OF ROCKWALL • 385 SOUT	H GOLIAD STR	EET * R	OCKWALL, TX 75	087 • [P] (972)	771-7745	



City of Rockwall Planning & Zoning Department 385 S. Goliad Street Rockwall, Texas 75087 (P): (972) 771-7745 (W): www.rockwall.com

The City of Rockwall GIS maps are continually under development and therefore subject to change without notice. While we endeavor to provide timely and accurate information, we make no guarantees. The City of Rockwall makes no warranty, express or implied, including warranties of merchantability and fitness for a particular purpose. Use of the information is the sole responsibility of the user.



City of Rockwall Planning & Zoning Department 385 S. Goliad Street

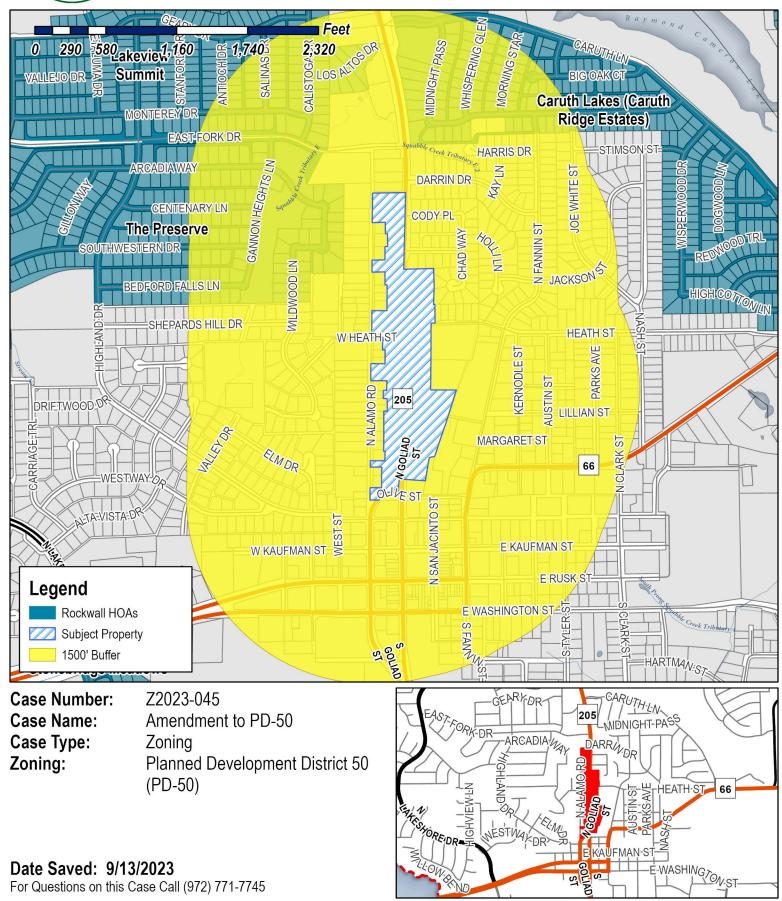
Rockwall, Texas 75087

(P): (972) 771-7745 (W): www.rockwall.com

The City of Rockwall GIS maps are continually under development and therefore subject to change without notice. While we endeavor to provide timely and accurate information, we make no guarantees. The City of Rockwall makes no warranty, express or implied, including warranties of merchantability and fitness for a particular purpose. Use of the information is the sole responsibility of the user.

P





Date Saved: 9/13/2023 For Questions on this Case Call (972) 771-7745

Lee, Henry

From:	Zavala, Melanie
Sent:	Friday, September 22, 2023 10:32 AM
Cc:	Miller, Ryan; Ross, Bethany; Lee, Henry; Guevara, Angelica
Subject:	Neighborhood Notification Program [Z2023-045]
Attachments:	Public Notice (P&Z) (09.19.2023).pdf; HOA Map (09.13.2023).pdf

HOA/Neighborhood Association Representative:

Per your participation in the <u>Neighborhood Notification Program</u>, you are receiving this notice to inform your organization that a zoning case has been filed with the City of Rockwall that is located within 1,500-feet of the boundaries of your neighborhood. As the contact listed for your organization, you are encouraged to share this information with the residents of your subdivision. Please find the attached map detailing the property requesting to be rezoned in relation to your subdivision boundaries. Additionally, below is the summary of the zoning case that will be published in the Rockwall Herald Banner on <u>September 22, 2023</u>. The Planning and Zoning Commission will hold a public hearing on <u>Tuesday. October 10, 2023 at 6:00 PM</u>, and the City Council will hold a public hearing on <u>Monday, October 16, 2023 at 6:00 PM</u>. Both hearings will take place at 6:00 PM at City Hall, 385 S. Goliad, Rockwall, TX 75087.

All interested parties are encouraged to submit public comments via email to <u>Planning@rockwall.com</u> at least 30 minutes in advance of the meeting. Please include your name, address, and the case number your comments are referring to. These comments will be read into the record during each of the public hearings. Additional information on all current development cases can be found on the City's website: <u>https://sites.google.com/site/rockwallplanning/development/development-cases.</u>

Z2023-045: Amendment to PD-50

Hold a public hearing to discuss and consider a request by Cari Foote of CFPC Investments, LLC for the approval of a <u>Zoning Change</u> amending Planned Development District 50 (PD-50) [Ordinance No. 17-19] for the purpose of allowing the General Personal Services land use by Specific Use Permit (SUP) for all properties within the district, being a 21.266-acre tract of land situated within the S. S. McCurry Survey, Abstract No. 146 and B. F. Boydston Survey, Abstract No. 14, City of Rockwall, Rockwall County, Texas, zoned Planned Development District 50 (PD-50) for Residential-Office (RO) District land uses, situated within the North Goliad Corridor Overlay (NGC OV) District, generally located along N. Goliad Street [SH-205] north of Olive Street and south of Live Oak Street, and take any action necessary.

Thank You,

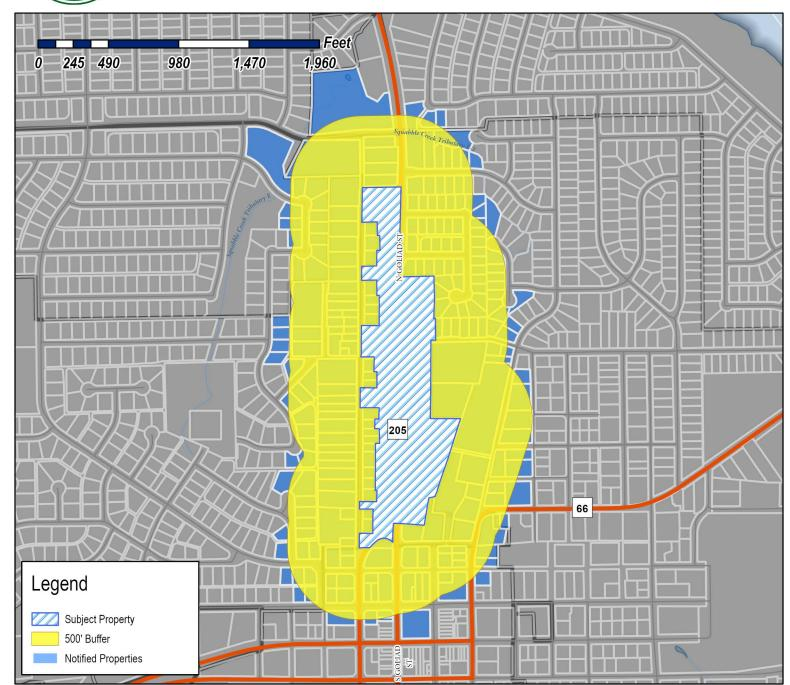
Melanie Zavala

Planning & Zoning Coordinator | Planning Dept. | City of Rockwall 385 S. Goliad Street | Rockwall, TX 75087 <u>http://www.rockwall.com/</u> 972-771-7745 Ext. 6568 City of Rockwall Planning & Zoning Department 385 S. Goliad Street

Rockwall, Texas 75087 (P): (972) 771-7745 (W): www.rockwall.com

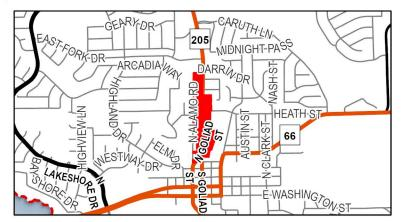
The City of Rockwall GIS maps are continually under development and therefore subject to change without notice. While we endeavor to provide timely and accurate information, we make no guarantees. The City of Rockwall makes no warranty, express or implied, including warranties of merchantability and fitness for a particular purpose. Use of the information is the sole responsibility of the user.





Case Number: Case Name: Case Type: Zoning:

Z2023-045 Amendment to PD-50 Zoning Planned Development District 50 (PD-50)



RESIDENT 100 E HEATH ROCKWALL, TX 75087

RHODES NANCY CLAYCOMB 1003 HOLLI LN ROCKWALL, TX 75087

MUMMEY MAURICE E ETUX 1010 HOLLI LANE ROCKWALL, TX 75087

> RESIDENT **104 W KAUFMAN** ROCKWALL, TX 75087

> 105 N ALAMO LLC 105 N ALAMO ROCKWALL, TX 75032

MANLEY MICHAEL J AND MARY F **1065 MIDNIGHT PASS** ROCKWALL, TX 75087

> ADDIS RUTH **1079 MIDNIGHT PASS** ROCKWALL, TX 75087

> CURANOVIC JOHN 109 ELM CREST DR ROCKWALL, TX 75087

WAGNER GERALD P 112 LOS PECES GUN BARRELL, TX 75156

STORY CATHERINE C 117 E HEATH ST ROCKWALL, TX 75087

RESIDENT 1001 HOLLI LN ROCKWALL, TX 75087

RESIDENT 1005 HOLLI LN ROCKWALL, TX 75087

RESIDENT **102 W KAUFMAN** ROCKWALL, TX 75087

RESIDENT 105 OLIVE ST ROCKWALL, TX 75087

WIMPEE JOE 105 W KAUFMAN ST ROCKWALL, TX 75087

107 E KAUFMAN ROCKWALL, TX 75087

RESIDENT **108 INTERURBAN**

RESIDENT 109 N GOLIAD ROCKWALL, TX 75087

113 E HEATH ST ROCKWALL, TX 75087

GARRISON MONA AND RONALD **119 E HEATH STREET** ROCKWALL, TX 75087

RESIDENT 1001 N GOLIAD ROCKWALL, TX 75087

RESIDENT 101 E RUSK ROCKWALL, TX 75087

CALLIER JENNA AND LOGAN 104 RUSH CREEK HEATH, TX 75032

> LOFLAND WILLIAM B 105 E KAUFMAN ST ROCKWALL, TX 75087

RESIDENT **106 W KAUFMAN** ROCKWALL, TX 75087

MORGAN JEFFREY E 1071 MIDNIGHT PASS ROCKWALL, TX 75087

RESIDENT **109 E KAUFMAN** ROCKWALL, TX 75087

RESIDENT 111 N GOLIAD ST ROCKWALL, TX 75087

RESIDENT 115 E HEATH ST ROCKWALL, TX 75087

SFR TEXAS ACQUISITIONS 3 LLC 120 S RIVERSIDE PLAZA #2000 CHICAGO, IL 60606

ROCKWALL, TX 75087

HILL TOBY VERN H & ANGELA DAWN

RESIDENT

HPA TEXAS SUB 2017-1 LLC 120 S RIVERSIDE PLZ STE 2000 CHICAGO, IL 60606

DAFFRON JAMES R AND DEBBIE A 12207 DARK HOLLOW RD ROCKWALL, TX 75087

> SWIERCINSKY JOSHUA L 1355 CLUBHILL DR ROCKWALL, TX 75087

VANDERSLICE ROBERT 1408 S LAKESHORE DRIVE ROCKWALL, TX 75087

RAYWAY PROPERTIES LLC 1572 N MUNSON RD ROYSE CITY, TX 75189

MCKEE RICHARD AND KALASI 16713 MEADOWBROOK BV FORNEY, TX 75126

ARISTA KAUFMAN LLC 1717 MAIN STREET SUITE 2950 DALLAS, TX 75201

FRYER WILLIAM L III AND LAUREN S **193 JACOB CROSSING** ROCKWALL, TX 75087

> CROY DANNY L 195 CODY PL ROCKWALL, TX 75087

GALLEGOS JUAN ADOLFO 197 DARRIN DR ROCKWALL, TX 75087

FITE CENTRE LLC **1200 FRONTIER TRAIL** ROCKWALL, TX 75032

380 PROPERTY INC 12207 DARK HOLLOW RD ROCKWALL, TX 75087

> LOZANO MANUEL A 1388 S FM 740 HEATH, TX 75126

DOUBLE T VENTURES LLC 1500 S KREYMER LN WYLIE, TX 75098

WRIGHT JOHN M & SUSAN L 1605 SEASCAPE CT ROCKWALL, TX 75087

> CGC GROUP INC 1690 LAKE FOREST DR ROCKWALL, TX 75087

BARNETT JOSEPH RODNEY & LADONNA 1855 HIDDEN HILLS ROCKWALL, TX 75087

> BLACK SHIRLEY M **193 PORT SAINT CLAIRE** ARANSAS PASS, TX 78336

196 JACOB CROSSING ROCKWALL, TX 75087

RESIDENT 198 CODY PLACE ROCKWALL, TX 75087 RAC OF ROCKWALL LLC 1220 CRESTCOVE ROCKWALL, TX 75087

LEAL CAROL RHEA 1307 RIDGE ROAD #2317 ROCKWALL, TX 75087

VANDERSLICE R D AND LYNN 1408 S LAKESHORE DR ROCKWALL, TX 75087

MILNER JOHN R AND SHARON G 1521 COUNTY ROAD 3327 GREENVILLE, TX 75402

MEYERS STUART A & BRENDA S 1614 S LAKESHORE DR ROCKWALL, TX 75087

> CRAWFORD STEVE 1709 GASLIGHT CT SEABROOK, TX 77586

CARLON WILLIAM ANDREW **192 JACOB CROSSING** ROCKWALL, TX 75087

> RESIDENT 194 CODY PLACE ROCKWALL, TX 75087

STEWART DEBORAH LYNN **196 DARRIN DR** ROCKWALL, TX 75087

KANSIER GAYLE 198 DARRIN DR ROCKWALL, TX 75087

RESIDENT

DOOLEY RHONDA N 19801 E 86TH ST N OWASSO, OK 74055

YOUNG BARBARA NEUMANN 199 CODY PLACE ROCKWALL, TX 75087

> RESIDENT 200 JACOB CROSSING ROCKWALL, TX 75087

MCWHIRTER CRAIG L 201 DARRIN DR ROCKWALL, TX 75087

RESIDENT 201 N ALAMO ROCKWALL, TX 75087

GANDY GEORGIA KNEL 202 DARRIN DR ROCKWALL, TX 75087

LAZY DALE PARTNERS LP 202 NORTH SAN JACINTO ROCKWALL, TX 75087

DAVIS ROBERT C 203 DARRIN ROCKWALL, TX 75087

NELSON THERESE D 204 DARRIN DR ROCKWALL, TX 75087

RESIDENT 204 N WEST ST ROCKWALL, TX 75087 RESIDENT 199 DARRIN DR ROCKWALL, TX 75087

917 PROPERTIES LLC 2 MANOR COURT HEATH, TX 75032

SELLERS ROBERT STEVEN 200 DARRIN DRIVE ROCKWALL, TX 75087

COMMUNITY BANK 201 E KAUFMAN ST ROCKWALL, TX 75087

RESIDENT 202 INTERURBAN ST ROCKWALL, TX 75087

LOVELL CHRISTINE MARRE AND JOSHUA 202 E HEATH ROCKWALL, TX 75087

> RESIDENT 203 JACOB CROSSING ROCKWALL, TX 75087

BLANKENSHIP JAMES WISE & LISA 203 E HEATH ST ROCKWALL, TX 75087

HATCHER MATTHEW S & IRENE 204 HARRIS DR ROCKWALL, TX 75087

> RESIDENT 204 W HEATH ST ROCKWALL, TX 75087

RESIDENT 199 JACOB CROSSING ROCKWALL, TX 75087

VANILLA BEAN PROPERTIES, SERIES 5 LLC 2 MANOR COURT HEATH, TX 75032

> RESIDENT 201 OLIVE ST ROCKWALL, TX 75087

CITY LIFT STATION 201 E WASHINGTON ST ROCKWALL, TX 75087

MILLER ROBERT AND KATY 202 CODY PL ROCKWALL, TX 75087

> RESIDENT 202 N WEST ST ROCKWALL, TX 75087

CLAY KAREN L 203 CODY PL ROCKWALL, TX 75087

CANO OSCAR & NANCY 203 N. ALAMO RD ROCKWALL, TX 75087

PHILLIPS TERESA 204 JACOB CROSSING ROCKWALL, TX 75087

NBN COMMERCIAL GROUP LLC 2040 N BELT LINE RD STE 400 MESQUITE, TX 75150 DRAKE EDWARD J II & JENNIFER R 205 DARRIN DRIVE ROCKWALL, TX 75087

> RUDOLPH COLLIN J 206 DARRIN DRIVE ROCKWALL, TX 75087

> RESIDENT 207 DARRIN DR ROCKWALL, TX 75087

> RESIDENT 208 JACOB CROSSING ROCKWALL, TX 75087

> HENSON ORA LOUISE 209 DARRIN DR ROCKWALL, TX 75087

> CALDWELL KARISSA A 211 CODY PLACE ROCKWALL, TX 75087

WELLS LEE E & LYNDA S 2146 HARRELL STREET GREENVILLE, TX 75402

DUZAN TIMOTHY AND ANGELA 219 CODY PL ROCKWALL, TX 75087

SEYMORE INVESTMENTS LLC 242 C NATIONAL DR ROCKWALL, TX 75032

> HOLLON GREGORY D 2778 S FM 549 ROCKWALL, TX 75032

ESTATE OF ELAINE I PETERSON 2054 BRUCE RD MARTIN, GA 30557

> RESIDENT 206 N FANNIN ST ROCKWALL, TX 75087

RESIDENT 207 JACOB CROSSING ROCKWALL, TX 75087

ADAMS FAITH INVESTMENT LLC 208 SUMMIT RIDGE ROCKWALL, TX 75087

> CONFIDENTIAL 210 CODY PL ROCKWALL, TX 75087

SHIPLEY JASON P & ELIZABETH 212 JACOB XING ROCKWALL, TX 75087

> MURRAY JOHN DAVID 215 CODY PLACE ROCKWALL, TX 75087

KHATER CHARLES ETUX 2368 E FM 552 ROCKWALL, TX 75087

LAURENCE CROSSING LLC 2500 DISCOVERY BLVD SUITE 300 ROCKWALL, TX 75032

WEST MICHAEL 299 SHENNENDOAH LANE ROCKWALL, TX 75087 RESIDENT 206 CODY PLACE ROCKWALL, TX 75087

PRITCHETT JOHNETTA 206 W HEATH ST ROCKWALL, TX 75087

MITCHELL KELLI A & RYAN S WENZEL 207 CODY PL ROCKWALL, TX 75087

ESTATE OF DOSVILLE PEOPLES 208 W HEATH ST ROCKWALL, TX 75087

> RESIDENT 211 JACOB CROSSING ROCKWALL, TX 75087

FOSTER EDWARD M & TERI L 214 CODY PL ROCKWALL, TX 75087

DAVIS RICHARD S & LYNDELL R 2175 LAKE FOREST DR ROCKWALL, TX 75087

ROCKWALL RUSTIC RANCH LLC 240 WILLOWCREST ROCKWALL, TX 75032

LAURENCE CROSSING LLC 2500 DISCOVERY BLVD SUITE 300 ROCKWALL, TX 75032

> RESIDENT 301 HIGHLAND DR ROCKWALL, TX 75087

AUSTIN MICHAEL CAIN 2005 TRUST 301 COOPER COURT ROCKWALL, TX 75087

> ROCK N' ROLL REALTY LLC 301 N FANNIN ST ROCKWALL, TX 75087

FERRIS BETH 301 WILDWOOD LN ROCKWALL, TX 75087

JOHNSON AMANDA DAWN 302 ELM DRIVE ROCKWALL, TX 75087

JOY LUTHERAN CHURCH 302 N GOLIAD ST ROCKWALL, TX 75087

SOLIS JOHNNY & JULIE 3021 RIDGE RD SUITE A BOX 93 ROCKWALL, TX 75032

> WHITE SANDRA JEAN 303 HIGHLAND DR ROCKWALL, TX 75087

ADAMS-ROMANO KEVIN PATRICK & JULLIAN ROSE 303 WILLIAMS ST ROCKWALL, TX 75087

> GLASS KATHLEEN J 304 ELM DR ROCKWALL, TX 75087

> WHITE RUNELLE 305 HIGHLAND DR ROCKWALL, TX 75087

ORTAMOND DONALD J & JANA R 301 MARGARET ST ROCKWALL, TX 75087

> RESIDENT 301 N GOLIAD ST ROCKWALL, TX 75087

MATTINGLY LESLIE G AND JENNIFER S 302 ARCADIA WAY ROCKWALL, TX 75087

> WARREN PEGGY E 302 HIGHLAND DR ROCKWALL, TX 75087

BRUCE DANA G & JEANNE L 302 N SAN JACINTO ST ROCKWALL, TX 75087

> SMITH WENDY 303 DERICK DR FATE, TX 75189

RESIDENT 303 N ALAMO ROCKWALL, TX 75087

RESIDENT 304 HIGHLAND DR ROCKWALL, TX 75087

RESIDENT 304 N SAN JACINTO ROCKWALL, TX 75087

RESIDENT 305 N FANNIN ST ROCKWALL, TX 75087 BEDFORD TERRI W 301 N ALAMO RD ROCKWALL, TX 75087

RESIDENT 301 N SAN JACINTO ROCKWALL, TX 75087

LOFTUS GERALDINE J 302 E MARGARET ST ROCKWALL, TX 75087

RESIDENT 302 N FANNIN ST ROCKWALL, TX 75087

CRANE KATHERINE LYNN 302 W KAUFMAN ST ROCKWALL, TX 75087

WILLIAMS RONALD DAVID AND PATRICIA 303 ELM DR ROCKWALL, TX 75087

> ANGLE GLENDA ANNE 303 WILDWOOD LN ROCKWALL, TX 75087

> RESIDENT 304 WILLIAMS ST ROCKWALL, TX 75087

ODEN STORMIE E AND TAYLOR C 304 WEST KAUFMAN STREET ROCKWALL, TX 75087

> KING BOBBY R ETUX 305 WILDWOOD LN ROCKWALL, TX 75087

RESIDENT 306 WILLIAMS ST ROCKWALL, TX 75087

RESIDENT 306 N FANNIN ST ROCKWALL, TX 75087

RESIDENT 308 FANNIN ROCKWALL, TX 75087

GATES CHARLES H & BRENDA F 310 ELM DR ROCKWALL, TX 75087

> HARKLAU CAROLINE **312 DARTBROOK** ROCKWALL, TX 75087

> WFAST BRIAN LAND **CYNTHIA C BROWN** 318 ARCADIA WAY ROCKWALL, TX 75087

SNEAK PEAK HOMES LLC 3483 TIMBERVIEW RD DALLAS, TX 75229

KMA LLC 401 COUNTRY RIDGE RD ROCKWALL, TX 75087

MORENO ANTONIO AND SUZANNE T 402 WILDWOOD LANE ROCKWALL, TX 75087

> RESIDENT 405 N ALAMO ROCKWALL, TX 75087

NICHOLSON JACQUELYN SUE AND PAUL EDWARD **405 N FANNIN STREET** ROCKWALL, TX 75087

BELL MARY NELL 306 ELM DR ROCKWALL, TX 75087

RESIDENT 307 N FANNIN ST ROCKWALL, TX 75087

SCHWEIKERT FERN ELLEN 308 ELM DR ROCKWALL, TX 75087

RESIDENT 312 ELM DR ROCKWALL, TX 75087

SOUTHERN ROOTS LLC **312 DARTBROOK** ROCKWALL, TX 75087

WEBER MARY JANE 318 COOPER CT ROCKWALL, TX 75087

400 CHIPPENDALE DRIVE HEATH, TX 75032

RESIDENT 401 N ALAMO ROCKWALL, TX 75087

RESIDENT 404 N GOLIAD ROCKWALL, TX 75087

STANLEY PAUL & SHERI 306 HIGHLAND DR ROCKWALL, TX 75087

WATCHMEN REAL ESTATE LLC 3077 N GOLIAD ROCKWALL, TX 75087

NJK ENTERPRISES LLC **31 ORLEANS CIRCUIT** CECIL HILLS SYDNEY, NSW 2171 AUSTRALIA,

UNION BANK & TRUST CO SUCCESSOR TRUSTEE EMILY SUE WHITEHEAD **REV TRUST** 312 CENTRAL AVE SE, STE 508 **MINNEAPOLIS, MN 55414**

METOYER GREGORY K AND FRANCES M **317 COOPER STREET** ROCKWALL, TX 75087

HEALDAN GROUP INC. 3460 MARRON RD SUITE 103-144 OCEANSIDE, CA 92056

> TURNER KYLE RADEY 4002 BROWNSTONE CT DALLAS, TX 75204

RESIDENT 401 N FANNIN ST ROCKWALL, TX 75087

MONTGOMERY CAMERON K AND AMY E 404 WILDWOOD LANE ROCKWALL, TX 75087

> RESIDENT 405 N GOLIAD ROCKWALL, TX 75087

RB40 INVESTMENTS LLC

JONES GERWYN AND JANE 406 N ALAMO ROAD ROCKWALL, TX 75087

DAVENPORT RENTAL PROPERTIES LLC **407 CASTLE PINES DRIVE** HEATH, TX 75032

> ADAT ESTATE LLC 482 ARCADIA WAY ROCKWALL, TX 75087

> ADAT ESTATE LLC 482 ARCADIA WAY ROCKWALL, TX 75087

> RESIDENT 501 KERNODLE ROCKWALL, TX 75087

> RESIDENT 501 N GOLIAD ROCKWALL, TX 75087

SMITH MARY SUE 502 W RUSK ST ROCKWALL, TX 75087

RESIDENT 503 N ALAMO ROCKWALL, TX 75087

BYRUM RICKY CONN AND JO ANN 504 N ALAMO RD ROCKWALL, TX 75087

RESIDENT 505 WILDWOOD TERRACE ROCKWALL, TX 75087

RESIDENT 406 N GOLIAD ROCKWALL, TX 75087

HOWELL RONALD & MICHELE 434 JORDAN FARM CIRCLE ROCKWALL, TX 75087

> ADAT ESTATE LLC **482 ARCADIA WAY** ROCKWALL, TX 75087

TREVINO BERTHA & LOUIS 4917 SAINT JAMES CT MESQUITE, TX 75150

MILDER SCOTT & LESLIE 501 CAMP CREEK RD ROCKWALL, TX 75087

RESIDENT 502 N ALAMO ROCKWALL, TX 75087

WOODARD CARL E ET UX **502 WILDWOOD TER** ROCKWALL, TX 75087

SEREGOW JAMES AND KATHLEEN **503 N FANNIN ST**

> RESIDENT 504 N GOLIAD ROCKWALL, TX 75087

TUCKER PAMELA 505 N ALAMO RD ROCKWALL, TX 75087 **DAVENPORT RENTAL PROPERTIES - SERIES 200** DARRIN DRIVE 407 CASTLE PINES DRIVE HEATH, TX 75032

> MOFFATT DANA MICHELLE 4756 SECRET COVE LANE HEATH, TX 75032

> > ADAT ESTATE LLC 482 ARCADIA WAY ROCKWALL, TX 75087

BAF 3 LLC 5001 PLAZA ON THE LAKE SUITE 200 AUSTIN, TX 78746

> RESIDENT 501 N ALAMO ROCKWALL, TX 75087

> RESIDENT 502 N GOLIAD ROCKWALL, TX 75087

STRINGFELLOW HOLDINGS, LLC **5023 PARKVIEW PLACE** ADDISON, TX 75001

> RESIDENT 503 N GOLIAD ST ROCKWALL, TX 75087

NASH M CALVIN ETUX 504 WILDWOOD TER ROCKWALL, TX 75087

RESIDENT 505 N GOLIAD ROCKWALL, TX 75087

ROCKWALL, TX 75087

SOUTHERN ROOTS LLC 505 N GOLIAD STREET ROCKWALL, TX 75087

HICKERSON JON D 506 WILDWOOD TER HICKERSON JON D, TX 75087

> RESIDENT 508 N ALAMO ROCKWALL, TX 75087

JENNIFER'S HOMES INC 519 E INTERSTATE 30 #442 ROCKWALL, TX 75087

FRENCH MELISSA AND JACOB AARON 5582 YARBOROUGH DR FORNEY, TX 75126

> GEN 39:2-6 LLC 599 BORDEAUX DRIVE ROCKWALL, TX 75087

HALL DOUGLAS A & MARCI 601 N FANNIN ST ROCKWALL, TX 75087

CANUP DAVID & PATRICIA 602 W RUSK ST ROCKWALL, TX 75087

RESIDENT 603 N GOLIAD ROCKWALL, TX 75087

RESIDENT 604 N GOLIAD ROCKWALL, TX 75087 LAYTON ERIC A AND APRIL L 506 N ALAMO ROCKWALL, TX 75087

FLEMING HALLIE B 507 N GOLIAD ROCKWALL, TX 75087

HAM JOSHUA L 512 HIGHVIEW LANE ROCKWALL, TX 75087

FANG PROPERTIES LLC 536 LOMA VISTA HEATH, TX 75032

WYLIE KIMBERLY 5904 COUNTY ROAD 2592 ROYSE CITY, TX 75189

RESIDENT 601 KERNODLE ST ROCKWALL, TX 75087

CARDENAS CECILIO & CARMEN 602 N ALAMO ROAD ROCKWALL, TX 75087

HANSARD STANLEY E ETUX DALE 602 WILDWOOD LN ROCKWALL, TX 75087

> RESIDENT 604 GOLIAD ROCKWALL, TX 75087

KENDALL JESSICA 604 WILDWOOD LANE ROCKWALL, TX 75087 RESIDENT 506 N GOLIAD RESIDENT, TX 75087

RESIDENT 507 N GOLIAD ROCKWALL, TX 75087

RNDI COMPANIES INC 519 E INTERSATE 30 # 157 ROCKWALL, TX 75087

> SIDDALL RYAN AND TAYLOR GILSTRAP 5469 JEFFERSON DR SACHSE, TX 75048

STAR 2022 SFR3 BORROWER LP 591 WEST PUTNAM AVE GREENWICH, CT 6830

> RESIDENT 601 N ALAMO ROCKWALL, TX 75087

> RESIDENT 602 N GOLIAD ROCKWALL, TX 75087

> HAMILTON JOANN 603 N ALAMO RD ROCKWALL, TX 75087

DOMINGUEZ, JOSE AND JOHANNA 604 N ALAMO RD ROCKWALL, TX 75087

> RESIDENT 605 N ALAMO ROCKWALL, TX 75087

KUCKWALL, 1X 75067

RESIDENT

5087

POINTER PRICE 605 NAKOMA DR ROCKWALL, TX 75087

BELL ZACHARY A AND ELIZABEH H 608 WILDWOOD LN ROCKWALL, TX 75087

CASTRO MICHAEL AND RENE 700 WINDSONG LN ROCKWALL, TX 75087

> TIBBETTS ELAINE 703 KERNODLE ST ROCKWALL, TX 75087

J-PEG PROPERTIES LLC 704 N GOLIAD ROCKWALL, TX 75087

RESIDENT 705 N GOLIAD ST ROCKWALL, TX 75087

RESIDENT 708 N ALAMO ROCKWALL, TX 75087

BROWN JONATHAN R & CHRISTY A <Null> 7814 KILLARNEY LANE <Null> ROWLETT, TX 75089

> RESIDENT 802 N GOLIAD ROCKWALL, TX 75087

> KUCERA TIMOTHY M 803 N ALAMO RD ROCKWALL, TX 75087

MURRAY JAMES & VIRGINIA 606 WILDWOOD LN ROCKWALL, TX 75087

SIENTY RYAN FAIN 6182 COUNTY RD 4400 COMMERCE, TX 75428

CTC TEXAN PROPERTIES LLC 7005 CHASE OAKS BLVD SUITE 180 PLANO, TX 75025

> RESIDENT 703 N ALAMO RD ROCKWALL, TX 75087

ZIMMERMAN CAROLYN 705 KERNODLE ST ROCKWALL, TX 75087

RESIDENT 706 N ALAMO ROCKWALL, TX 75087

RESIDENT 710 N ALAMO ROCKWALL, TX 75087

CHRISTENSEN VALERIE 801 N GOLIAD ROCKWALL, TX 75087

MASON MARK S & TAMARA M 802 POTOMAC DRIVE ROCKWALL, TX 75087

> RESIDENT 803 N GOLIAD ST ROCKWALL, TX 75087

MULLINS CHRISTOPHER CHARLES AND ARYN ELISE <Null> 607 KERNODLE ST <Null> ROCKWALL, TX 75087

ROY LAWRENCE HANCE JR TRUST ROY LAWRENCE HANCE JR- TRUSTEE 6946 SPERRY STREET DALLAS, TX 75214

> SMITH G DAVID 702 N GOLIAD ST ROCKWALL, TX 75087

> IRBY DENNIS 703 N GOLIAD ST ROCKWALL, TX 75087

> RESIDENT 705 N ALAMO RD ROCKWALL, TX 75087

CALABRESE CORINNA RAE 707 N ALAMO RD ROCKWALL, TX 75087

CRISWELL BARBARA 7110 HUNT LANE ROCKWALL, TX 75087

GUEVARA CARLOS & MONICA A 802 N ALAMO RD ROCKWALL, TX 75087

JOHNSON BRADLEY K AND GINGER M 803 KERNODLE ST ROCKWALL, TX 75087

> CONSELMAN EQUITIES LLC 804 N GOLIAD STREET ROCKWALL, TX 75087

MBK3 PROPERTY HOLDING CO LLC 804 TRUMPETER WAY ROCKWALL, TX 75032

> ORTIZ ENRIQUE AROZLA 805 N FANNIN ST ROCKWALL, TX 75087

> MEJIA JULIO & MARIA R 807 N FANNIN ST ROCKWALL, TX 75087

RESIDENT 808 N GOLIAD ROCKWALL, TX 75087

SWIERCINSKY LEXUS M 810 N ALAMO RD ROCKWALL, TX 75087

RESIDENT 812 N ALAMO ROCKWALL, TX 75087

CAIN JAMES O 815 N ALAMO RD ROCKWALL, TX 75087

MCCULLEY DARREN WAYNE AND MICHELE 837 POTOMAC DRIVE ROCKWALL, TX 75087

> MAYTAK LINA & MARK HILSTAD 853 POTOMAC DRIVE ROCKWALL, TX 75087

INGLES CRISTINA LA SAIGNE 901 N ALAMO ROCKWALL, TX 75087 BUSHNELL MICHAEL S & TIFFANIE C 805 KERNODLE ST ROCKWALL, TX 75087

> RESIDENT 806 N GOLIAD ROCKWALL, TX 75087

RESIDENT 807 N GOLIAD ROCKWALL, TX 75087

GARY DENNIS AND DIANNE 809 COUNTY CLUB DRIVE HEATH, TX 75032

RESIDENT 810 N GOLIAD ROCKWALL, TX 75087

RESIDENT 812 N GOLIAD ROCKWALL, TX 75087

STEPHEN PRAMELA AND STEPHEN JOHN 818 POTOMAC DR ROCKWALL, TX 75087

> WAY FAMILY TRUST 8441 S FM ROAD 549 ROCKWALL, TX 75032

PALMER WINDY E AND DONALD L 868 POTOMAC DRIVE ROCKWALL, TX 75087

> CROWDER GERALDINE 901 N FANNIN ST ROCKWALL, TX 75087

NAVARRO FRANCISCO OCHOA AND MELISSA ANN REDD 805 N ALAMO RD ROCKWALL, TX 75087

> RESIDENT 807 N ALAMO RD ROCKWALL, TX 75087

RESIDENT 808 N ALAMO ROCKWALL, TX 75087

MARTINEZ RAQUEL P 809 N GOLIAD ST ROCKWALL, TX 75087

AOUN PIERRE E 811 N GOLIAD ST ROCKWALL, TX 75087

CAIN JAMES O 815 N ALAMO RD ROCKWALL, TX 75087

AIBKHANOV ASHOT AND JOLI RASHID 834 POTOMAC DR ROCKWALL, TX 75087

KUNJACHEN BLESSY AND SHIBU 852 POTOMAC DRIVE ROCKWALL, TX 75087

WARDELL JAKE P AND MEREDITH K 880 SHORES BLVD ROCKWALL, TX 75087

> RESIDENT 902 N GOLIAD <Null> ROCKWALL, TX 75087

EAGLE SEIKI SALES LTD C/O ELIZABETH BURKS 902 PALO PINTO ST WEATHERFORD, TX 76086

RESIDENT 904 N GOLIAD ST ROCKWALL, TX 75087

RESIDENT 905 N WEST ST ROCKWALL, TX 75087

BRIONES RONALD AND THERESA 906 N WEST ROCKWALL, TX 75087

> PIERCE CAROLYN GREEN 908 N ALAMO RD ROCKWALL, TX 75087

MOLINA JOE C II 909 N ALAMO ROCKWALL, TX 75087

ZAVALA VICTOR V 910 N ALAMO RD ROCKWALL, TX 75087

LEWIS BEN 911 N ALAMO ROCKWALL, TX 75087

RESIDENT 912 N GOLIAD ROCKWALL, TX 75087

RESIDENT 915 N GOLIAD ROCKWALL, TX 75087

MOMSEN KIMBERLY 903 N ALAMO ROAD ROCKWALL, TX 75087

RESIDENT 905 N ALAMO ST ROCKWALL, TX 75087

WILLIAMS RICKY AND ELIZABETH 906 N ALAMO RD ROCKWALL, TX 75087

> RESIDENT 907 N GOLIAD ST ROCKWALL, TX 75087

HEAVENLY HANDS BIRTHING CENTER PLLC 908 N GOLIAD ST ROCKWALL, TX 75087

> RESIDENT 909 N GOLIAD ROCKWALL, TX 75087

> PERRY RUBY DELL 910 N WEST ST ROCKWALL, TX 75087

> RECSA LLC 911 NORTH GOLIAD ROCKWALL, TX 75087

> RESIDENT 913 N ALAMO RD ROCKWALL, TX 75087

RESIDENT 917 N ALAMO ROCKWALL, TX 75087 HEMPHILL REBECCA AND TODD **903 NORTH FANNIN STREET** ROCKWALL, TX 75087

> RESIDENT 905 N GOLIAD ROCKWALL, TX 75087

RESIDENT 906 N GOLIAD ROCKWALL, TX 75087

JC GAERLAN LLC 907 NORTH ALAMO ROAD ROCKWALL, TX 75087

MARTINKUS NICOLE 908 N WEST ST ROCKWALL, TX 75087

MCFADIN SARA TERESA 909 N WEST STREET ROCKWALL, TX 75087

WHITE TIMOTHY E 9104 PRIVATE ROAD 2325 TERRELL, TX 75160

JONES PAMELA J 912 N ALAMO RD ROCKWALL, TX 75087

BAXTER JAKE STEPHEN AND CATHERINE ELIZABETH 915 N ALAMO RD ROCKWALL, TX 75087

> RESIDENT 917 N GOLIAD ROCKWALL, TX 75087

RESIDENT 918 N ALAMO ROCKWALL, TX 75087

BELANGER CORKY 921 N ALAMO RD ROCKWALL, TX 75087

CHAVEZ ENRIQUE 923 N GOLIAD ST ROCKWALL, TX 75087

RESIDENT 925 N GOLIAD ROCKWALL, TX 75087

RICE JOSHUA M 947 CHAD WAY ROCKWALL, TX 75087

BRUMIT COURTNEY M AND DARREN D 952 CHAD WAY ROCKWALL, TX 75087

> LEFTEROV MARTIN AND JESSICA LADD 960 CHAD WAY ROCKWALL, TX 75087

WILCOX GORDON RICHARD AND GINGER R 974 CHAD WAY ROCKWALL, TX 75087

> CLARK RYAN W & AMY B 982 CHAD WAY ROCKWALL, TX 75087

RESIDENT 993 HOLLI LN ROCKWALL, TX 75087 RESIDENT 919 N ALAMO ROCKWALL, TX 75087

BARRY BARBARA 922 N ALAMO RD ROCKWALL, TX 75087

RESIDENT 924 N ALAMO ROCKWALL, TX 75087

PRECISION GLOBAL CORPORATION 9330 LBJ FREEWAY SUITE 900 DALLAS, TX 75243

> RESIDENT 948 CHAD WAY ROCKWALL, TX 75087

RESIDENT 955 CHAD WAY ROCKWALL, TX 75087

TO TUAN QUOC 964 CHAD WAY ROCKWALL, TX 75087

CRAWFORD MICHAEL & MARY 975 N ALAMO RD ROCKWALL, TX 75087

GIBSON MONTE ROY & BELINDA K 986 CHAD WAY ROCKWALL, TX 75087

> GAFFNEY BRIAN & HOPE 994 CHAD WAY ROCKWALL, TX 75087

RESIDENT 919 N GOLIAD ROCKWALL, TX 75087

HUDSON SHELI O 923 N ALAMO ROCKWALL, TX 75087

CRAWFORD JUANITA LIFE ESTATE AND MICHAEL CRAWFORD 925 N ALAMO ROCKWALL, TX 75087

> TAILLAC JEAN ANTHONY 944 CHAD WAY ROCKWALL, TX 75087

CORENO FRANCISCO R 951 CHAD WAY ROCKWALL, TX 75087

ALLEN MARK C AND DONNA K BOYD 956 CHAD WAY ROCKWALL, TX 75087

JENSEN MIKEL K & MICHELLE 968 CHAD WAY ROCKWALL, TX 75087

> LOWRY BRENDA 978 CHAD WAY ROCKWALL, TX 75087

SCHMIDT STEVEN R AND CORINNA A 990 CHAD WAY ROCKWALL, TX 75087

> RESIDENT 995 HOLLI LN ROCKWALL, TX 75087

RAWLINS DAN AND MERRIANNE 997 HOLLI LN ROCKWALL, TX 75087

> NELSON MICHAEL D 999 HOLLI LN ROCKWALL, TX 75087

> ODOM JAY & ALISON P.O. BOX 578 ROCKWALL, TX 75087

BUTCHER MELVIN R PO BOX 147 QUINLAN, TX 75474

CONSELMAN EQUITIES LLC PO BOX 2284 ROCKWALL, TX 75087

PRINGLE PHYLLIS M PO BOX 584 ROCKWALL, TX 75087 GAFFNEY RICHARD BENNETT AND MARY ANNE 998 CHAD WAY ROCKWALL, TX 75087

CAIN REVOCABLE FAMILY TRUST AND CREDIT SHELTER TRUST AND SURVIVORS TRUST DEWAYNE CAIN TRUSTEE 305 STONEBRIDGE DR ROCKWALL, TX 75087

THE PRESERVE HOMEOWNERS ASSOCIATION INC P.O. BOX 702348 DALLAS, TX 75370

> CFPC INVESTMENTS LLC PO BOX 1731 MARBLE FALLS, TX 78654

PO BOX 349 GREENVILLE, TX 75403

WOMEN IN NEED INC

LAND HEADQUARTERS COMPANY INC C/O FAIR ROAD PROPERTIES INC PO BOX 69 KEY BISCAYNE, FL 33149 MESSENGER BARNARD A & BONNIE 998 HOLLI LN ROCKWALL, TX 75087

> BOWEN JAMES A P.O. BOX 385 CADDO MILLS, TX 75135

K'S ADVERTISING DALLAS INC THE PO BOX 1238 ROCKWALL, TX 75087

> CONSELMAN EQUITIES LLC PO BOX 2284 ROCKWALL, TX 75087

MILE HIGH BORROW 1 LLC PO BOX 4090 SCOTTSDALE, AZ 85261

RUTH DOWER LIVING TRUST DATED JUNE 3, 2014 RUTH DOWER TRUSTEE PO BOX 871239 MESQUITE, TX 75187

PUBLIC NOTICE

CITY OF ROCKWALL PLANNING AND ZONING DEPARTMENT PHONE: (972) 771-7745 EMAIL: PLANNING@ROCKWALL.COM

Property Owner and/or Resident of the City of Rockwall:

You are hereby notified that the City of Rockwall Planning and Zoning Commission and City Council will consider the following application:

Z2023-045: Amendment to PD-50

Hold a public hearing to discuss and consider a request by Cari Foote of CFPC Investments, LLC for the approval of a <u>Zoning Change</u> amending Planned Development District 50 (PD-50) [Ordinance No. 17-19] for the purpose of allowing the General Personal Services land use by Specific Use Permit (SUP) for all properties within the district, being a 21.266-acre tract of land situated within the S. S. McCurry Survey, Abstract No. 146 and B. F. Boydston Survey, Abstract No. 14, City of Rockwall, Rockwall County, Texas, zoned Planned Development District 50 (PD-50) for Residential-Office (RO) District land uses, situated within the North Goliad Corridor Overlay (NGC OV) District, generally located along N. Goliad Street [SH-205] north of Olive Street and south of Live Oak Street, and take any action necessary.

For the purpose of considering the effects of such a request, the Planning and Zoning Commission will hold a public hearing on <u>*Tuesday, October 10, 2023 at 6:00 PM,*</u> and the City Council will hold a public hearing on <u>*Monday, October 16, 2023 at 6:00 PM.*</u> These hearings will be held in the City Council Chambers at City Hall, 385 S. Goliad Street.

As an interested property owner, you are invited to attend these meetings. If you prefer to express your thoughts in writing please return the form to:

Henry Lee Rockwall Planning and Zoning Dept. 385 S. Goliad Street Rockwall, TX 75087

You may also email your comments to the Planning Department at planning@rockwall.com. If you choose to email the Planning Department please include your name and address for identification purposes.

Your comments must be received by Monday, October 16, 2023 at 4:00 PM to ensure they are included in the information provided to the City Council.

Sincerely,

Ryan Miller, AICP

Director of Planning & Zoning





- - PLEASE RETURN THE BELOW FORM

Case No. Z2023-045: Amendment to PD-50

Please place a check mark on the appropriate line below:

I am in favor of the request for the reasons listed below.

I am opposed to the request for the reasons listed below.

Name:		
Address:		

Tex. Loc. Gov. Code, Sec. 211.006 (d) If a proposed change to a regulation or boundary is protested in accordance with this subsection, the proposed change must receive, in order to take effect, the affirmative vote of at least three-fourths of all members of the governing body. The protest must be written and signed by the owners of at least 20 percent of either: (1) the area of the lots or land covered by the proposed change; or (2) the area of the lots or land immediately adjoining the area covered by the proposed change and extending 200 feet from that area.

PLEASE SEE LOCATION MAP OF SUBJECT PROPERTY ON THE BACK OF THIS NOTICE

PUBLIC NOTICE

CITY OF ROCKWALL PLANNING AND ZONING DEPARTMENT PHONE: (972) 771-7745 EMAIL: PLANNING@ROCKWALL.COM

Property Owner and/or Resident of the City of Rockwall:

You are hereby notified that the City of Rockwall Planning and Zoning Commission and City Council will consider the following application:

Z2023-045: Amendment to PD-50

Hold a public hearing to discuss and consider a request by Cari Foote of CFPC Investments, LLC for the approval of a <u>Zoning Change</u> amending Planned Development District 50 (PD-50) [Ordinance No. 17-19] for the purpose of allowing the General Personal Services land use by Specific Use Permit (SUP) for all properties within the district, being a 21.266-acre tract of land situated within the S. S. McCurry Survey, Abstract No. 146 and B. F. Boydston Survey, Abstract No. 14, City of Rockwall, Rockwall County, Texas, zoned Planned Development District 50 (PD-50) for Residential-Office (RO) District land uses, situated within the North Goliad Corridor Overlay (NGC OV) District, generally located along N. Goliad Street [SH-205] north of Olive Street and south of Live Oak Street, and take any action necessary.

For the purpose of considering the effects of such a request, the Planning and Zoning Commission will hold a public hearing on <u>Tuesday</u>. October 10, 2023 at 6:00 <u>PM</u>, and the City Council will hold a public hearing on <u>Monday</u>, <u>October 16, 2023 at 6:00 PM</u>. These hearings will be held in the City Council Chambers at City Hall, 385 S. Goliad Street.

As an interested property owner, you are invited to attend these meetings. If you prefer to express your thoughts in writing please return the form to:

Henry Lee Rockwall Planning and Zoning Dept. 385 S. Goliad Street Rockwall, TX 75087

You may also email your comments to the Planning Department at planning@rockwall.com. If you choose to email the Planning Department please include your name and address for identification purposes.

Your comments must be received by Monday, October 16, 2023 at 4:00 PM to ensure they are included in the information provided to the City Council.

Sincerely,

Ryan Miller, AICP Director of Planning & Zoning



MORE INFORMATION ON THIS CASE CAN BE FOUND AT: https://sites.google.com/site/rockwallplanning/development/development-cases

PLEASE RETURN THE BELOW FORM

Case No. Z2023-045: Amendment to PD-50

Please place a check mark on the appropriate line below:

arn in favor of the request for the reasons listed below.

I am opposed to the request for the reasons listed below.

943		
Name:	Ben Kintts - Recsa, LLC	
Address:		

Tex. Loc. Gov. Code. Sec. 211.006 (d) If a proposed change to a regulation or boundary is protested in accordance with this subsection, the proposed change must receive, in order to take effect, the affirmative vote of at least three-fourths of all members of the governing body. The protest must be written and signed by the owners of at least 20 percent of either: (1) the area of the lots or land covered by the proposed change; or (2) the area of the lots or land immediately adjoining the area covered by the proposed change and extending 200 feet from that area.

PLEASE SEE LOCATION MAP OF SUBJECT PROPERTY ON THE BACK OF THIS NOTICE.

Zoning & Specific Use Permit Input Form

Case Number *

Please provide the Case Reference Number of the Zoning or Specific Use Permit (SUP) request that you are providing input on (Example: Z2019-001).

Z2023-045

Please place a check mark on the appropriate line below *

I am in favor of the request.

I am in opposition to the request.

Please provide any additional information concerning your support or opposition to the request.

This brings, possible diseases if an animal shelter/veterinarian is allowed, increases traffic where children live and play, adds strangers around community property and family, decreases safety for residence.

Respondent Information Please provide your information.

First Name *

Ben

Last Name *
Lewis
Address *
City *
ROCKWALL
State *
TX
Zin Code t
Zip Code *
75087
Please check all that apply: *
I live nearby the proposed Zoning or Specific Use Permit (SUP) request.
I work nearby the proposed Zoning or Specific Use Permit (SUP) request.
I own property nearby the proposed Zoning or Specific Use Permit (SUP) request.
I own a business nearby the proposed Zoning or Specific Use Permit (SUP) request.
Other:

How did you hear about this Zoning or Specific Use Permit (SUP) request? *
I received a property owner notification in the mail.
I read about the request on the City's website.
I saw a zoning sign on the property.
I read about the request in the Rockwall Herald Banner.
O My neighbors told me about the request.
O Other:

This content is neither created nor endorsed by Google.

Google Forms

Zoning & Specific Use Permit Input Form

Case Number *

Please provide the Case Reference Number of the Zoning or Specific Use Permit (SUP) request that you are providing input on (Example: Z2019-001).

Z2023-045

Please place a check mark on the appropriate line below *

I am in favor of the request.

I am in opposition to the request.

Please provide any additional information concerning your support or opposition to the request.

Helps our community grow

Respondent Information Please provide your information.

First Name *

Caprice

Last Name *
Michelle
Address *
City *
Rickwall
State *
TX
Zin Oodo t
Zip Code * 75032
Please check all that apply: *
I live nearby the proposed Zoning or Specific Use Permit (SUP) request.
I work nearby the proposed Zoning or Specific Use Permit (SUP) request.
I own property nearby the proposed Zoning or Specific Use Permit (SUP) request.
I own a business nearby the proposed Zoning or Specific Use Permit (SUP) request.
Other:

How did you hear about this Zoning or Specific Use Permit (SUP) request? *
I received a property owner notification in the mail.
I read about the request on the City's website.
I saw a zoning sign on the property.
I read about the request in the Rockwall Herald Banner.
O My neighbors told me about the request.
O Other:

This content is neither created nor endorsed by Google.

Google Forms

PLEASE RETURN THE BELOW FORM
Case No. Z2023-045: Amendment to PD-50
Please place a check mark on the appropriate line below:
I am in favor of the request for the reasons listed below.
am opposed to the request for the reasons listed below.
Construction would destroy the cosyster of the area
As well As Ruln the hove town fieling + Superban 11
Beauty of the Existing properture - Will only incrust the
incredible Theore Congester in the area
Name: JANE & Charles Sebert
Address: Chall W Aert A

Tex. Loc. Gov. Code. Sec. 211.006 (d) If a proposed change to a regulation or boundary is protested in accordance with this subsection, the proposed change must receive, in order to take effect, the affirmative vote of at least three-fourths of all members of the governing body. The protest must be written and signed by the owners of at least 20 percent of either: (1) the area of the lots or land covered by the proposed change; or (2) the area of the lots or land immediately adjoining the area covered by the proposed change and extending 200 feet from that area.

PLEASE SEE LOCATION MAP OF SUBJECT PROPERTY ON THE BACK OF THIS NOTICE

CITY OF ROCKWALL • PLANNING AND ZONING DEPARTMENT • 385 S. GOLIAD STREET • ROCKWALL, TEXAS 75087 • P: (972) 771-7745 • E: PLANNING@ROCKWALL.COM

Zoning & Specific Use Permit Input Form

Case Number *

Please provide the Case Reference Number of the Zoning or Specific Use Permit (SUP) request that you are providing input on (Example: Z2019-001).

Z2023-045

Please place a check mark on the appropriate line below *

I am in favor of the request.

I am in opposition to the request.

Please provide any additional information concerning your support or opposition to the request.

What is the specific use permit for and why should the be approved for the residential area? Not enough information is provided regarding this rezoning proposal. Numerous times since moving here in 2002 the rules have changed mid game to the betterment of businesses and not home owners in my area.

Respondent Information Please provide your information.

First Name *

Toby

Last Name *
Hill
Address *
City *
Rockwall
State *
TX
Zip Code *
75087
Please check all that apply: *
Llive pearby the proposed Zening or Specific Lles Permit (SLID) request
I live nearby the proposed Zoning or Specific Use Permit (SUP) request.
I work nearby the proposed Zoning or Specific Use Permit (SUP) request.
I own property nearby the proposed Zoning or Specific Use Permit (SUP) request.
I own a business nearby the proposed Zoning or Specific Use Permit (SUP) request.
Other:
Other:

This content is neither created nor endorsed by Google.

Google Forms

Cari Foote MA, LPC-S, LMFT-S, EMDR Certified 925 N. Goliad Street Rockwall, TX 75087 Cfoote@professionalcounseling.us

September 13, 2023

925 N. Goliad Street Rockwall, TX 75087

Ryan Miller Director of Planning, City of Rockwall Rmiller@rockwall.com 385 South Goliad Rockwall, TX 75087

Mr. Miller,

Please consider amending P-50 to include General Personal Service use by Special Use Permit.

I'm making this request in order to fully utilize each room at my building located at 925 N. Goliad Street. Amending PD-50 will allow more business opportunities that will complement my existing tenants.

Thank you for your consideration.

Cari Foote

1-12-5 Signature Date:

ORDINANCE NO. 23-XX

AN ORDINANCE OF THE CITY COUNCIL OF THE CITY OF ROCKWALL, TEXAS AMENDING PLANNED DEVELOPMENT DISTRICT 50 (PD-50) [ORDINANCE NO. 17-19] AND THE UNIFIED DEVELOPMENT CODE [ORDINANCE NO. 20-02] OF THE CITY OF ROCKWALL, AS HERETOFORE AMENDED, FOR PURPOSE THE OF AMENDING PLANNED DEVELOPMENT DISTRICT 50 (PD-50) TO ALLOW AN GENERAL PERSONAL SERVICE LAND USE TO BE PERMITTED BY A SPECIFIC USE PERMIT (SUP) WITHIN THE SUBJECT PROPERTY, BEING A 21.266-ACRE TRACT OF LAND SITUATED WITHIN THE S. S. MCCURRY SURVEY. ABSTRACT NO. 146 AND B. F. BOYDSTON SURVEY, ABSTRACT NO. 14, CITY OF ROCKWALL, ROCKWALL COUNTY, TEXAS AND MORE FULLY DESCRIBED HEREIN BY EXHIBIT 'A' OF THIS ORDINANCE; PROVIDING FOR SPECIAL CONDITIONS: PROVIDING FOR A PENALTY OF A FINE NOT TO EXCEED THE SUM OF TWO THOUSAND DOLLARS (\$2,000.00) FOR EACH OFFENSE; PROVIDING FOR A SEVERABILITY CLAUSE; PROVIDING FOR A REPEALER CLAUSE; PROVIDING FOR AN EFFECTIVE DATE.

WHEREAS, the City has received a request by Cari Foote requesting the approval of an amendment to Planned Development District 50 (PD-50) [*Ordinance No. 17-19*] and the Unified Development Code [*Ordinance No. 20-02*] of the City of Rockwall for the purpose of amending the permitted land uses to allow for the addition of an *General Personal Service* land use to be permitted by a Specific Use Permit (SUP) within a 21.266-acre tract of land situated within the S. S. McCurry Survey, Abstract No. 146 and B. F. Boydston Survey, Abstract No. 14, City of Rockwall, Rockwall County, Texas, identified as Planned Development District 50 (PD-50), and more fully described in *Exhibit 'A'* and depicted in *Exhibit 'B'* of this ordinance, which hereinafter shall be referred to as the *Subject Property* and incorporated by reference herein; and

WHEREAS, the Planning and Zoning Commission of the City of Rockwall and the governing body of the City of Rockwall in compliance with the laws of the State of Texas and the ordinances of the City of Rockwall have given the requisite notices by publication and otherwise, and have held public hearings and afforded a full and fair hearing to all property owners generally and to all persons interested in and situated in the affected area, and in the vicinity thereof, and the governing body in the exercise of its legislative discretion, has concluded that Planned Development District 50 (PD-50) [*Ordinance No. 17-19*] and the Unified Development Code [*Ordinance No. 20-02*] should be amended as follows:

NOW, THEREFORE, BE IT ORDAINED BY THE CITY COUNCIL OF THE CITY OF ROCKWALL, TEXAS:

SECTION 1. That the approval of this ordinance shall supersede all requirements stipulated in *Ordinance No. 17-19*;

SECTION 2. That the *Subject Property* shall be used only in the manner and for the purposes authorized by this ordinance and the Unified Development Code [*Ordinance No. 20-02*] of the City of Rockwall as heretofore amended, as amended herein by granting this zoning change, and as maybe amended in the future;

SECTION 3. That the *Subject Property* shall be developed and/or used only in the manner and for the purposes described in *Exhibit* 'C' of this ordinance, and unless specifically modified within this ordinance the *Subject Property* shall adhere to all development standards stipulated by the Residential Office (RO) District as specified in Subsection 04.02, *Residential-Office (RO) District*, of Article 05, *District Development Standards*, of the Unified Development Code [*Ordinance No. 20-02*] as heretofore amended, as amended herein by the granting of this zoning change, and as may be amended in the future;

SECTION 4. That the official zoning map of the City of Rockwall, Texas be corrected to reflect the change in zoning described here in.

SECTION 5. That any person, firm, or corporation violating any of the provisions of this ordinance shall be deemed guilty of a misdemeanor and upon conviction shall be punished by a penalty of fine not to exceed the sum of two thousand dollars (\$2,000.00) for each offense and each and every day such offense shall continue shall be deemed to constitute a separate offense;

SECTION 6. That if any section, paragraph, or provision of this ordinance or the application of that section, paragraph, or provision to any person, firm, corporation or situation is for any reason judged invalid, the adjudication shall not affect any other section, paragraph, or provision of this ordinance or the application of any other section, paragraph or provision to any other person, firm, corporation or situation, nor shall adjudication affect any other section, paragraph, or provision of the Unified Development Code [*Ordinance No. 04-38*], and the City Council declares that it would have adopted the valid portions and applications of the ordinance without the invalid parts and to this end the provisions for this ordinance are declared to be severable;

SECTION 7. The standards in this ordinance shall control in the event of a conflict between this ordinance and any provision of the Unified Development Code [*Ordinance No. 04-38*] of any provision of the *City Code*, ordinance, resolution, rule, regulation, or procedure that provides a specific standard that is different from and inconsistent with this ordinance. References to zoning district regulations or other standards in the Unified Development Code [*Ordinance No. 04-38*] (*including references to the Unified Development Code*), and references to overlay districts, in this ordinance or any of the *Exhibits* hereto are those in effect on the date this ordinance was passed and approved by the City Council of the City of Rockwall, Texas;

PASSED AND APPROVED BY THE CITY COUNCIL OF THE CITY OF ROCKWALL, TEXAS, THIS THE 6th DAY OF NOVEMBER, 2023.

		Trace Johannesen, <i>Mayor</i>
ATTEST:		
Z2023-045: Amendment to PD-50 Ordinance No. 23- <mark>XX</mark> : PD-50	Page 2	City of Rockwall, Texas

Kristy Teague, City Secretary

APPROVED AS TO FORM:

Frank J. Garza, City Attorney

1st Reading: October 16, 2023

2nd Reading: November 6, 2023

4

EXHIBIT 'A':

Legal Description

BEGINNING at a point in the northwest corner of Block 32 of the Garner Addition (925 N. Goliad Street);

THENCE easterly 211.13' along the south right of way of Live Oak Street for a corner;

THENCE southerly 598.12' along the west right of way of Goliad Street (SH-205);

THENCE east 54.44' across Goliad Street, to the northwest corner of Block 160, Lot 1 of the Austin Addition (*912 N. Goliad Street*);

THENCE east 220' following the north property line of Block 160, Lot 1 of the Austin Addition (912 N. Goliad Street);

THENCE southerly 441.42' following the east property lines of lots fronting Goliad Street to a point on the north right of way of Heath Street;

THENCE west 39.54' along the north right of way of Heath Street;

THENCE southerly following along the east property lines of lots fronting Goliad Street 562.59' to a point being the northwest corner of B.F. Boydston Survey, Block 123, Lot F (*604 N Goliad Street*);

THENCE east 210.09' along the north property line of said Block 123, Lot F for a corner;

THENCE southerly 289.31' along the eastern property line of said Block 123, Lot F for a corner;

THENCE southerly 519.9' following along the east property lines of lots fronting Goliad Street to a point being the southeast corner of B.F. Boydston Survey, Block 123, Lot B (*406 N. Goliad Street*);

THENCE west 215.11' along the south property line of said Block 123, Lot B (406 N. Goliad Street) and crossing to a point on the west right of way of Goliad Street;

THENCE southerly 170.59' following along the west right of way of Goliad Street to a point being the southeast corner of Block 17, Lot 15 of the Amick Addition (*401-403 N. Goliad Street*);

THENCE west 210' along the south property line of said Block B, Lot 15 of the Amick Addition for a corner;

THENCE northerly 101.05' along the west property line of said Block 17, Lot 15 of the Amick Addition;

THENCE easterly 70.83' along the north property line of Block 17, Lot 15 of the Amick Addition;

THENCE north 170' along the west property lines of Block 18B, Lot 17 and Block 19C, Lot 21 of the Amick Addition;

THENCE west 72.99' along the south property line of Block 19B, Lot 19 of the Amick Addition (501¹/₂ N. Goliad Street);

EXHIBIT 'A':

Legal Description

THENCE northerly 51.75' along the west property line of Block 19B, Lot 19 of the Amick Addition (*501½ N. Goliad Street*);

THENCE easterly 97.01' along the north property line of Block 19B, Lot 19 of the Amick Addition (501½ N. Goliad Street);

THENCE northerly 754.05' following along the west property lines of lots fronting Goliad Street to a point in the south property line of Block 23A, Lot 34 of the Amick Addition (*803 N. Goliad Street*);

THENCE west 115.03' along the south property line of said Block 23A, Lot 34 of the Amick Addition;

THENCE northerly 139.55' along the east right of way of N. Alamo Street;

THENCE east 99.47' following along the north property line of Block 24C, Lot 37 of the Amick Addition (*805. N. Goliad Street*) to a point;

THENCE northerly 250.95' following along the west property lines of lots fronting N. Goliad Street and crossing to the north right of way of Heath Street for a corner;

THENCE west 70.51' along the north right of way of Heath Street for a corner;

THENCE northerly 205. 32' along the east right of way of N. Alamo Street;

THENCE easterly 103.92' along the south property line of Lot 1 of the Williams Addition;

THENCE northerly 334.45' following along the west property line of lots fronting Goliad Street to a point on the south property line of Block 29 of the Garner Addition (*915 N. Goliad Street*);

THENCE west 85.69' along the south property line of Block 29 of the Garner Addition (*915 N. Goliad Street*) to the east right of way of Alamo Street;

THENCE northerly 98.02' along the east right of way of Alamo Street for a point;

THENCE easterly 85.08' along the north property line of Block 29 of the Garner Addition (*915 N. Goliad Street*);

THENCE northerly 345.36' following along the west property line of lots fronting Goliad Street to a point in the south right-of-way of Block 32 of the Garner Addition (*925 N. Goliad Street*);

THENCE northerly 218.51' following along the east right of way of Alamo Street to the **POINT OF BEGINNING** containing approximately 21.266-acres of land.

EXHIBIT 'B': Location Map



Z2023-045: Amendment to PD-50 Ordinance No. 23-XX; PD-50

Page | 6

City of Rockwall, Texas

EXHIBIT 'C':

District Development Standards

Development Standards.

- 1) *Permitted Uses.* Unless specifically provided by this Planned Development District ordinance, only those land uses permitted within the Residential Office (RO) District, as stipulated by the *Permissible Use Charts* contained in Article IV, *Permissible Uses*, of the Unified Development Code [*Ordinance No. 20-02*], are allowed on the *Subject Property*; however, the following additions and conditions shall apply:
 - (a) Antique/Collectable Sales. The retail sales of antiques and collectables shall be permitted through the approval of a Specific Use Permit (SUP) by the City Council; however, such use shall be subject to the following conditions:
 - i. <u>Antique Sales</u> is defined as the sale of an object having value because of its age, especially a domestic item or piece of furniture or handicraft esteemed for its artistry, beauty, craftsmanship, or period of origin.
 - ii. <u>Collectable Sales</u> is defined as the sale of an object that can be collected, or is suitable or desirable for collecting by hobbyist, or any of a class of old things (*but not antiques*) that people collect as a hobby.
 - iii. The sale of new or used clothing and appliances shall be prohibited.
 - iv. The maximum floor area permitted for *Antique/Collectable Sales* be limited to 2,000 square feet.
 - v. That individual lease areas within the *Antique/Collectable Sales* use be prohibited.
 - (b) Banquet Facility (Event Venue). A banquet facility or event venue shall be permitted through the approval of a Specific Use Permit (SUP) by the City Council; however, such use shall be subject to the following conditions:
 - i. <u>Banquet Facility</u> or <u>Event Venue</u> is defined as a commercial facility that can be rented out for the purpose of hosting private events (*e.g. birthday parties, wedding receptions, meetings, etc.*). These events shall not be open to the general public.
 - (c) Animal Clinic for Small Animals. An animal clinic for small animals shall be permitted through the approval of a Specific Use Permit (SUP) by the City Council; however, such use shall be subject to the following conditions.
 - i. An <u>Animal Clinic for Small Animals</u> is defined as a place where animals or pets are given medical or surgical treatments and care.
 - ii. The accessory use as a kennel shall be limited to short-term boarding and shall be only incidental to the *Animal Clinic for Small Animals* use.
 - iii. No outdoor pens or kennels shall be permitted.

EXHIBIT 'C':

District Development Standards

- (d) General Personal Service. A general personal service shall be as defined in Article 13, Definitions, of the Unified Development Code (UDC) [Ordinance No. 20-02] and be permitted through the approval of a Specific Use Permit (SUP) on a case-by-case basis by the City Council.
- 2) Cross Access Easements. Joint or shared access shall be required on all adjoining lots if any property is used for office development or any other non-residential use permitted by this ordinance.
- 3) *Parking.* That all non-residential land uses shall adhere to the following parking requirements:
 - (a) All parking shall be located behind the front façade of the primary structure and parking within the front yard of any property shall be prohibited.
 - (b) The parking requirements for all uses shall be subject to the requirements stipulated by Article VI, Parking and Loading, of the Unified Development Code [Ordinance No. 04-38] with the exception of Professional Offices (excluding medical offices) and Banquet Facilities. Professional Offices shall be subject to one (1) parking space per 500 SF of floor area and Banquet Facilities shall be subject to one (1) parking space per 100 SF of floor area.
 - (c) All drive aisles and parking areas required for the conversion and/or redevelopment of existing structures within the Planned Development District shall be paved in concrete. An exception for asphalt may be approved by the City Engineer.
- 4) *Site Plan.* All properties within the Planned Development District shall be subject to site plan review prior to changing the use from single-family residential.
- 5) *Variances.* In the event that unique or extraordinary conditions exist on the property such that the applicant cannot comply with the strict interpretation of this ordinance a variance can be requested from the City Council.



PLANNING AND ZONING COMMISSION CASE MEMO

PLANNING AND ZONING DEPARTMENT 385 S. GOLIAD STREET • ROCKWALL, TX 75087 PHONE: (972) 771-7745 • EMAIL: PLANNING@ROCKWALL.COM

TO:	Planning and Zoning Commission
DATE:	October 10, 2023
APPLICANT:	Javier Silva; JMS Custom Homes, LLC.
CASE NUMBER:	Z2023-046; Specific Use Permit (SUP) for a Residential Infill for 715 Sherman Street

SUMMARY

Hold a public hearing to discuss and consider a request by Javier Silva of JMS Custom Homes, LLC on behalf of Ruben Fragoso of RSR Capital, LLC for the approval of a <u>Specific Use Permit (SUP)</u> for Residential Infill Adjacent to an Established Subdivision for the purpose of constructing a single-family home on a 0.22-acre parcel of land identified as Lot C, Block 112, B. F. Boydston Addition, City of Rockwall, Rockwall County, Texas, zoned Planned Development District 52 (PD-52) and Single-Family 7 (SF-7) District, situated within the Southside Residential Neighborhood Overlay (SRO) District, addressed as 715 Sherman Street, and take any action necessary.

BACKGROUND

According to the City's annexation ordinances and the 1934 Sanborn Maps, the subject property was platted as part of the B.F. Boydston Addition prior to 1959 and after 1934. Per the City's historic zoning maps, the subject property was originally zoned Commercial (C) District as of January 3, 1972. Between this date and December 7, 1993, the subject property was rezoned from a Commercial (C) District to a Single-Family 7 (SF-7) District. The subject property has been situated within the Southside Residential Neighborhood Overlay (SRO) District since its inception on June 3, 1996 by *Ordinance No. 96-12*. The subject property is currently vacant.

PURPOSE

The applicant -- Javier Silva -- is requesting the approval of a <u>Specific Use Permit (SUP)</u> for the purpose of constructing a single-family home on the subject property in accordance with Subsection 02.03(B)(11), Residential Infill in or Adjacent to an Established Subdivision, of Article 04, Permissible Uses, of the Unified Development Code (UDC).

ADJACENT LAND USES AND ACCESS

The subject property is addressed as 715 Sherman Street. The land uses adjacent to the subject property are as follows:

- <u>North</u>: Directly north of the subject property are seven (7) single-family residential lots (*i.e.* 614, 703, 705, 707, 709, 711 & 713 Sherman Street) that are zoned Single-Family 7 (SF-7) District. Beyond this is E. Boydstun Avenue, which is classified as a *Minor Collector* on the City's Master Thoroughfare Plan contained in the OURHometown Vision 2040 Comprehensive Plan.
- <u>South</u>: Directly south of the subject property is a 1.1209-acre parcel of land (*i.e. Lot G, Block 112, B.F. Boydston Addition*) that is vacant and owned by Rockwall Habitat for Humanity. Beyond that is S. Clark Street, which is identified as a R2 (*i.e. residential, two* [2] lane, undivided roadway) on the City's Master Thoroughfare Plan contained in the OURHometown Vision 2040 Comprehensive Plan.
- *East*: Directly east of the subject property is a 7.00-acre tract of land owned by the Dallas-Garland & Northeastern Railroad. Beyond that is S. Clark Street, which is identified as a R2 (*i.e. residential, two* [2] lane, undivided roadway) on the City's Master Thoroughfare Plan contained in the OURHometown Vision 2040 Comprehensive Plan.

<u>West</u>: Directly west of the subject property is a 1.1209-acre parcel of land (*i.e. Lot G, Block 112, B.F. Boydston Addition*) that is vacant and owned by Rockwall Habitat for Humanity. Beyond this is a vacant 0.11-acre parcel of land (*i.e. Lot 2, Block 1, Lamar Street Habitat No. 1 Addition*) also owned by Rockwall Habitat for Humanity. West of this is a 0.459-acre parcel of land (*i.e. Lot 2, Block G, Sanger Addition*) owned by the St. Paul African Methodist.

CHARACTERISTICS OF THE REQUEST AND CONFORMANCE TO THE CITY'S CODES

Article 13, *Definitions*, of the Unified Development Code (UDC) defines *Residential Infill in or Adjacent to an Established Subdivision* as "(t)he new development of a single-family home or duplex on an existing vacant or undeveloped parcel of land or the redevelopment of a developed parcel of land for a new single-family home or duplex within an established subdivision that is mostly or entirely built-out." An *established subdivision* is further defined in Subsection 02.03(B) (11) of Article 04, *Permissible Uses*, of the UDC as "...a subdivision that consists of five (5) or more lots, that is 90% developed, and that has been in existence for more than ten (10) years." In this case, the subject property is located within the B. F. Boydston Subdivision, which has been in existence more than ten (10) years, consists of 137 residential lots, and is more than 90% developed. The *Permissible Use Charts* contained in Article 04, *Permissible Uses*, of the UDC, requires a Specific Use Permit (SUP) for *Residential Infill in or Adjacent to an Established Subdivision* in all single-family zoning districts, the Two-Family (2F) District, the Downtown (DT) District, and the Residential-Office (RO) District. This property, being within an established subdivision, requires a Specific Use Permit (SUP).

In addition, Subsection 02.03(B)(11) of Article 04, *Permissible Uses*, of the UDC states that, "...the Planning and Zoning Commission and City Council shall consider the proposed size, location, and architecture of the home compared to the existing housing ... [and] (a)ll housing proposed under this section [*i.e. Residential Infill in or Adjacent to an Established Subdivision*] shall be constructed to be architecturally and visually similar or complimentary to the existing housing ..." The following is a summary of observations concerning the housing within close proximity of Sherman Street compared to the house proposed by the applicant:

Housing Design and Characteristics	Proposed	
Building Height	One (1) Story	One (1) Story
Building Orientation	All of the homes are oriented toward Sherman Street.	The front elevation of the home will face Sherman Street.
Year Built	1974-2020	N/A
Building SF on Property	980 SF – 2,942 SF	2,712 SF
Building Architecture	Single Family Homes	Comparable Architecture to the surrounding Single- Family Homes
Building Setbacks:		,
Front	20-Feet	20-Feet
Side	6- feet	6- Feet
Rear	10-Feet	30-Feet
Building Materials	Brick and Siding	Siding
Paint and Color	Red, Yellow, White, Brown	N/A
Roofs	Composite Shingles	Composite Shingle
Driveways/Garages	Driveways all front the same street the single-family home faces. Homes consist of front-facing garages or no garages.	The garage will be attached and located approximately 11 ½ feet in front of the front façade.

According to Section 04, *Residential Parking*, of Article 06, *Parking and Loading*, of the Unified Development Code (UDC), "(i)n single-family or duplex districts, parking garages must be located at least 20-feet behind the front façade for front entry garages …" In this case, the applicant's proposed garage is oriented approximately 11½ feet in front of the front façade of the proposed single-family home; however, staff should point out that this is not atypical for this area or properties located within the Southside Neighborhood Residential Overlay (SRO) District. A waiver to the garage orientation is a discretionary decision for the City Council pending a recommendation from the Planning and Zoning Commission. If this Specific Use Permit (SUP) request is approved by the Planning and Zoning Commission and City Council, the garage setback requirement will be waived. With the exception of the garage orientation, the proposed single-family home meets all of the density and dimensional requirements as stipulated by the Unified Development Code (UDC) for a property in a Single-Family 7 (SF-7) District and the Southside Residential Neighborhood Overlay (SRO) District.

For the purpose of comparing the proposed home to the existing single-family housing located adjacent to or in the vicinity of the subject property, staff has provided photos of the properties along Sherman Street and also provided the proposed building elevations in the attached packet. The approval of this request is a discretionary decision for the City Council pending a recommendation from the Planning and Zoning Commission and a finding that the proposed house <u>will not</u> have a negative impact on the existing subdivision.

NOTIFICATIONS

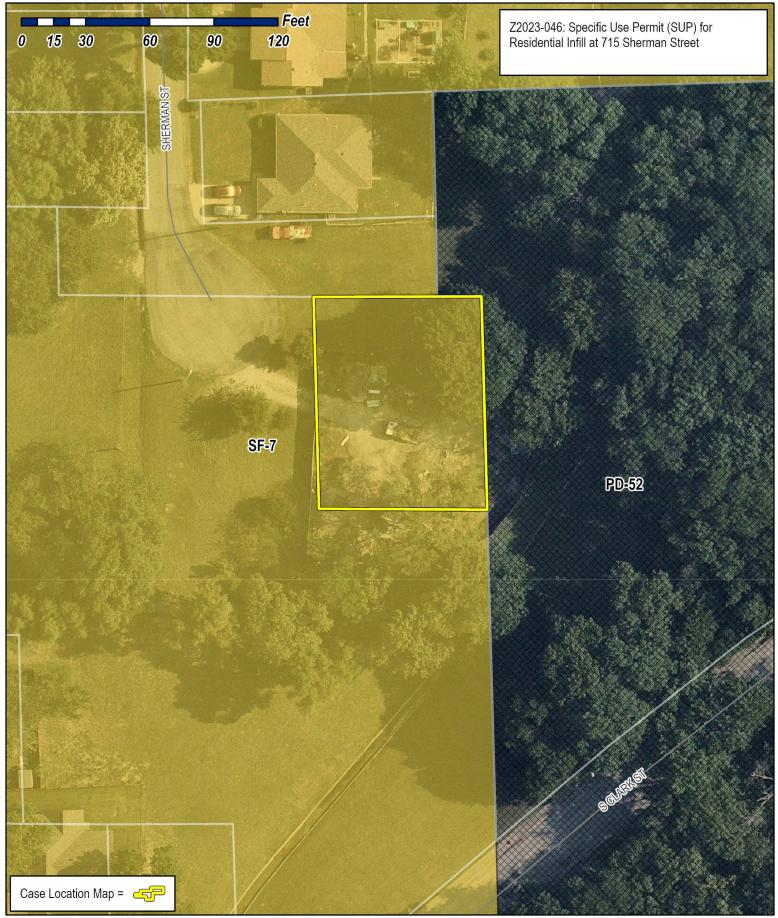
On September 28, 2023, staff mailed 67 notices to property owners and occupants within 500-feet of the subject property. There were no Homeowners Associations (HOAs) within 1,500-feet of the subject property participating in the Neighborhood Notification Program. Additionally, staff posted a sign on the subject property, and advertised the public hearings in the Rockwall Herald Banner as required by the Unified Development Code (UDC). At the time this report was drafted, staff had not received any notices back regarding the applicant's request.

CONDITIONS OF APPROVAL

If the Planning and Zoning Commission chooses to recommend approval of the applicant's request for a <u>Specific Use Permit</u> (<u>SUP</u>) for Residential Infill in an Established Subdivision, then staff would propose the following conditions of approval:

- (1) The applicant shall be responsible for maintaining compliance with the operational conditions contained in the <u>Specific</u> <u>Use Permit (SUP)</u> ordinance and which are detailed as follows:
 - (a) Development of the *Subject Property* shall generally conform to the *Residential Plot Plan* as depicted in *Exhibit* 'A' of the draft ordinance.
 - (b) Construction of a single-family home on the *Subject Property* shall generally conform to the *Building Elevations* depicted in *Exhibit 'B'* of the draft ordinance; and,
 - (c) Once construction of the single-family home has been completed, inspected, and accepted by the City, the Specific Use Permit (SUP) shall expire, and no further action by the property owner shall be required.
- (2) Any construction resulting from the approval of this <u>Specific Use Permit (SUP)</u> shall conform to the requirements set forth by the Unified Development Code (UDC), the International Building Code (IBC), the Rockwall Municipal Code of Ordinances, city adopted engineering and fire codes and with all other applicable regulatory requirements administered and/or enforced by the state and federal government.

	DEVELOPME City of Rockwall Planning and Zonin 385 S. Goliad Street Rockwall, Texas 7508	ng Department	ION		NING CASE NO. LICATION IS NO PLANNING DIRE ANNING:	T CONSIDERED ACCEF	
PLEASE CHECK THE AP	PROPRIATE BOX BELOW TO	INDICATE THE TYPE OF D	EVELOPME	NT REQUEST [SE	ELECT ONLY O	NE BOX]:	
PRELIMINARY PLA FINAL PLAT (\$300) REPLAT (\$300.00 AMENDING OR MI PLAT REINSTATEI SITE PLAN APPLICA SITE PLAN (\$250.0)	00.00 + \$15.00 ACRE) ¹ AT (\$200.00 + \$15.00 ACRE) ¹ .00 + \$20.00 ACRE) ¹ + \$20.00 ACRE) ¹ NOR PLAT (\$150.00) MENT REQUEST (\$100.00) TION FEES:	ING PLAN (\$100.00)		MINING THE FEE, PLE/ MOUNT. FOR REQUES 00 FEE WILL BE ADD	0.00 + \$15.00 A (\$200.00 + \$1: ANS (\$200.00 - <i>ES:</i> 00) SPECIAL EXCE ASE USE THE EXAC STS ON LESS THAN. DED TO THE APPLI	5.00 ACRE) 1 & 2	ONÉ (1) ACRE. EQUEST THAT
PROPERTY INFOR	MATION [PLEASE PRINT]						
ADDRESS SUBDIVISION GENERAL LOCATION	715 Sher BF BOY		hóc	eKevall	τX 7 οτ (5087 BLOCK	112
	N AND PLATTING INF						
CURRENT ZONING	58-7		CURREN	IT USE			
PROPOSED ZONING	5F-7		PROPOSE	DUSE	solent	fal Inf	1)
ACREAGE	.22	LOTS [CURRENT]			LOTS [PROP		
SITE PLANS AND P REGARD TO ITS API RESULT IN THE DEN	LATS: BY CHECKING THIS BOX PROVAL PROCESS, AND FAILUR	YOU ACKNOWLEDGE THAT E TO ADDRESS ANY OF STA	DUE TO THI FF'S COMME	E PASSAGE OF <u>HI</u> NTS BY THE DATE	<u>B3167</u> THE CITY PROVIDED ON	' NO LONGER HAS FL THE DEVELOPMENT C	EXIBILITY WITH CALENDAR WILL
ی OWNER کی CONTACT PERSON	NT/AGENT INFORMATI MSA Capito Auben Fra 371 Crescent	n/ LLC 19030 cc		RY CONTACT/ORIG CANT JMS RESS 58	s Custe	om Home:	s LLC
CITY, STATE & ZIP	hockwall, TX +14-471-230	(75067 ci		& ZIP MO		TX 7503.	2
	ruben. fragos				-	scustombon	les.net
	•		Rub			DWNER] THE UNDER	
\$	M THE OWNER FOR THE PURPOSE TO COVER THE COST 20 BY SIGNING WITHIN THIS APPLICATION TO TH I WITH THIS APPLICATION, IF SUCH	OF THIS APPLICATION, HAS BE THIS APPLICATION, I AGREE T IE PUBLIC. THE CITY IS ALS	EEN PAID TO T HAT THE CITY SO AUTHORIZ	THE CITY OF ROCKV (OF ROCKWALL (I.I ED AND PERMITTE	VALL ON THIS THI E. "CITY") IS AUTI ED TO REPRODU	E HORIZED AND PERMITT ICE ANY COPYRIGHTEL	DAY OF
GIVEN UNDER MY HAND AN	D SEAL OF OFFICE ON THIS THE	B DAY OF SE	ptemb	10.703	STARY PLIGE	YVONNE HANKS Notary ID #57465	20 C
	OWNER'S SIGNATURE	Sh	/			My Commission Exp May-6,-2026 -	
NOTARY PUBLIC IN AND FO	R THE STATE OF TEXAS			ħ.	COMMISSION	EVPIDES	
DEVE	LOPMENT APPLICATION	OF ROCKWALL + 1815 SOUTH	aniuc in	iter • KOCKWAL	TX 75087 + [P	1 (972) 771 7745	

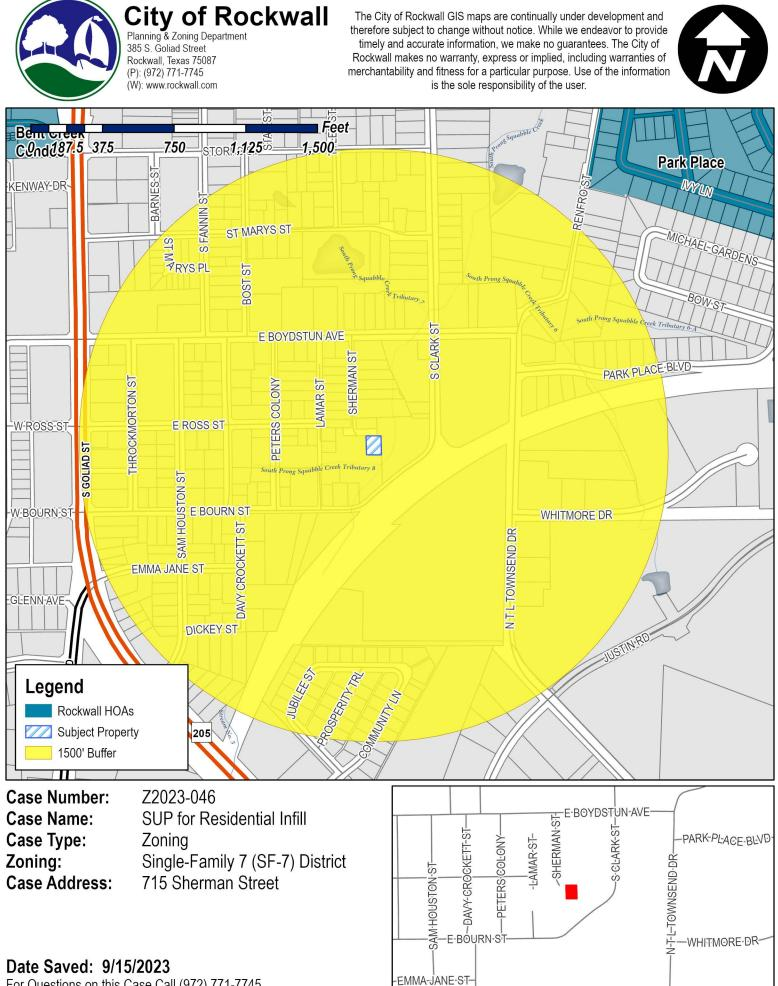




City of Rockwall Planning & Zoning Department 385 S. Goliad Street Rockwall, Texas 75087 (P): (972) 771-7745 (W): www.rockwall.com

The City of Rockwall GIS maps are continually under development and therefore subject to change without notice. While we endeavor to provide timely and accurate information, we make no guarantees. The City of Rockwall makes no warranty, express or implied, including warranties of merchantability and fitness for a particular purpose. Use of the information is the sole responsibility of the user.



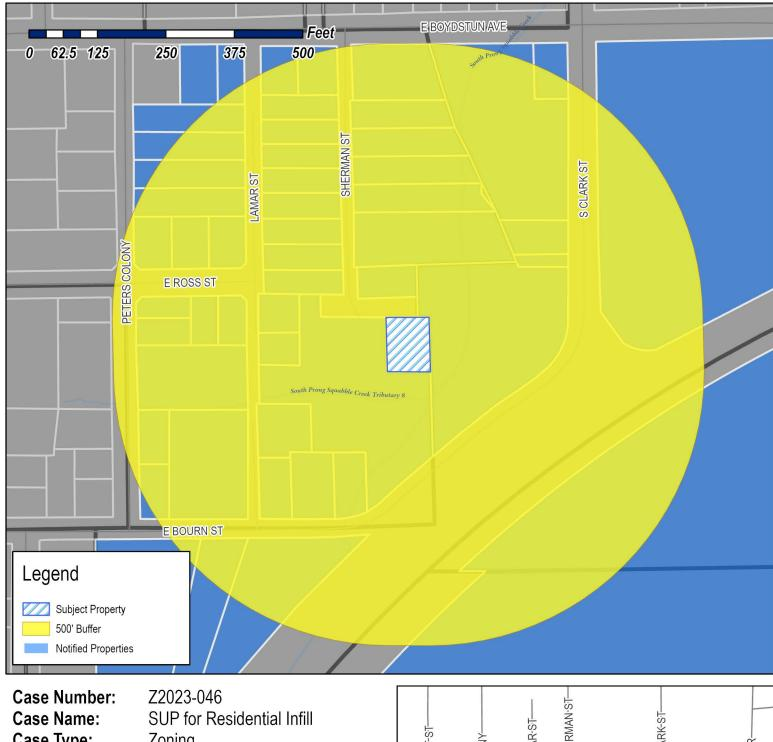


For Questions on this Case Call (972) 771-7745

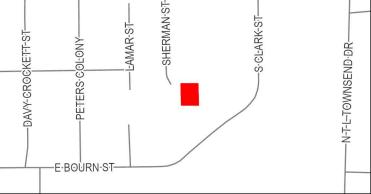
City of Rockwall Planning & Zoning Department 385 S. Goliad Street

Planning & Zoning Departu 385 S. Goliad Street Rockwall, Texas 75087 (P): (972) 771-7745 (W): www.rockwall.com The City of Rockwall GIS maps are continually under development and therefore subject to change without notice. While we endeavor to provide timely and accurate information, we make no guarantees. The City of Rockwall makes no warranty, express or implied, including warranties of merchantability and fitness for a particular purpose. Use of the information is the sole responsibility of the user.





Case Name: Case Type: Zoning: Case Address: 22023-046 SUP for Residential Infill Zoning Single-Family 7 (SF-7) District 715 Sherman Street



Date Saved: 9/15/2023 For Questions on this Case Call: (972) 771-7746

ROCKWALL COUNTY C/O COUNTY TREASURER 101 E RUSK ST SUITE 101 ROCKWALL, TX 75087

STRANGE EMERSON JR 1521 NOVEL CT GARLAND, TX 75040

DENSON PATRICIA STRANGE 2521 LOUDON ST W ROCKWALL, TX 75032

PIEDRA ANGULAR AG A CORP 418 E BOURN ST ROCKWALL, TX 75087

> MARTIN HELEN 501 E BOURN ST ROCKWALL, TX 75087

SILVA JAVIER AND **BERNARDO LAWRENCE 58 WINDSOR DRIVE** FATE, TX 75474

RESIDENT 604 S ROSS ROCKWALL, TX 75087

GAMEZ DAVID & PETRA 606 E BOYDSTUN AVE ROCKWALL, TX 75087

SCHUMANN LAURIE A 610 E BOYDSTUN AVE ROCKWALL, TX 75087

KAUFMANN DOUGLAS A **627 SORITA CIRCLE** HEATH, TX 75032

JOHNSON PAMELA 1310 COLONY DR GARLAND, TX 75040

DALLAS-GARLAND & NORTHEASTERN RAILROAD C/O GENESEE & WYOMING RAILROAD 1940 ENCHANTED WAY 201 GRAPEVINE, TX 76051

> OFF MARKET LLC DBA BIG STATE HOME BUYERS 2800 N LOOP WEST #925 HOUSTON, TX 77092

UPPER ROOM TEMPLE HOLYNESS CHURCH 423 WILLOW RIDGE CIRCLE ROCKWALL, TX 75032

> RESIDENT 505 E BOURN ST ROCKWALL, TX 75087

ALLEN DONNA ANETTE AND JACQUELINE YVETTE JACOBS AND JEFFREY DWAYNE JACOBS **5961 CONNIE LANE** ROCKWALL, TX 75032

> **KRONLAGE HOLLIE** 605 E ROSS STREET ROCKWALL, TX 75087

> RESIDENT 608 E BOYDSTUN AVE ROCKWALL, TX 75087

GAMEZ DAVID 614 E BOYDSTUN AVE ROCKWALL, TX 75087

TALARICO CHRISTOPHER AND JUSTIN 633 STILLMEADOW DR RICHARDSON, TX 75081

HOGUE MIKE & VICKY 1498 HUBBARD DR FORNEY, TX 75126

BALL JUSTIN 2155 CLUBVIEW DR ROCKWALL, TX 75087

ANGULAR PIEDRA A/G 418 E BOURN ST ROCKWALL, TX 75087

RESIDENT 501 E BOURN AVE ROCKWALL, TX 75087

SHERWIN CAROLYN MARIE **509 E BOURN STREET** ROCKWALL, TX 75087

> RESIDENT 604 E BOYDSTUN AVE ROCKWALL, TX 75087

RESIDENT 606 ROSS ROCKWALL, TX 75087

HUBBARD ALPHINEEZES 609 E ROSS ST ROCKWALL, TX 75087

KAUFMANN PROPERTIES LLC % DOUGLAS A KAUFMANN 627 SORITA CIR HEATH, TX 75032

> RESIDENT 702 S CLARK ST ROCKWALL, TX 75087

EBY JENNIFER 703 PETERS COLONY ROCKWALL, TX 75087

STRANGE ANTHONY I SR & LISA D 705 N SHERMAN ROCKWALL, TX 75087

> RESIDENT 706 S CLARK ST ROCKWALL, TX 75087

COCHRAN SANDRA AND JOE 708 SHERMAN ST ROCKWALL, TX 75087

> SMITH PAMELA K 709 SHERMAN STREET ROCKWALL, TX 75087

ALLEN ETHEL JEAN 711 SHERMAN ST ROCKWALL, TX 75087

RESIDENT 713 SHERMAN ST ROCKWALL, TX 75087

RESIDENT 716 SHERMAN ST ROCKWALL, TX 75087

MATHIS MALCOLM AND CHRISTIE 801 LAMAR ST ROCKWALL, TX 75087

> FISHER JESSICA 803 PETERS COLONY ROCKWALL, TX 75087

ROSS LESLIE 703 SHERMAN ST ROCKWALL, TX 75087

ANDUJAR AMY ELIZABETH MAYER 705 PETERS COLONY ROCKWALL, TX 75087

> RESIDENT 707 S CLARK ROCKWALL, TX 75087

> RESIDENT 709 N SHERMAN ST ROCKWALL, TX 75087

> SANCHEZ FATIMA L 710 SHERMAN ST ROCKWALL, TX 75087

> RESIDENT 712 CLARK ST ROCKWALL, TX 75087

RESIDENT 715 SHERMAN ST ROCKWALL, TX 75087

RESIDENT 725 PETERS COLONY ROCKWALL, TX 75087

HASS DANIEL & AMBER 801 PETERS COLONY ROCKWALL, TX 75087

ST PAUL AFRICAN METHODIST EPISCOPAL CHURCH 805 PETERS COLONY ROCKWALL, TX 75087 SCROGGINS MURRAY 704 SHERMAN ST ROCKWALL, TX 75087

RESIDENT 706 SHERMAN ST ROCKWALL, TX 75087

ABARCA JOANNE 707 SHERMAN ST ROCKWALL, TX 75087

HEJI PAUL M 709 PETERS COLONY ROCKWALL, TX 75087

RESIDENT 711 LAMAR ROCKWALL, TX 75087

RESIDENT 712 SHERMAN ST ROCKWALL, TX 75087

CABERA JUAN R & NOEMI E 715 PETERS COLONY ROCKWALL, TX 75087

ROCKWALL INDEPENDENT SCHOOL DISTRICT PUBLIC FACILITY CORP 801 E WASHINGTON ST ROCKWALL, TX 75087

> SHAW JERRY GAIL 803 LAMAR ST ROCKWALL, TX 75087

ST PAUL AFRICAN METHODIST EPISCOPAL CHURCH 805 PETERS COLONY ROCKWALL, TX 75087 RESIDENT 950 TOWNSEND RD ROCKWALL, TX 75087 HILLMAN HOUSING LLC 9706 HEARTSTONE LANE ROCKWALL, TX 75087 ROCKWALL HABITAT FOR HUMANITY PO BOX 4 ROCKWALL, TX 75087

PUBLIC NOTICE

CITY OF ROCKWALL PLANNING AND ZONING DEPARTMENT PHONE: (972) 771-7745 EMAIL: PLANNING@ROCKWALL.COM

Property Owner and/or Resident of the City of Rockwall:

You are hereby notified that the City of Rockwall Planning and Zoning Commission and City Council will consider the following application:

Z2023-046: SUP for Residential Infill

Hold a public hearing to discuss and consider a request by Javier Silva of JMS Custom Homes, LLC on behalf of Ruben Fragoso of RSR Capital, LLC for the approval of a <u>Specific Use Permit (SUP)</u> for Residential Infill Adjacent to an Established Subdivision for the purpose of constructing a single-family home on a 0.22-acre parcel of land identified as Lot C, Block 112, B. F. Boydston Addition, City of Rockwall, Rockwall County, Texas, zoned Single-Family 7 (SF-7) District, situated within the Southside Residential Neighborhood Overlay (SRO) District, addressed as 715 Sherman Street, and take any action necessary.

For the purpose of considering the effects of such a request, the Planning and Zoning Commission will hold a public hearing on <u>*Tuesday, October 10, 2023 at 6:00</u></u>, and the City Council will hold a public hearing on <u><i>Monday, October 16, 2023 at 6:00 PM*</u>. These hearings will be held in the City Council Chambers at City Hall, 385 S. Goliad Street.</u>

As an interested property owner, you are invited to attend these meetings. If you prefer to express your thoughts in writing please return the form to:

Angelica Guevara Rockwall Planning and Zoning Dept. 385 S. Goliad Street Rockwall, TX 75087

You may also email your comments to the Planning Department at planning@rockwall.com. If you choose to email the Planning Department please include your name and address for identification purposes.

Your comments must be received by Monday, October 16, 2023 at 4:00 PM to ensure they are included in the information provided to the City Council.

Sincerely,

Ryan Miller, AICP







MORE INFORMATION ON THIS CASE CAN BE FOUND AT: https://sites.google.com/site/rockwallplanning/development/development-cases

- - PLEASE RETURN THE BELOW FORM -

Case No. Z2023-046: SUP for Residential Infill

Please place a check mark on the appropriate line below:

I am in favor of the request for the reasons listed below.

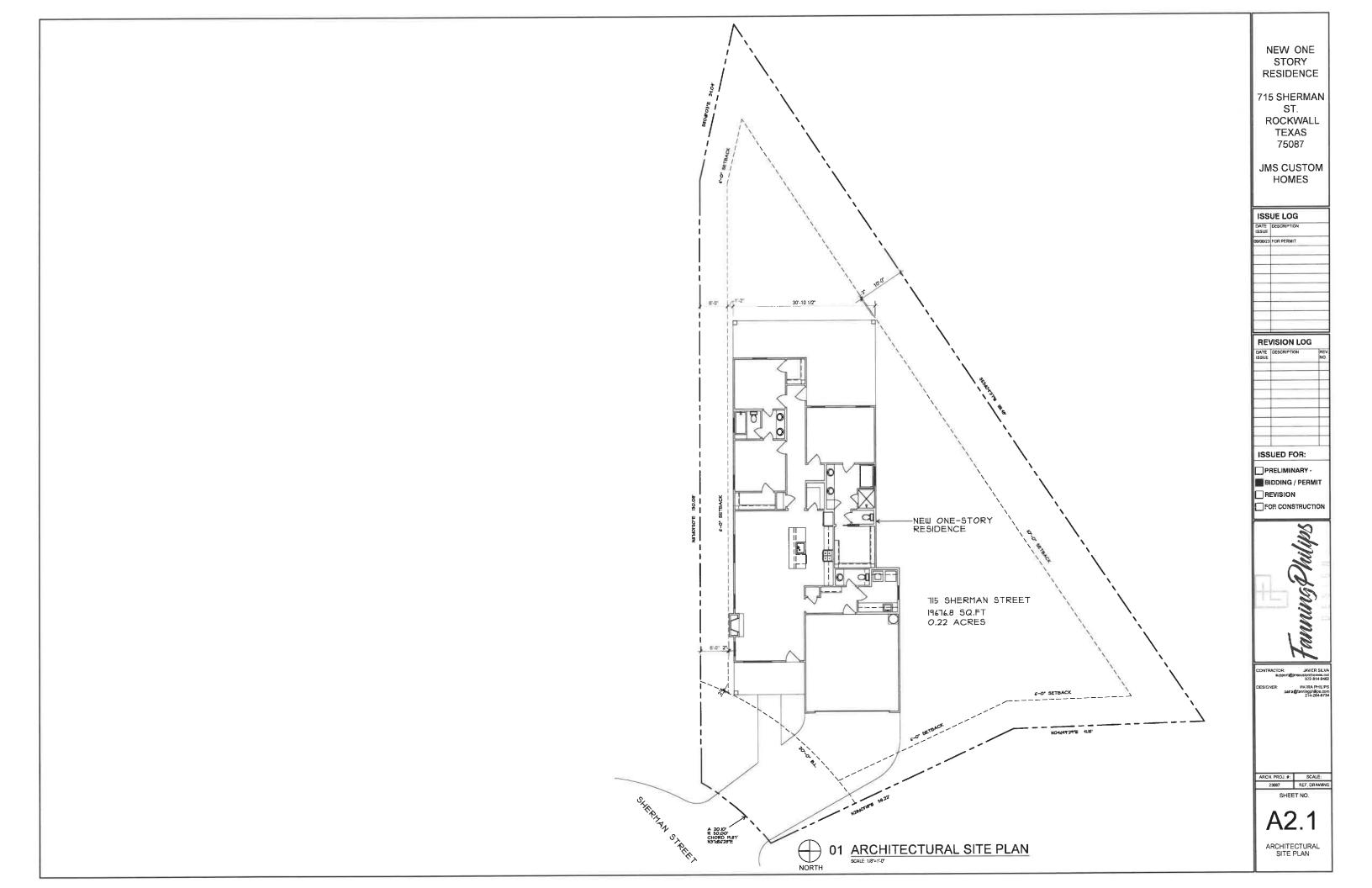
I am opposed to the request for the reasons listed below.

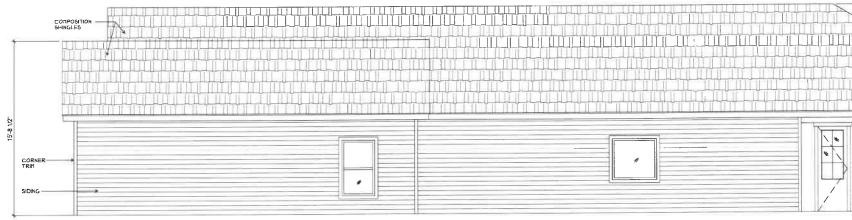
Name:

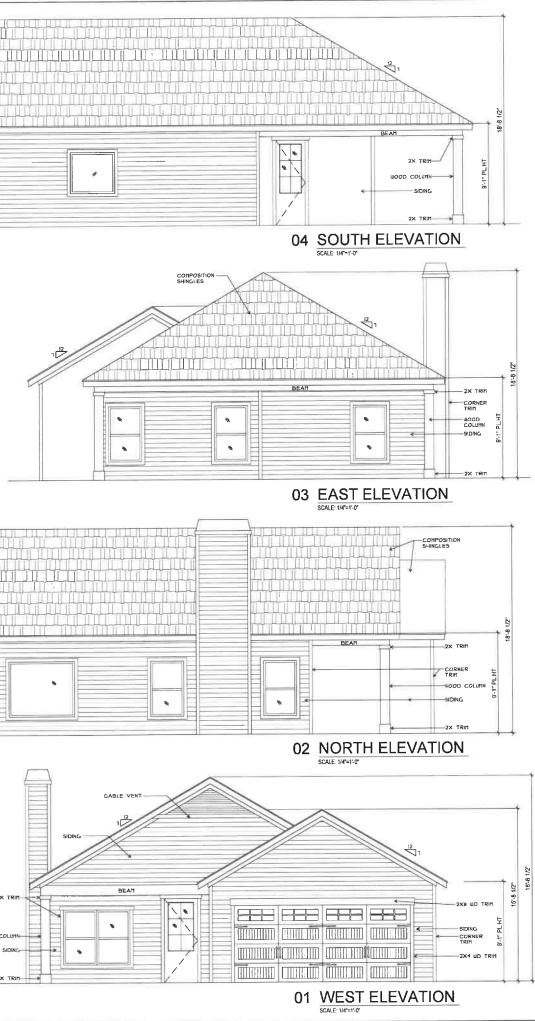
Address:

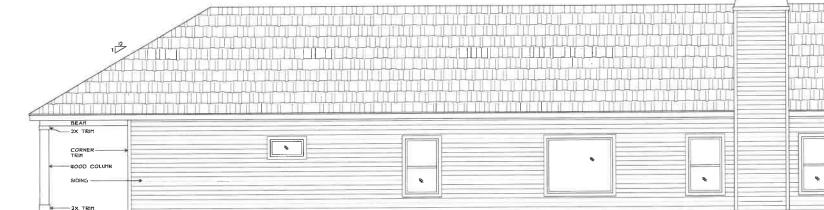
Tex. Loc. Gov. Code, Sec. 211.006 (d) If a proposed change to a regulation or boundary is protested in accordance with this subsection, the proposed change must receive, in order to take effect, the affirmative vote of at least three-fourths of all members of the governing body. The protest must be written and signed by the owners of at least 20 percent of either: (1) the area of the lots or land covered by the proposed change; or (2) the area of the lots or land immediately adjoining the area covered by the proposed change and extending 200 feet from that area.

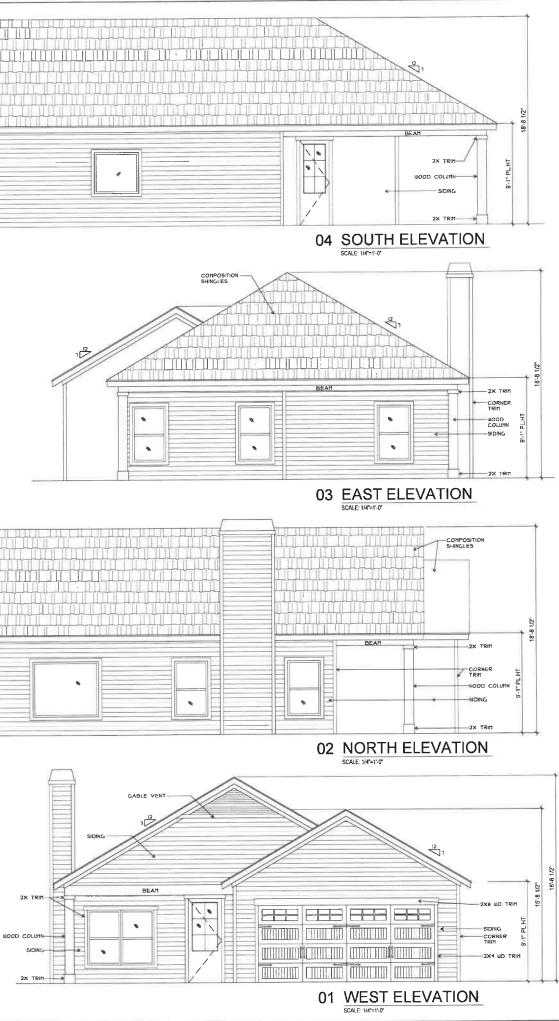
PLEASE SEE LOCATION MAP OF SUBJECT PROPERTY ON THE BACK OF THIS NOTICE















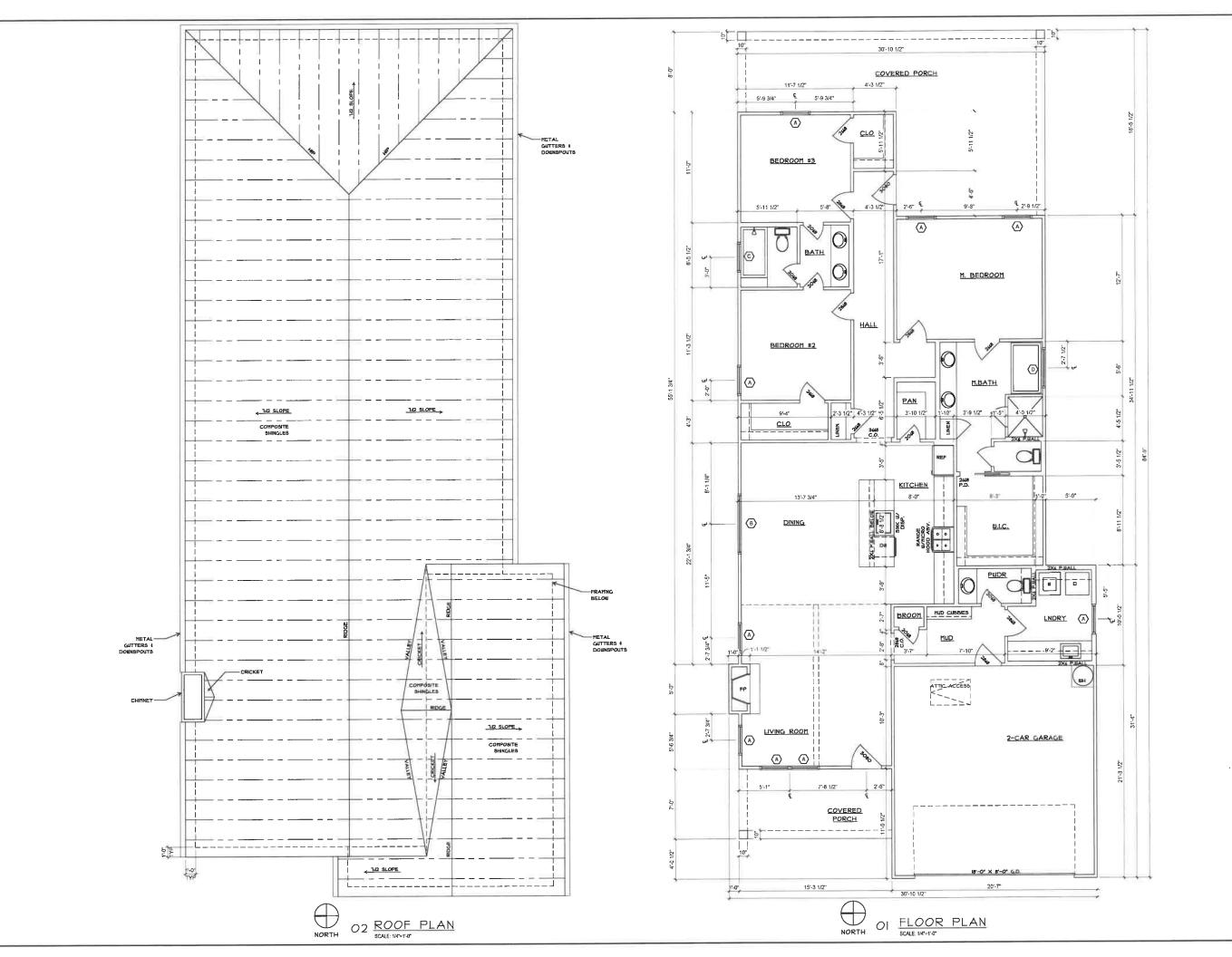


NEW RESIDENCE

715 SHERMAN ST. ROCKWALL TX

SHEET II	NDEX	REV	DATE
A-1.0	COVER SHEET		
A-2.1	ARCHITECTURAL SITE PLAN		
A-3.1	NOTES, DETAILS, SCHEDULES		
A-3.2	FLOOR & ROOF PLANS		
A-5.1	ELEVATIONS		
A-6.1	POWER PLAN		





NEW ONE STORY RESIDENCE
715 SHERMAN ST. ROCKWALL TEXAS 75087
JMS CUSTOM HOMES
ISSUE LOG
REVISION LOG
ISSUED FOR:
PRELIMINARY - BIDDING / PERMIT REVISION FOR CONSTRUCTION
Fanning Philips
CONTRACTOR: AVVER SILVA support@imecusion/bores.net 372:414942 DESIGNER: PATTA PHLIPS parta@fansingshilps.com 214:2844734
support@imscustomhomes.net 972-814-9462 DESIGNER: PATRA PHILIPS



HOUSING ANALYSIS FOR CASE NO. Z2023-046

PLANNING AND ZONING DEPARTMENT

385 S. GOLIAD STREET • ROCKWALL, TX 75087 PHONE: (972) 771-7745 • EMAIL: PLANNING@ROCKWALL.COM

ADJACENT HOUSING ATTRIBUTES

ADDRESS	HOUSING TYPE	YEAR BUILT	HOUSE SF	ACCESSORY BUILDING	EXTERIOR MATERIALS
704 Sherman Street	Single-Family Home	1980	980	N/A	Siding
705 Sherman Street	Single-Family Home	1994	1,350	117	Brick and Siding
706 Sherman Street	Single-Family Home	2020	2,538	N/A	Siding
707 Sherman Street	Single-Family Home	2007	1,494	N/A	Brick and Siding
708 Sherman Street	Single-Family Home	1974	1,400	480	Siding
709 Sherman Street	Single-Family Home	2007	1,494	40	Brick and Siding
710 Sherman Street	Single-Family Home	1994	1,200	N/A	Siding
711 Sherman Street	Single-Family Home	1982	2,942	N/A	Siding
712 Sherman Street	Vacant	N/A	N/A	N/A	N/A
713 Sherman Street	Single-Family Home	1990	1,896	N/A	Brick
715 Sherman Street	Vacant	N/A	N/A	N/A	N/A
716 Sherman Street	Vacant	N/A	N/A	N/A	N/A
	AVERAGES:	1994	1,699	212	



HOUSING ANALYSIS FOR CASE NO. Z2023-046

PLANNING AND ZONING DEPARTMENT 385 S. GOLIAD STREET • ROCKWALL, TX 75087 PHONE: (972) 771-7745 • EMAIL: <u>PLANNING@ROCKWALL.COM</u>



704 Sherman Street



705 Sherman Street



HOUSING ANALYSIS FOR CASE NO. Z2023-046

PLANNING AND ZONING DEPARTMENT 385 S. GOLIAD STREET • ROCKWALL, TX 75087 PHONE: (972) 771-7745 • EMAIL: <u>PLANNING@ROCKWALL.COM</u>



706 Sherman Street



707 Sherman Street



HOUSING ANALYSIS FOR CASE NO. Z2023-046

PLANNING AND ZONING DEPARTMENT 385 S. GOLIAD STREET • ROCKWALL, TX 75087 PHONE: (972) 771-7745 • EMAIL: <u>PLANNING@ROCKWALL.COM</u>



708 Sherman Street



709 Sherman Street



HOUSING ANALYSIS FOR CASE NO. Z2023-046

PLANNING AND ZONING DEPARTMENT 385 S. GOLIAD STREET • ROCKWALL, TX 75087 PHONE: (972) 771-7745 • EMAIL: <u>PLANNING@ROCKWALL.COM</u>



710 Sherman Street



711 Sherman Street



HOUSING ANALYSIS FOR CASE NO. Z2023-046

PLANNING AND ZONING DEPARTMENT 385 S. GOLIAD STREET • ROCKWALL, TX 75087 PHONE: (972) 771-7745 • EMAIL: <u>PLANNING@ROCKWALL.COM</u>



712 Sherman Street



713 Sherman Street



HOUSING ANALYSIS FOR CASE NO. Z2023-046

PLANNING AND ZONING DEPARTMENT 385 S. GOLIAD STREET • ROCKWALL, TX 75087 PHONE: (972) 771-7745 • EMAIL: <u>PLANNING@ROCKWALL.COM</u>



715 Sherman Street



716 Sherman Street

ORDINANCE NO. 23-XX

SPECIFIC USE PERMIT NO. S-2XX

AN ORDINANCE OF THE CITY COUNCIL OF THE CITY OF ROCKWALL, TEXAS, AMENDING THE UNIFIED DEVELOPMENT CODE (UDC) [ORDINANCE NO. 20-02] OF THE CITY OF ROCKWALL, ROCKWALL COUNTY, TEXAS, AS PREVIOUSLY AMENDED, SO AS TO GRANT A SPECIFIC USE PERMIT (SUP) FOR RESIDENTIAL INFILL ADJACENT TO AN ESTABLISHED SUBDIVISION TO ALLOW THE CONSTRUCTION OF A SINGLE-FAMILY HOME ON A 0.22-ACRE PARCEL OF LAND, IDENTIFIED AS LOT C, BLOCK 112, B.F. BOYDSTUN ADDITION, CITY OF ROCKWALL, ROCKWALL COUNTY, TEXAS; AND MORE SPECIFICALLY DESCRIBED AND DEPICTED IN EXHIBIT 'A' OF THIS ORDINANCE; PROVIDING FOR SPECIAL CONDITIONS; PROVIDING FOR A PENALTY OF FINE NOT TO EXCEED THE SUM OF TWO THOUSAND DOLLARS (\$2,000.00) FOR EACH OFFENSE; PROVIDING FOR A SEVERABILITY CLAUSE; PROVIDING FOR A REPEALER CLAUSE; PROVIDING FOR AN EFFECTIVE DATE.

WHEREAS, the City has received a request by Javier Silva of JMS Custom Homes, LLC for the approval of a <u>Specific Use Permit (SUP)</u> for Residential Infill Adjacent to an Established Subdivision on a 0.22-acre parcel of land identified as Lot C, Block 112, B.F. Boydstun Addition, City of Rockwall, Rockwall County, Texas, zoned Single-Family 7 (SF-7) District, situated within the Southside Residential Neighborhood Overlay (SRO) District, addressed as 715 Sherman Street, and being more specifically described and depicted in *Exhibit 'A'* of this ordinance, which herein after shall be referred to as the *Subject Property* and incorporated by reference herein; and

WHEREAS, the Planning and Zoning Commission of the City of Rockwall and the governing body of the City of Rockwall, in compliance with the laws of the State of Texas and the ordinances of the City of Rockwall, have given the requisite notices by publication and otherwise, and have held public hearings and afforded a full and fair hearing to all property owners generally, and to all persons interested in and situated in the affected area and in the vicinity thereof, the governing body in the exercise of its legislative discretion has concluded that the Unified Development Code (UDC) [Ordinance No. 20-02] of the City of Rockwall should be amended as follows:

NOW, THEREFORE, BE IT ORDAINED by the City Council of the City of Rockwall, Texas;

SECTION 1. That the Unified Development Code (UDC) [*Ordinance No. 20-02*] of the City of Rockwall, as heretofore amended, be and the same is hereby amended so as to grant a Specific Use Permit (SUP) for *Residential Infill Adjacent to an Established Subdivision* to allow for the construction of a single-family home adjacent to an established subdivision in accordance with Article 04, *Permissible Uses*, the Unified Development Code (UDC) [*Ordinance No. 20-02*] on the *Subject Property*; and,

SECTION 2. That the Specific Use Permit (SUP) shall be subject to the requirements set forth in

Subsection 03.01, General Residential District Standards, and Subsection 03.09, Single-Family 7 (SF-7) District, of Article 05, District Development Standards, of the Unified Development Code (UDC) [Ordinance No. 20-02] -- as heretofore amended and may be amended in the future -- and with the following conditions:

2.1 OPERATIONAL CONDITIONS

The following conditions pertain to the construction of a single-family home and on the *Subject Property* and conformance to these operational conditions are required:

- 1) The development of the *Subject Property* shall generally conform to the <u>Residential Plot Plan</u> as depicted in *Exhibit 'B'* of this ordinance.
- 2) The construction of a single-family home on the *Subject Property* shall generally conform to the *Building Elevations* depicted in *Exhibit* 'C' of this ordinance.

2.2 COMPLIANCE

Approval of this ordinance in accordance with Subsection 02.02, *Specific Use Permits (SUP)* of Article 11, *Development Applications and Review Procedures*, of the Unified Development Code (UDC) will require the *Subject Property* to comply with the following:

 Upon obtaining a Building Permit, should the contractor operating under the guidelines of this ordinance fail to meet the minimum operational requirements set forth herein and outlined in the Unified Development Code (UDC), the City may (after proper notice) initiate proceedings to revoke the Specific Use Permit (SUP) in accordance with Subsection 02.02(F), Revocation, of Article 11, Development Applications and Revision Procedures, of the Unified Development Code (UDC) [Ordinance No. 20-02].

SECTION 3. That the official zoning map of the City be corrected to reflect the changes in zoning described herein.

SECTION 4. That all ordinances of the City of Rockwall in conflict with the provisions of this ordinance be, and the same are hereby repealed to the extent of that conflict.

SECTION 5. Any person, firm, or corporation violating any of the provisions of this ordinance shall be deemed guilty of a misdemeanor and upon conviction shall be punished by a penalty of fine not to exceed the sum of *TWO THOUSAND DOLLARS (\$2,000.00)* for each offence and each and every day such offense shall continue shall be deemed to constitute a separate offense.

SECTION 6. If any section or provision of this ordinance or the application of that section or provision to any person, firm, corporation, situation or circumstance is for any reason judged invalid, the adjudication shall not affect any other section or provision of this ordinance or the application of any other section or provision to any other person, firm, corporation, situation or circumstance, and the City Council declares that it would have adopted the valid portions and applications of the ordinance without the invalid parts and to this end the provisions of this ordinance shall remain in full force and effect.

SECTION 7. That this ordinance shall take effect immediately from and after its passage.

PASSED AND APPROVED BY THE CITY COUNCIL OF THE CITY OF ROCKWALL, TEXAS, THIS THE 6th DAY OF NOVEMBER, 2023.

Trace Johannesen, Mayor

ATTEST:

Kristy Teague, City Secretary

APPROVED AS TO FORM:

Frank J. Garza, City Attorney

1st Reading: <u>October 16, 2023</u> 2nd Reading: <u>November 6, 2023</u>

Z2023-046: SUP for 715 Sherman Street Ordinance No. 23-XX; SUP # S-3XX

Page | 3

City of Rockwall, Texas

Exhibit 'A': Location Map

Address: 715 Sherman Street

Legal Description: Lot C, Block 112, B.F. Boydstun Addition



Z2023-046: SUP for 715 Sherman Street Ordinance No. 23-XX; SUP # S-3XX

City of Rockwall, Texas

Exhibit 'B': Residential Plot Plan

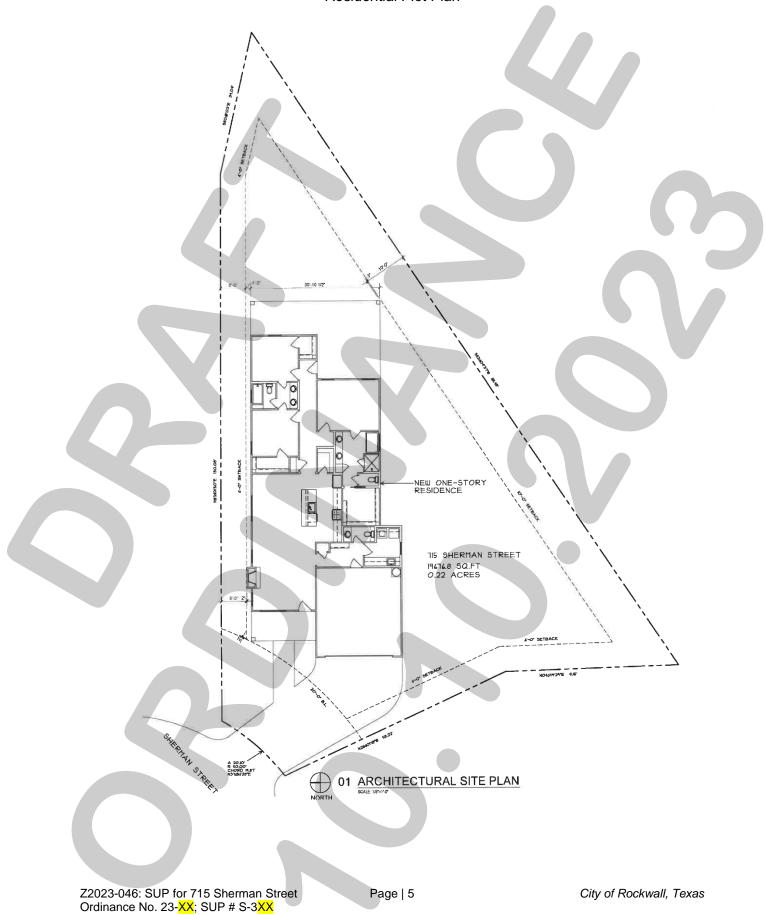


Exhibit 'C': Building Elevations







PLANNING AND ZONING COMMISSION CASE MEMO

PLANNING AND ZONING DEPARTMENT 385 S. GOLIAD STREET • ROCKWALL, TX 75087 PHONE: (972) 771-7745 • EMAIL: PLANNING@ROCKWALL.COM

TO:	Planning and Zoning Commission
DATE:	October 10, 2023
APPLICANT:	Jeff Wolf; Nexcourt, Inc
CASE NUMBER:	Z2023-047; Specific Use Permit (SUP) for Tennis Court (Pickleball Court)

SUMMARY

Hold a public hearing to discuss and consider a request by Jeff Wolf of Nexcourt, Inc. on behalf of Rafael Hidalgo for the approval of a <u>Specific Use Permit (SUP)</u> for Tennis Courts (Pickleball Courts) on a 0.7940-acre parcel of land identified as Lot 3, Block B, Eagle Point Estates Addition, City of Rockwall, Rockwall County, Texas, zoned Single-Family 10 (SF-10) District, situated within the Scenic Overlay (SOV) District, addressed as 1400 Ridge Road, and take any action necessary.

BACKGROUND

Based on the City's annexation ordinances the subject property was annexed on July 6, 1959 by *Ordinance No. 59-02* [*Case No. A1959-002*]. According to the to the City's *Historic Zoning Maps*, the subject property was zoned Single Family 2 (SF-2) District as of January 3, 1972. Between January 3, 1972 and May 16, 1983, this zoning designation was changed to a Single-Family 10 (SF-10) District. According to the Rockwall Central Appraisal District, currently situated on the subject property is a 3,927 SF single-family home built in 1986 and a 1,500 SF detached garage built in 1985.

PURPOSE

The applicant -- Jeff Wolf of Nexcourt, Inc -- is requesting the approval of a Specific Use Permit (SUP) to allow for the construction of a Pickleball Court.

ADJACENT LAND USES AND ACCESS

The subject property is addressed as 1400 Ridge Road. The land uses adjacent to the subject property are as follows:

- <u>North</u>: Directly north of the subject property are two (2) vacant lots (*i.e. lots 1 & 2, Block B, Eagle Point Estates*), which are zoned Single-Family 10 (SF-10) District. Beyond this is a 0.81-acre tract of land (*i.e. Tract 27 of the D. Atkins Survey, Abstract No. 1*) developed with a single-family home that is zoned Single-Family 10 (SF-10) District.
- South: Directly south of the subject property are five (5) lots (*i.e.* 1402, 1404, 1406A, 1406B, 1408, 1410, and 1412 Ridge Road), zoned Single-Family 10 (SF-10) District with single-family homes situated on them. Beyond this is Becky Lane, which is identified as a R2 (*i.e. residential, two* [2] lane, undivided roadway) on the OURHometown Vision 2040 Comprehensive Plan.
- <u>East</u>: Directly east of the subject property is Ridge Road, which is classified as an A4D (*i.e. arterial, four [4] lane, divided roadway*) on the OURHometown Vision 2040 Comprehensive Plan. Beyond this is a 6.6458-acre parcel of land (*i.e. Lot 4, Block A, Rockwall Commons*), zoned Planned Development District 1 (PD-1) for Multi-Family 15 (MF-15) District and General Retail (GR) District land uses.
- <u>West</u>: Directly west of the subject property is the Lake Ray Hubbard Estates Subdivision, which was established in 1973, consists of 65 single-family residential lots, and is zoned Single-Family 7 (SF-7) District. Beyond this is the corporate limits of the City of Rockwall followed by Lake Ray Hubbard.

CHARACTERISTICS OF THE REQUEST

The applicant has submitted an application and concept plan proposing to construct a 30-foot by 60-foot (*or 1,800 SF*) *Tennis Court (Pickleball Court)* on the subject property. The proposed structure will be situated on a concrete pad. The applicant has also indicated that there will be one (1) 17-foot pole with one (1) NextGen III LED Shoebox Lights mounted to it which will include shields and face towards the existing home on the subject property.

CONFORMANCE WITH THE CITY'S CODES

Article 13, *Definitions*, of the Unified Development Code (UDC) defines a *Tennis Court (Pickleball Court)* as "(a) surface designed and constructed for playing the game of tennis along with all fencing, nets and related appurtenances but excluding lighting for night play in residential areas except as may be otherwise permitted." According to the *Permissible Use Charts* contained in Article 04, *Permissible Uses*, of the Unified Development Code (UDC) a *Tennis Court (Pickleball Court)* requires a Specific Use Permit (SUP) in a Single-Family 10 (SF-10) District.

According to Section 10-491, Exterior Grounds, Article XII, Property Maintenance Code, of the Municipal Code of Ordinances, "(e)xterior lights placed or erected on private property shall be directed down and shall be of an indirect, diffused, or shielded type luminaries and so installed as not to produce harsh, bright light or direct illumination across the property line from a visible source of illumination so as not to create a traffic hazard or a public nuisance." The applicant has indicated that there will be lighting installed with the proposed *Tennis Court (Pickleball Court)* and has provided a photometric plan that shows general conformance to the property maintenance code.

STAFF ANALYSIS

In this case, the applicant has stated that the proposed *Private Tennis Court (Pickleball Court)* is primarily intended to be used as a basketball court; however, since this structure will incorporate a pickleball court and lighting, the SUP for a *Private Tennis Court* comes is required. Additionally, the SUP for a *Private Tennis Court (Pickleball Court)* allows for operational conditions including lighting standards. The applicant has indicated that there will be lighting installed with the proposed *Tennis Court (Pickleball Court)* and has provided a photometric plan that shows conformance to the property maintenance code, as mentioned earlier. Staff has provided an operational condition that requires the exterior lights to <u>not</u> exceed a maximum height of 17-feet and be placed or erected in a manner that is directed down and incorporate a <u>shielded</u> type of luminaire. In addition, the light shall be installed so as to not produce harsh, bright light or direct illumination across the property line from a visible source of illumination so as not to create a traffic hazard or public nuisance. With this being said, the Specific Use Permit (SUP) allows the Planning and Zoning Commission and City Council the ability review the full context of a request and grants them the discretion to approve or deny the request on a *case-by-case* basis.

When reviewing the location of the proposed structure, it does <u>not</u> appear to have a negative effect on the adjacent properties; however, when reviewing a *Private Tennis Court (Pickleball Court)*, other aspects of the request need to be reviewed such as nuisances like noise and lighting. In this case, pickleball can be a loud sport and with the addition of lighting, it can spill over to adjacent properties creating a potential nuisance. With this being said, the approval of a Specific Use Permit (SUP) is a discretionary decision for the City Council pending a recommendation from the Planning and Zoning Commission.

NOTIFICATIONS

On September 22, 2023, staff mailed 70 notices to property owners and occupants within 500-feet of the subject property. Staff also notified the Waterstone Homeowner's Association (HOA), which was the only Homeowner's Association (HOA) or Neighborhood Organization within 1,500-feet of the subject property participating in the Neighborhood Notification Program. Additionally, staff posted a sign on the subject property, and advertised the public hearings in the Rockwall Herald Banner as required by the Unified Development Code (UDC). At the time this report was drafted, staff had received 20 responses from property owners and occupants *within* the 500-foot notification area indicating they were in opposition of the applicant's request.

<u>NOTE</u>: According to Subsection 02.03(G), *Protest of a Zoning Change*, of Article 11, *Development Applications and Review Procedures*, of the Unified Development Code (UDC), "(p)roperty owners adjacent to and within a radius of 200-feet of a property for which a zoning change or Specific Use Permit (SUP) is being considered have the right to file a written protest against the

request. The land area of this 200-foot radius includes public right-of-way, open space and parkland. Whenever such written protest is signed by the owners of 20% or more of the area of the lots or land included in the request, or of the lots or land immediately adjoining the same and within the above mentioned 200-foot radius ... such zoning change or Specific Use Permit (SUP) shall require a supermajority vote (*i.e. a three-fourths vote of those members present*), with a minimum of four (4) votes in the affirmative required for approval." In accordance with this section of the Unified Development Code (UDC), staff has prepared a *For/Against Map* for the property owner notifications received within 200-feet of the subject property. Currently, the opposition to the applicant's request equates to <u>27.1%</u> of the total land area within 200-feet of the subject property. This means that this case will require a supermajority vote of the City Council for approval.


CONDITIONS OF APPROVAL

If the Planning and Zoning Commission chooses to recommend approval of the applicant's request for a <u>Specific Use Permit</u> (<u>SUP</u>) for a *Pickleball Court*, then staff would propose the following conditions of approval:

- (1) The applicant shall be responsible for maintaining compliance with the operational conditions contained in the <u>Specific Use</u> <u>Permit (SUP)</u> ordinance and which are detailed as follows:
 - (a) The *Private Tennis Court (Pickleball Court)* shall maintain conformance to the approved site plan depicted in Exhibits 'A' of this ordinance.
 - (b) Exterior lights placed or erected on the Private Tennis Court (Pickleball Court) shall not exceed a maximum height of 17-feet and be directed down. In addition, the lights shall be of the shielded type luminaries and installed so as to not to produce harsh, bright light or direct illumination across the property line from a visible source of illumination so as not to create a traffic hazard or public nuisance.
- (2) Any construction resulting from the approval of this <u>Specific Use Permit (SUP)</u> shall conform to the requirements set forth by the Unified Development Code (UDC), the International Building Code (IBC), the Rockwall Municipal Code of Ordinances, city adopted engineering and fire codes and with all other applicable regulatory requirements administered and/or enforced by the state and federal government.

	DEVELOPMENT APPLICA City of Rockwall Planning and Zoning Departme 385 S. Goliad Street Rockwall, Texas 75087	ATION PLAN NOT CITY SIGN DIRE	FF USE ONLY INNING & ZONING CASE NO. E: THE APPLICATION IS NOT CONSIDERED ACCEPTED BY THE UNTIL THE PLANNING DIRECTOR AND CITY ENGINEER HAVE IED BELOW. ECTOR OF PLANNING: ENGINEER:
Please check the ap	ppropriate box below to indicate the type of dev		
[] Preliminary Pla [] Final Plat (\$30 [] Replat (\$300.0 [] Amending or M [] Plat Reinstater Site Plan Applicat [] Site Plan (\$250	100.00 + \$15.00 Acre) ¹ at (\$200.00 + \$15.00 Acre) ¹ 0.00 + \$20.00 Acre) ¹ 00 + \$20.00 Acre) ¹ Minor Plat (\$150.00) ment Request (\$100.00)	[] Specific U [] PD Develo Other Applica [] Tree Rema [] Variance F Notes: 1: In determining	ange (\$200.00 + \$15.00 Acre) ¹ se Permit (\$200.00 + \$15.00 Acre) ¹ opment Plans (\$200.00 + \$15.00 Acre) ¹ t tion Fees:
		11	
Address	1400 Ridge Rd, Rock	vall 1X, 7	
Subdivision			Lot Block
General Location			
ZONING, SITE PI	LAN AND PLATTING INFORMATION [PLE	ASE PRINT]	
Current Zoning		Current Use	
Proposed Zoning		Proposed Use	
Acreage	Lots [Current]	Lots [Proposed]
	PLATS : By checking this box you acknowledge that due t tre to address any of staff's comments by the date provideo		<u>67</u> the City no longer has flexibility with regard to its approval lendar will result in the denial of your case.
OWNER/APPLIC	ANT/AGENT INFORMATION [PLEASE PRINT	CHECK THE PRIMARY	CONTACT/ORIGINAL SIGNATURES ARE REQUIRED]
[义] Owner	Rafael Hidalgo	[] Applicant	NEXCOURT, INC
Contact Person		Contact Person	JEFF WOLF
Address	1409 Ridge Rd Rockwall TX 75087	Address	1127 S. HIRPORT CIRCLE
City, State & Zip		City, State & Zip	EULESS, TX 76040
Phone	419 966 9281	Phone	682.556-2187
E-Mail	aaweaver 93 Ogmail.com	E-Mail	jeff. wolf @ nexcourt.com
Before me, the undersig this application to be tru "I hereby certify that I an cover the cost of this app that the City of Rockwal permitted to reproduce of information."	e and certified the following: n the owner for the purpose of this application; all informa olication, has been paid to the City of Rockwall on this the II (i.e. "City") is authorized and permitted to provide inform	tion submitted herein is y day of e mation contained withir this application, if such	[Owner] the undersigned, who stated the information on true and correct; and the application fee of \$, to 20^{2} By signing this application, I agree this application to the public. The City is also authorized and reproduction is associated or in response to a request for public GUEZAR MOHAMMED Notary Public, State of Texas Comm. Expires 06-04-2025 Notary ID 129445321
•• •• •• •	(Finder		
Notary Public in a	and for the State of Texas July Min		My Commission Expires OG C C Q (2525) L, TX 75087 + [P] (972) 771-7745 + [F] (972) 771-7727

DEVELOPMENT APPLICATION • CITY OF RO (K) A(L) 385 SOUTH GOL	IAD STREET • ROCKWALL, TX 75087 • [P] (972) 771-7745 • [F] (972) 771-
---	---

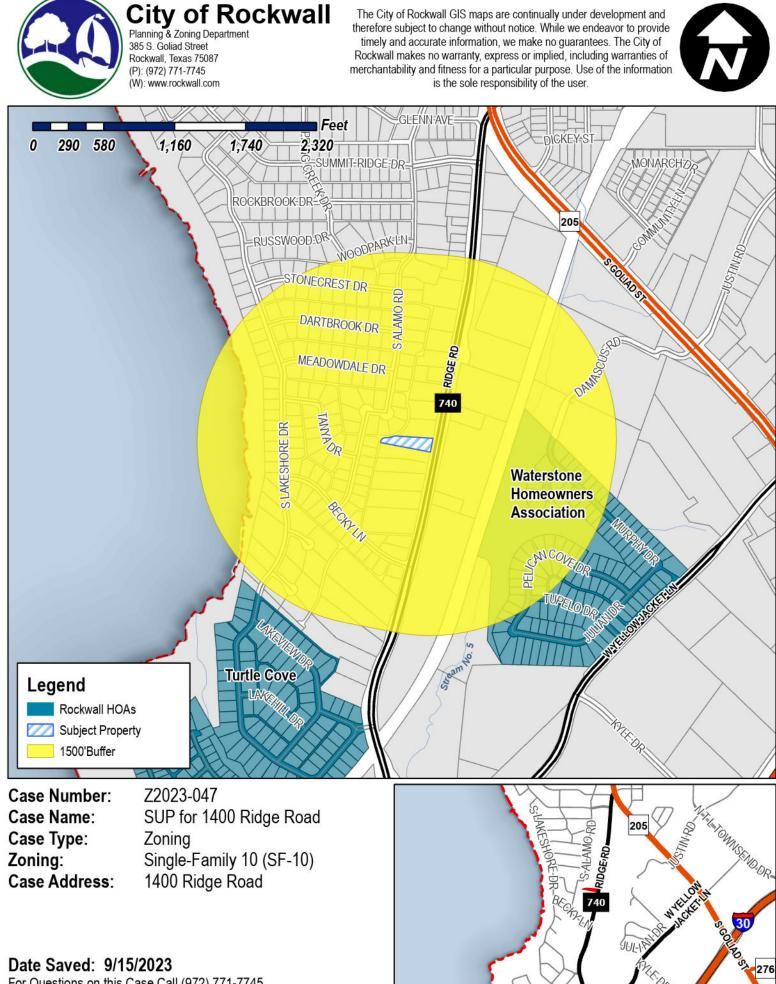




City of Rockwall Planning & Zoning Department 385 S. Goliad Street Rockwall, Texas 75087 (P): (972) 771-7745 (W): www.rockwall.com

The City of Rockwall GIS maps are continually under development and therefore subject to change without notice. While we endeavor to provide timely and accurate information, we make no guarantees. The City of Rockwall makes no warranty, express or implied, including warranties of merchantability and fitness for a particular purpose. Use of the information is the sole responsibility of the user.





For Questions on this Case Call (972) 771-7745

Ross, Bethany

From:	Zavala, Melanie
Sent:	Friday, September 22, 2023 10:32 AM
Cc:	Miller, Ryan; Ross, Bethany; Guevara, Angelica; Lee, Henry
Subject:	Neighborhood Notification Program [Z2023-047]
Attachments:	Public Notice (P&Z) (09.18.2023).pdf; HOA Map (09.19.2023).pdf

HOA/Neighborhood Association Representative:

Per your participation in the <u>Neighborhood Notification Program</u>, you are receiving this notice to inform your organization that a zoning case has been filed with the City of Rockwall that is located within 1,500-feet of the boundaries of your neighborhood. As the contact listed for your organization, you are encouraged to share this information with the residents of your subdivision. Please find the attached map detailing the property requesting to be rezoned in relation to your subdivision boundaries. Additionally, below is the summary of the zoning case that will be published in the Rockwall Herald Banner on <u>September 22, 2023</u>. The Planning and Zoning Commission will hold a public hearing on <u>Tuesday. October 10, 2023 at 6:00 PM</u>, and the City Council will hold a public hearing on <u>Monday, October 16, 2023 at 6:00 PM</u>. Both hearings will take place at 6:00 PM at City Hall, 385 S. Goliad, Rockwall, TX 75087.

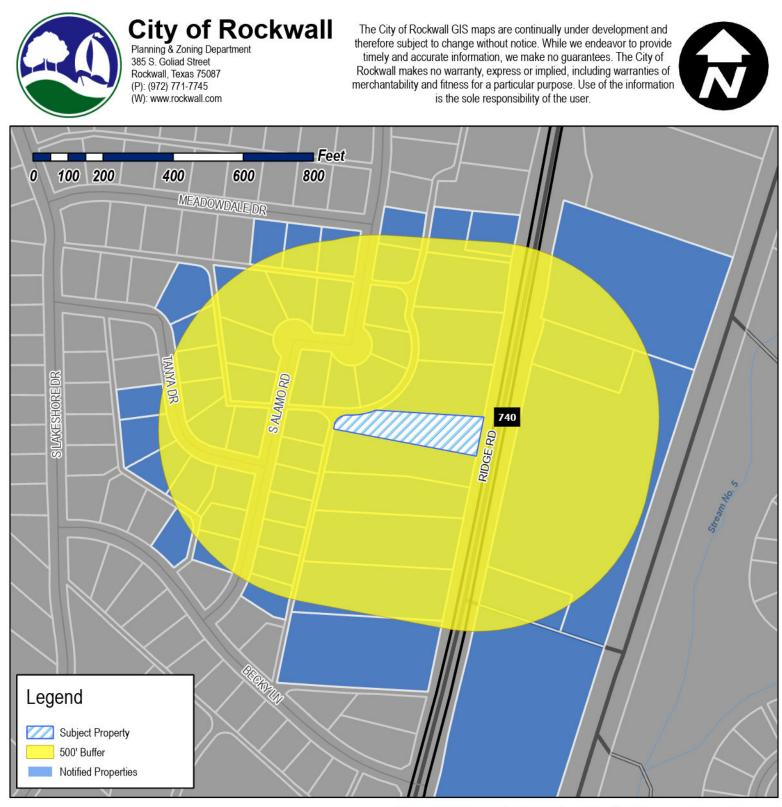
All interested parties are encouraged to submit public comments via email to <u>Planning@rockwall.com</u> at least 30 minutes in advance of the meeting. Please include your name, address, and the case number your comments are referring to. These comments will be read into the record during each of the public hearings. Additional information on all current development cases can be found on the City's website: <u>https://sites.google.com/site/rockwallplanning/development/development-cases.</u>

Z2023-047: SUP for Private Tennis Court

Hold a public hearing to discuss and consider a request by Jeff Wolf of Nexcourt, Inc. on behalf of Rafael Hidalgo for the approval of a <u>Specific Use Permit (SUP)</u> for Tennis Courts (Pickleball Courts) on a 0.7940-acre parcel of land identified as Lot 3, Block B, Eagle Point Estates Addition, City of Rockwall, Rockwall County, Texas, zoned Single-Family 10 (SF-10) District, situated within the Scenic Overlay (SOV) District, addressed as 1400 Ridge Road, and take any action necessary.

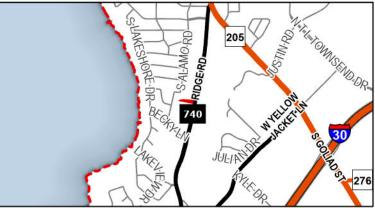
Thank You, Melanie Zavala

Planning & Zoning Coordinator | Planning Dept. | City of Rockwall 385 S. Goliad Street | Rockwall, TX 75087 <u>http://www.rockwall.com/</u> 972-771-7745 Ext. 6568



Case Number:Z20Case Name:SUCase Type:ZorZoning:SinCase Address:140

Z2023-047 SUP for Private Tennis Court Zoning Single-Family 10 (SF-10) District 1400 Ridge Road



HFS MANAGEMENT INC C/O HANNA SAHLIYEH 122 W JOHN CARPENTER FWY STE 400 IRVING, TX 75039

RESIDENT 1308 RIDGE RD ROCKWALL, TX 75087

RESIDENT 1312 RIDGE RD ROCKWALL, TX 75087

MASON RONALD E & GLORIA M 1402 RIDGE RD ROCKWALL, TX 75087

> RESIDENT 1406 RIDGE RD ROCKWALL, TX 75087

> ARCINIEGA MARK K 1423 S ALAMO ROAD ROCKWALL, TX 75087

RESIDENT 1505 S ALAMO RD ROCKWALL, TX 75087

RESIDENT 1510 S ALAMO RD ROCKWALL, TX 75087

BALLI DAVID OMAR AND EMILY FARRIS 1514 S ALAMO RD ROCKWALL, TX 75087

> GREEN TARA D AND JULIA R MCKINNEY 1518 SOUTH ALAMO ROAD ROCKWALL, TX 75087

RESIDENT 1301 RIDGE RD ROCKWALL, TX 75087

RESIDENT 1309 RIDGE RD ROCKWALL, TX 75087

RESIDENT 1316 RIDGE RD ROCKWALL, TX 75087

ROGERS FAMILY LIVING TRUST MICHAEL WAYNE ROGERS AND RELLA VILLASANA ROGERS, TRUSTEES 1404 RIDGE RD ROCKWALL, TX 75087

> NORMAN LINDA 1406-B RIDGE RD ROCKWALL, TX 75087

PINNELL LIVING TRUST CHARLES CRAIG PINNELL AND CATHY JENELL PINNELL 1425 S ALAMO RD ROCKWALL, TX 75087

> GREEN KRIS 1507 S ALAMO RD ROCKWALL, TX 75087

BARRETT HOWARD & MARVALEE 1511 S ALAMO RD ROCKWALL, TX 75087

> RESIDENT 1515 S ALAMO RD ROCKWALL, TX 75087

WEDDLE TRUST JOHN C WEDDLE AND PAULETTE S WEDDLE TRUSTEES 1601 S ALAMO RD ROCKWALL, TX 75087 RESIDENT 1306 RIDGE RD ROCKWALL, TX 75087

RESIDENT 1309 RIDGE RD ROCKWALL, TX 75087

RESIDENT 1400 RIDGE RD ROCKWALL, TX 75087

RESIDENT 1405 RIDGE RD ROCKWALL, TX 75087

PADILLA OSCAR GAMALIEL AND MELISSA AZUSENA 1408 RIDGE ROAD ROCKWALL, TX 75087

> HAIRE HELENA GAIL 1425 SAW RD CHINA GROVE, NC 28023

HERBST LONNIE & AMY 1509 S ALAMO RD ROCKWALL, TX 75087

SCROGGS JUSTIN D 1512 S ALAMO RD ROCKWALL, TX 75087

RESIDENT 1516 S ALAMO RD ROCKWALL, TX 75087

RESIDENT 1603 S ALAMO RD ROCKWALL, TX 75087

RESIDENT 1605 ALAMO RD ROCKWALL, TX 75087

PITTO OSHRI 1608 SOUTH ALAMO ROAD ROCKWALL, TX 75087

CHILDS WILLIAM C & SHERYL L 1611 S ALAMO RD ROCKWALL, TX 75087

T ROCKWALL PHASE 2 LLC 16600 DALLAS PKWY SUITE 300 DALLAS, TX 75248

> HERRIN MARVIN ET UX 203 MEADOWDALE DR ROCKWALL, TX 75087

BARNETT DEVSI 205 TANYA DR ROCKWALL, TX 75087

PERRY RICHARD L 208 TANYA DR ROCKWALL, TX 75087

BREWER GLENDA O 212 TANYA DR ROCKWALL, TX 75087

PHILIP ALWIN 279 ASHWOOD LN SUNNYVALE, TX 75182

PEOPLES J P & B W JR 302 S GOLIAD SST ROCKWALL, TX 75087

BATTEN NANCY L 1606 S ALAMO RD ROCKWALL, TX 75087

WEBB BILLY AND PEGGY 1609 S ALAMO RD ROCKWALL, TX 75087

MORGAN PAUL RICHARD 1613 S ALAMO ROAD ROCKWALL, TX 75087

VANCE JASON L & DASHA 202 TANYA DR ROCKWALL, TX 75087

RICHARDSON RANDAL & BARBARA 204 TANYA DR ROCKWALL, TX 75087

KELLEY STEPHAN BRANT & VIVIANA ELIZABETH 206 TANYA DRIVE ROCKWALL, TX 75087

> BOUNDS JOY 209 TANYA DR

BOBST DANIEL W AND JENNIFER L 2701 SUNSET RIDGE SUITE 610 ROCKWALL, TX 75032

> PHILIP ALWIN 279 ASHWOOD LN SUNNYVALE, TX 75182

PEOPLES J PHILIP AND BILLY W PEOPLES JR **311 HIGHLAND DRIVE** ROCKWALL, TX 75087

MASON PATRICK AND JANEL R 1607 ALAMO RD ROCKWALL, TX 75087

> RESIDENT 1610 ALAMO ST ROCKWALL, TX 75087

T ROCKWALL APARTMENTS TX LLC 16600 DALLAS PARKWAY SUITE 300 DALLAS, TX 75248

> RESIDENT 203 TANYA DR ROCKWALL, TX 75087

DICKSON JUDITH TAYLOR & KENNETH D 205 MEADOWDALE DR ROCKWALL, TX 75087

OEHLER GREGORY M & KATHRYN A 207 TANYA DR ROCKWALL, TX 75087

> FLOYD DOROTHY RHEA 210 TANYA DR ROCKWALL, TX 75087

KAPRANTZAS VICTORIA J 2748 MIRA VISTA LN ROCKWALL, TX 75032

VILLA PEDRO E 302 BECKY I N ROCKWALL, TX 75087

RPSC ROCKWALL PROPERTIES LLC 3201 E PRESIDENT GEORGE BUSH HIGHWAY SUITE 101 RICHARDSON, TX 75082

ROCKWALL, TX 75087

ROCKWALL COMMONS LLC 341 VERACLIFF CT OVIEDO, FL 32765 BURNS LORRAINE MARIETTI 403 W WASHINGTON ST ROCKWALL, TX 75087 OPENDOOR PROPERTY TRUST I 410 N SCOTTSDALE RD STE 1600 TEMPE, AZ 85281

WADE KENNETH AND DEBBIE 4760 SECRET COVE ROCKWALL, TX 75032 LONGRUN HOLDINGS LLC SERIES B 5941 GLENDOWER LANE PLANO, TX 75093 TURCIOS MILTON NOE AND JUAN RAMON TURCIOS 7227 HILLSHIRE LANE SACHSE, TX 75048

LYLE WILLIAM M JR & ERICA 9605 ARDEN DR ROCKWALL, TX 75087 CRUSE ROBERT B JR AND MARGARET A P. O. BOX 2468 ROCKWALL, TX 75087 SLAUGHTER RICHARD E JR PO BOX 1717 ROCKWALL, TX 75087

BURKE CASEY JOE AND ANDREA GAYDEN PO BOX 2514 ROCKWALL, TX 75087

PUBLIC NOTICE

CITY OF ROCKWALL PLANNING AND ZONING DEPARTMENT PHONE: (972) 771-7745 EMAIL: PLANNING@ROCKWALL.COM

Property Owner and/or Resident of the City of Rockwall:

You are hereby notified that the City of Rockwall Planning and Zoning Commission and City Council will consider the following application:

Z2023-047: SUP for Private Tennis Court

Hold a public hearing to discuss and consider a request by Jeff Wolf of Nexcourt, Inc. on behalf of Rafael Hidalgo for the approval of a <u>Specific Use Permit (SUP)</u> for Tennis Courts (Pickleball Courts) on a 0.7940-acre parcel of land identified as Lot 3, Block B, Eagle Point Estates Addition, City of Rockwall, Rockwall County, Texas, zoned Single-Family 10 (SF-10) District, situated within the Scenic Overlay (SOV) District, addressed as 1400 Ridge Road, and take any action necessary.

For the purpose of considering the effects of such a request, the Planning and Zoning Commission will hold a public hearing on <u>*Tuesday, October 10, 2023 at 6:00 PM</u>*, and the City Council will hold a public hearing on <u>*Monday, October 16, 2023 at 6:00 PM*</u>. These hearings will be held in the City Council Chambers at City Hall, 385 S. Goliad Street.</u>

As an interested property owner, you are invited to attend these meetings. If you prefer to express your thoughts in writing please return the form to:

Bethany Ross Rockwall Planning and Zoning Dept. 385 S. Goliad Street Rockwall, TX 75087

You may also email your comments to the Planning Department at planning@rockwall.com. If you choose to email the Planning Department please include your name and address for identification purposes.

Your comments must be received by Monday, October 16, 2023 at 4:00 PM to ensure they are included in the information provided to the City Council.

Sincerely,

Ryan Miller, AICP Director of Planning & Zoning





MORE INFORMATION ON THIS CASE CAN BE FOUND AT: https://sites.google.com/site/rockwallplanning/development/development-cases

PLEASE RETURN THE BELOW FORM

Case No. Z2023-047: SUP for Private Tennis Court

Please place a check mark on the appropriate line below:

I am in favor of the request for the reasons listed below.

I am opposed to the request for the reasons listed below.

Name:

Address:

Tex. Loc. Gov. Code, Sec. 211.006 (d) If a proposed change to a regulation or boundary is protested in accordance with this subsection, the proposed change must receive, in order to take effect, the affirmative vote of at least three-fourths of all members of the governing body. The protest must be written and signed by the owners of at least 20 percent of either: (1) the area of the lots or land covered by the proposed change; or (2) the area of the lots or land immediately adjoining the area covered by the proposed change and extending 200 feet from that area.

PLEASE SEE LOCATION MAP OF SUBJECT PROPERTY ON THE BACK OF THIS NOTICE

PUBLIC NOTICE

CITY OF ROCKWALL PLANNING AND ZONING DEPARTMENT PHONE: (972) 771-7745 EMAIL: PLANNING@ROCKWALL.COM

Property Owner and/or Resident of the City of Rockwall:

You are hereby notified that the City of Rockwall Planning and Zoning Commission and City Council will consider the following application:

Z2023-047: SUP for Private Tennis Court

Hold a public hearing to discuss and consider a request by Jeff Wolf of Nexcourt, Inc. on behalf of Rafael Hidalgo for the approval of a <u>Specific Use Permit (SUP)</u> for Tennis Courts (Pickleball Courts) on a 0.7940-acre parcel of land identified as Lot 3, Block B, Eagle Point Estates Addition, City of Rockwall, Rockwall County, Texas, zoned Single-Family 10 (SF-10) District, situated within the Scenic Overlay (SOV) District, addressed as 1400 Ridge Road, and take any action necessary.

For the purpose of considering the effects of such a request, the Planning and Zoning Commission will hold a public hearing on <u>Tuesday</u>. <u>October 10, 2023 at 6:00</u> <u>PM</u>, and the City Council will hold a public hearing on <u>Monday</u>. <u>October 16, 2023 at 6:00</u> <u>PM</u>. These hearings will be held in the City Council Chambers at City Hall, 385 S. Goliad Street.

As an interested property owner, you are invited to attend these meetings. If you prefer to express your thoughts in writing please return the form to:

Bethany Ross Rockwall Planning and Zoning Dept. 385 S. Goliad Street Rockwall, TX 75087

You may also email your comments to the Planning Department at planning@rockwall.com. If you choose to email the Planning Department please include your name and address for identification purposes.

Your comments must be received by Monday. October 16, 2023 at 4:00 PM to ensure they are included in the information provided to the City Council.

Sincerely,

Ryan Miller, AICP Director of Planning & Zoning



MORE INFORMATION ON THIS CASE CAN BE FOUND AT: https://sites.google.com/site/rockwallplanning/development/development-cases

--- PLEASE RETURN THE BELOW FORM

Case No. Z2023-047: SUP for Private Tennis Court

Please place a check mark on the appropriate line below:

I am in favor of the request for the reasons listed below.

Y I am opposed to the request for the reasons listed below.

L	IGHTS + NOISE
To	O CLOSE TO OTHER HOUSES
R	ENTAL PROPERTY - NO ONE TO SUPERVISE OR COMPLAIN TO.
Name:	BILLY WEBB
Address:	1609 S. ALAMORD. 75087
	a the provide the standard shares with the subscription of the standard shares with the subscription of the standard shares must reactive in

Tex. Loc. Gov. Code, Sec. 211.006 (d) If a proposed change to a regulation or boundary is protested in accordance with this subsection, the proposed change must receive, in order to take effect, the affirmative vote of at least three-fourths of all members of the governing body. The protest must be written and signed by the owners of at least 20 percent of either: (1) the area of the lots or land covered by the proposed change; or (2) the area of the lots or land immediately adjoining the area covered by the proposed change and extending 200 feet from that area.

PLEASE SEE LOCATION MAP OF SUBJECT PROPERTY ON THE BACK OF THIS NOTICE

- - PLEASE RETURN THE BELOW FORM

Case No. Z2023-047: SUP for Private Tennis Court

Please place a check mark on the appropriate line below:

I am in favor of the request for the reasons listed below.

I am opposed to the request for the reasons listed below.

Va cause excess noise. This property neighbors na Airbnb turned the private in arap court used havermothing no Name: Address: Rochwall

Tex. Loc. Gov. Code, Sec. 211.006 (d) If a proposed change to a regulation or boundary is protested in accordance with this subsection, the proposed change must receive, in order to take effect, the affirmative vote of at least three-fourths of all members of the governing body. The protest must be written and signed by the owners of at least 20 percent of either: (1) the area of the lots or land covered by the proposed change; or (2) the area of the lots or land immediately adjoining the area covered by the proposed change and extending 200 feet from that area.

PLEASE SEE LOCATION MAP OF SUBJECT PROPERTY ON THE BACK OF THIS NOTICE

CITY OF ROCKWALL . PLANNING AND ZONING DEPARTMENT . 385 S. GOLIAD STREET . ROCKWALL, TEXAS 75087 . P: (972) 771-7745 . E: PLANNING@ROCKWALL.COM

Case No. Z2023-047: SUP for Private Tennis Court

Please place a check mark on the appropriate line below:

I am in favor of the request for the reasons listed below.

M I am opposed to the request for the reasons listed below.

hort term rental overbacks the neighborhood + vis property - the houses below; * traffic; * horoighfaire; * NOISE; * close proximity of sidential homes; * potential disruptive h alleyway this property than the luguests as advertised - major court - the game is loud : Charles + Cathy Pinnell ch Name: 1425 South Alamo Rd. Rockwall, TX Address:

Tex. Loc. Gov. Code, Sec. 211.006 (d) If a proposed change to a regulation or boundary is protested in accordance with this subsection, the proposed change must receive, in order to take effect, the affirmative vote of at least three-fourths of all members of the governing body. The protest must be written and signed by the owners of at least 20 percent of either: (1) the area of the lots or land covered by the proposed change; or (2) the area of the lots or land immediately adjoining the area covered by the proposed change and extending 200 feet from that area.

PLEASE SEE LOCATION MAP OF SUBJECT PROPERTY ON THE BACK OF THIS NOTICE

CITY OF ROCKWALL • PLANNING AND ZONING DEPARTMENT • 385 S. GOLIAD STREET • ROCKWALL, TEXAS 75087 • P: (972) 771-7745 • E: PLANNING@ROCKWALL.COM

PUBLIC NOTICE

CITY OF ROCKWALL PLANNING AND ZONING DEPARTMENT PHONE: (972) 771-7745 EMAIL: PLANNING@ROCKWALL.COM

Property Owner and/or Resident of the City of Rockwall:

You are hereby notified that the City of Rockwall Planning and Zoning Commission and City Council will consider the following application:

Z2023-047: SUP for Private Tennis Court

Hold a public hearing to discuss and consider a request by Jeff Wolf of Nexcourt, Inc. on behalf of Rafael Hidalgo for the approval of a <u>Specific Use Permit (SUP)</u> for Tennis Courts (Pickleball Courts) on a 0.7940-acre parcel of land identified as Lot 3, Block B, Eagle Point Estates Addition, City of Rockwall, Rockwall County, Texas, zoned Single-Family 10 (SF-10) District, situated within the Scenic Overlay (SOV) District, addressed as 1400 Ridge Road, and take any action necessary.

For the purpose of considering the effects of such a request, the Planning and Zoning Commission will hold a public hearing on <u>Tuesday. October 10, 2023 at 6:00</u> <u>PM</u>, and the City Council will hold a public hearing on <u>Monday. October 16, 2023 at 6:00 PM</u>. These hearings will be held in the City Council Chambers at City Hall, 385 S. Goliad Street.

As an interested property owner, you are invited to attend these meetings. If you prefer to express your thoughts in writing please return the form to:

Bethany Ross Rockwall Planning and Zoning Dept. 385 S. Goliad Street Rockwall, TX 75087

You may also email your comments to the Planning Department at planning@rockwall.com. If you choose to email the Planning Department please include your name and address for identification purposes.

Your comments must be received by Monday. October 16, 2023 at 4:00 PM to ensure they are included in the information provided to the City Council.

Sincerely,

Ryan Miller, AICP

Director of Planning & Zoning



MORE INFORMATION ON THIS CASE CAN BE FOUND AT: https://sites.google.com/site/rockwallplanning/development/development-cases

Case No. Z2023-047: SUP for Private Tennis Court

PLEASE RETURN THE RELOW FORM

Please place a check mark on the appropriate line below:

I am in favor of the request for the reasons listed below.

am opposed to the request for the reasons listed below.

w	e don't want this - lights, noise, etc.
9-9.49 BA	
Name:	Colby Purcell + Ron Puncell
Address:	Colby Purcell + Ron Pincell 211 Tanya Dr. Rockwall

Tex. Loc. Gov. Code, Sec. 211.006 (d) If a proposed change to a regulation or boundary is protested in accordance with this subsection, the proposed change must receive, in order to take effect, the affirmative vote of at least three-fourths of all members of the governing body. The protest must be written and signed by the owners of at least 20 percent of either: (1) the area of the lots or land covered by the proposed change; or (2) the area of the lots or land immediately adjoining the area covered by the proposed change and extending 200 feet from that area.

PLEASE SEE LOCATION MAP OF SUBJECT PROPERTY ON THE BACK OF THIS NOTICE

Zoning & Specific Use Permit Input Form

Case Number *

Please provide the Case Reference Number of the Zoning or Specific Use Permit (SUP) request that you are providing input on (Example: Z2019-001).

Z2023-047

Please place a check mark on the appropriate line below: *

I am in favor of the request.

I am in opposition to the request.

Please provide any additional information concerning your support or opposition to the request.

1) P&Z Development document does not indicate if tall court lighting is to be installed; which woud interfere with neighboring properties at night. 2) SUP is marked "Private" tennis court': P&Z needs to prove and publish that this is not a short term rental. Activities at Outdoor facilities at short-term rentals interfere at night with neighboring properties and degrade residential property values.

Respondent Information Please provide your information.

First Name *

Greg

Last Name *	
Oehler	
Address *	
207 Tanya Drive	
City *	
Rockwall	
State *	
Тх	
Zip Code *	
75087	
Please check all that apply: *	
✓ I live nearby the proposed Zoning or Specific Use Permit (SUP) request.	
I work nearby the proposed Zoning or Specific Use Permit (SUP) request.	
I own property nearby the proposed Zoning or Specific Use Permit (SUP) reques	st.
I own a business nearby the proposed Zoning or Specific Use Permit (SUP) requ	
Other:	

How did you hear about this Zoning or Specific Use Permit (SUP) request? *	
I received a property owner notification in the mail.	
I read about the request on the City's website.	
I saw a zoning sign on the property.	
I read about the request in the Rockwall Herald Banner.	
O My neighbors told me about the request.	
O Other:	

This content is neither created nor endorsed by Google.

Google Forms

Ross, Bethany

From:	Dosha Vance < >
Sent:	Wednesday, September 27, 2023 9:44 AM
То:	Ross, Bethany
Subject:	Z2023-047: SUP for Private Tennis Court

Hello Ms. Ross,

This email is to serve as our objection to the tennis/pickle ball court SUP application.

We oppose this permit due to noise and light pollution this would bring to the immediate neighbors, including ourselves.

Thank you for your time,

Jason & Dosha Vance

CAUTION: This email originated from outside of the organization. Do not click links or open attachments unless you recognize the sender and know the content is safe.

CAUTION: This email originated from outside of the organization. Do not click links or open attachments unless you recognize the sender and know the content is safe.

PUBLIC NOTICE

CITY OF ROCKWALL PLANNING AND ZONING DEPARTMENT PHONE: (972) 771-7745 EMAIL: PLANNING@ROCKWALL.COM

Property Owner and/or Resident of the City of Rockwall:

You are hereby notified that the City of Rockwall Planning and Zoning Commission and City Council will consider the following application:

Z2023-047: SUP for Private Tennis Court

Hold a public hearing to discuss and consider a request by Jeff Wolf of Nexcourt, Inc. on behalf of Rafael Hidalgo for the approval of a <u>Specific Use Permit (SUP)</u> for Tennis Courts (Pickleball Courts) on a 0.7940-acre parcel of land identified as Lot 3, Block B, Eagle Point Estates Addition, City of Rockwall, Rockwall County, Texas, zoned Single-Family 10 (SF-10) District, situated within the Scenic Overlay (SOV) District, addressed as 1400 Ridge Road, and take any action necessary.

For the purpose of considering the effects of such a request, the Planning and Zoning Commission will hold a public hearing on <u>Tuesday, October 10, 2023 at 6:00</u> <u>PM</u>, and the City Council will hold a public hearing on <u>Monday, October 16, 2023 at 6:00 PM</u>. These hearings will be held in the City Council Chambers at City Hall, 385 S. Goliad Street.

As an interested property owner, you are invited to attend these meetings. If you prefer to express your thoughts in writing please return the form to:

Bethany Ross Rockwall Planning and Zoning Dept. 385 S. Goliad Street Rockwall, TX 75087

You may also email your comments to the Planning Department at planning@rockwall.com. If you choose to email the Planning Department please include your name and address for identification purposes.

Your comments must be received by Monday, October 16, 2023 at 4:00 PM to ensure they are included in the information provided to the City Council.

Sincerely,

Ryan Miller, AICP Director of Planning & Zoning



MORE INFORMATION ON THIS CASE CAN BE FOUND AT: https://sites.google.com/site/rockwallplanning/development/development-cases

- - PLEASE RETURN THE BELOW FORM - - - -

Case No. Z2023-047: SUP for Private Tennis Court

Please place a check mark on the appropriate line below:

I am in favor of the request for the reasons listed below.

I am opposed to the request for the reasons listed below.

- NOIZE	POLLUTION	TO IMME	DIATE NE	GHBOGS,	INCLUDING
US					
- LIGHT	POLLUTION	FROM OVI	ERHEAD (OURT LK	SHAS
- LACK	OF SUPERV	ISOBN OF	TOURNAN	LENTS/P	KILES
Name: JAC	SON + DOST	HA VANCE			State Henry Mar
Address: 20.	2 TANYA E	R Rocku	Der TX	75087	

Tex. Loc. Gov. Code, Sec. 211.006 (d) If a proposed change to a regulation or boundary is protested in accordance with this subsection, the proposed change must receive, in order to take effect, the affirmative vote of at least three-fourths of all members of the governing body. The protest must be written and signed by the owners of at least 20 percent of either: (1) the area of the lots or land covered by the proposed change; or (2) the area of the lots or land immediately adjoining the area covered by the proposed change and extending 200 feet from that area.

PLEASE SEE LOCATION MAP OF SUBJECT PROPERTY ON THE BACK OF THIS NOTICE

Case No. Z2023-047: SUP for Private Tennis Court

Please place a check mark on the appropriate line below:

I am in favor of the request for the reasons listed below.

I am opposed to the request for the reasons listed below.

NOISE FROM COURT & SURROUNDING AREA PROXIMITY TO OTHER HOMES, INCLUDING MINE NO SUPERVISION (RENTAL PROPERTY) PLEASE NO LIGHTS! Name: JOHN + PAULETTE WEDDLE 1601 S. ALAMO RD. Address:

Tex. Loc. Gov. Code, Sec. 211.006 (d) If a proposed change to a regulation or boundary is protested in accordance with this subsection, the proposed change must receive, in order to take effect, the affirmative vote of at least three-fourths of all members of the governing body. The protest must be written and signed by the owners of at least 20 percent of either: (1) the area of the lots or land covered by the proposed change; or (2) the area of the lots or land immediately adjoining the area covered by the proposed change and extending 200 feet from that area.

PLEASE SEE LOCATION MAP OF SUBJECT PROPERTY ON THE BACK OF THIS NOTICE

CITY OF ROCKWALL . PLANNING AND ZONING DEPARTMENT . 385 S. GOLIAD STREET . ROCKWALL, TEXAS 75087 . P: (972) 771-7745 . E: PLANNING@ROCKWALL.COM

Case No. Z2023-047: SUP for Private Tennis Court

Please place a check mark on the appropriate line below:

I am in favor of the request for the reasons listed below.

X I am opposed to the request for the reasons listed below.

noise factor in a residential sinale - Semile understanding that rockwall has . That many that to hearing man pickle ball could be played into the wee hours there is not even a fence Name: some of the noise and low Address: ghty.

Tex. Loc. Gov. Code, Sec. 211.006 (d) If a proposed change to a regulation or boundary is protested in accordance with this subsection, the proposed change must receive, in order to take effect, the affirmative vote of at least three-fourths of all members of the governing body. The protest must be written and signed by the owners of at least 20 percent of either: (1) the area of the lots or land covered by the proposed change; or (2) the area of the lots or land immediately adjoining the area covered by the proposed change and extending 200 feet from that area.

PLEASE SEE LOCATION MAP OF SUBJECT PROPERTY ON THE BACK OF THIS NOTICE.

CITY OF ROCKWALL • PLANNING AND ZONING DEPARTMENT • 385 S. GOLIAD STREET • ROCKWALL, TEXAS 75087 • P: (972) 771-7745 • E: PLANNING@ROCKWALL.COM

PUBLIC NOTICE 🥰

CITY OF ROCKWALL PLANNING AND ZONING DEPARTMENT PHONE: (972) 771-7745 EMAIL: PLANNING@ROCKWALL.COM

Property Owner and/or Resident of the City of Rockwall:

You are hereby notified that the City of Rockwall Planning and Zoning Commission and City Council will consider the following application:

Z2023-047: SUP for Private Tennis Court

Hold a public hearing to discuss and consider a request by Jeff Wolf of Nexcourt, Inc. on behalf of Rafael Hidalgo for the approval of a Specific Use Permit (SUP) for Tennis Courts (Pickleball Courts) on a 0.7940-acre parcel of land identified as Lot 3, Block B, Eagle Point Estates Addition, City of Rockwall, Rockwall County, Texas, zoned Single-Family 10 (SF-10) District, situated within the Scenic Overlay (SOV) District, addressed as 1400 Ridge Road, and take any action necessary.

For the purpose of considering the effects of such a request, the Planning and Zoning Commission will hold a public hearing on Tuesday, October 10, 2023 at 6:00 PM, and the City Council will hold a public hearing on Monday. October 16, 2023 at 6:00 PM. These hearings will be held in the City Council Chambers at City Hall, 385 S. Goliad Street.

As an interested property owner, you are invited to attend these meetings. If you prefer to express your thoughts in writing please return the form to:

Bethany Ross Rockwall Planning and Zoning Dept. 385 S. Goliad Street Rockwall, TX 75087

You may also email your comments to the Planning Department at planning@rockwall.com. If you choose to email the Planning Department please include your name and address for identification purposes.

Your comments must be received by Monday, October 16, 2023 at 4:00 PM to ensure they are included in the information provided to the City Council.

Sincerely,

Ryan Miller, AICP Director of Planning & Zoning





MORE INFORMATION ON THIS CASE CAN BE FOUND AT: https://sites.google.com/site/rockwallplanning/development/development-cases

PLEASE RETURN THE BELOW FORM

Case No. Z2023-047: SUP for Private Tennis Court

Please place a check mark on the appropriate line below:

I am in favor of the request for the reasons listed below.

am opposed to the request for the reasons listed below.

Our quiet family neighborhood does not n	ul this
" varating home business," The lights noise,	, 16+ great
"varating home business," The lights noise, house activity does not fister family safety and security of our neighborhood	living, The
safety and security of our neighborhood	will be compromised
Name: Joy & biLSON D. MURPHY	
Address: 209 TANYA DR., ROCKWALL, TX.	750.87

Tex. Loc. Gov. Code, Sec. 211.006 (d) If a proposed change to a regulation or boundary is protested in accordance with this subsection, the proposed change must receive, in order to take effect, the affirmative vote of at least three-fourths of all members of the governing body. The protest must be written and signed by the owners of at least 20 percent of either: (1) the area of the lots or land covered by the proposed change; or (2) the area of the lots or land immediately adjoining the area covered by the proposed change and extending 200 feet from that area.

PLEASE SEE LOCATION MAP OF SUBJECT PROPERTY ON THE BACK OF THIS NOTICE

beep our neighborhood lise Vote NO

CITY OF ROCKWALL • PLANNING AND ZONING DEPARTMENT • 385 S. GOLIAD STREET • ROCKWALL. TEXAS 75087 • P: (972) 1/1-7745 • E: PLANNING@ROCKWALL.COM

PUBLIC NOTICE

CITY OF ROCKWALL PLANNING AND ZONING DEPARTMENT PHONE: (972) 771-7745 EMAIL: PLANNING@ROCKWALL.COM

Property Owner and/or Resident of the City of Rockwall:

You are hereby notified that the City of Rockwall Planning and Zoning Commission and City Council will consider the following application:

Z2023-047: SUP for Private Tennis Court

Hold a public hearing to discuss and consider a request by Jeff Wolf of Nexcourt, Inc. on behalf of Rafael Hidalgo for the approval of a <u>Specific Use Permit (SUP)</u> for Tennis Courts (Pickleball Courts) on a 0.7940-acre parcel of land identified as Lot 3, Block B, Eagle Point Estates Addition, City of Rockwall, Rockwall County, Texas, zoned Single-Family 10 (SF-10) District, situated within the Scenic Overlay (SOV) District, addressed as 1400 Ridge Road, and take any action necessary.

For the purpose of considering the effects of such a request, the Planning and Zoning Commission will hold a public hearing on <u>*Tuesday, October 10, 2023 at 6:00 PM,*</u> and the City Council will hold a public hearing on <u>*Monday, October 16, 2023 at 6:00 PM,*</u> These hearings will be held in the City Council Chambers at City Hall, 385 S. Goliad Street.

As an interested property owner, you are invited to attend these meetings. If you prefer to express your thoughts in writing please return the form to:

Bethany Ross Rockwall Planning and Zoning Dept. 385 S. Goliad Street Rockwall, TX 75087

You may also email your comments to the Planning Department at planning@rockwall.com. If you choose to email the Planning Department please include your name and address for identification purposes.

Your comments must be received by Monday. October 16, 2023 at 4:00 PM to ensure they are included in the information provided to the City Council.

Sincerely,

Ryan Miller, AICP

Director of Planning & Zoning



MORE INFORMATION ON THIS CASE CAN BE FOUND AT: https://sites.google.com/site/rockwallplanning/development/development-cases

---- PLEASE RETURN THE BELOW FORM

Case No. Z2023-047: SUP for Private Tennis Court

Please place a check mark on the appropriate line below:

l am in favor of the request for the reasons listed below.

I am opposed to the request for the reasons listed below.

the Specific Use Permit, as Pickleball Courts Create noise in the area. We are aware that this is an amenity in Air B+B, which we also oppose, due to the fact that wanted activ ty bing an noise, and other unwanted Name Address:

Tex. Loc. Gov. Code, Sec. 211.006 (d) If a proposed change to a regulation or boundary is protested in accordance with this subsection, the proposed change must receive, in order to take effect, the affirmative vote of at least three-fourths of all members of the governing body. The protest must be written and signed by the owners of at least 20 percent of either: (1) the area of the lots or land covered by the proposed change; or (2) the area of the lots or land immediately adjoining the area covered by the proposed change and extending 200 feet from that area.

PLEASE SEE LOCATION MAP OF SUBJECT PROPERTY ON THE BACK OF THIS NOTICE

Case No. Z2023-047: SUP for Private Tennis Court

Please place a check mark on the appropriate line below:

□ I am in favor of the request for the reasons listed below.

I am opposed to the request for the reasons listed below.

Tex. Loc. Gov. Code, Sec. 211.006 (d) If a proposed change to a regulation or boundary is protested in accordance with this subsection, the proposed change must receive, in order to take effect, the affirmative vote of at least three-fourths of all members of the governing body. The protest must be written and signed by the owners of at least 20 percent of either: (1) the area of the lots or land covered by the proposed change; or (2) the area of the lots or land immediately adjoining the area covered by the proposed change and extending 200 feet from that area.

PLEASE SEE LOCATION MAP OF SUBJECT PROPERTY ON THE BACK OF THIS NOTICE

CITY OF ROCKWALL • PLANNING AND ZONING DEPARTMENT • 385 S, GOLIAD STREET • ROCKWALL, TEXAS 75087 • P: (972) 771-7745 • E: PLANNING@ROCKWALL.COM

CITY OF ROCKWALL PLANNING AND ZONING DEPARTMENT PHONE: (972) 771-7745 EMAIL: PLANNING@ROCKWALL.COM

Property Owner and/or Resident of the City of Rockwall:

You are hereby notified that the City of Rockwall Planning and Zoning Commission and City Council will consider the following application:

Z2023-047: SUP for Private Tennis Court

Hold a public hearing to discuss and consider a request by Jeff Wolf of Nexcourt, Inc. on behalf of Rafael Hidalgo for the approval of a <u>Specific Use Permit (SUP)</u> for Tennis Courts (Pickleball Courts) on a 0.7940-acre parcel of land identified as Lot 3, Block B, Eagle Point Estates Addition, City of Rockwall, Rockwall County, Texas, zoned Single-Family 10 (SF-10) District, situated within the Scenic Overlay (SOV) District, addressed as 1400 Ridge Road, and take any action necessary.

For the purpose of considering the effects of such a request, the Planning and Zoning Commission will hold a public hearing on <u>Tuesday</u>, <u>October 10, 2023 at 6:00</u> <u>PM</u>, and the City Council will hold a public hearing on <u>Monday</u>, <u>October 16, 2023 at 6:00</u> <u>PM</u>. These hearings will be held in the City Council Chambers at City Hall, 385 S. Goliad Street.

As an interested property owner, you are invited to attend these meetings. If you prefer to express your thoughts in writing please return the form to:

Bethany Ross Rockwall Planning and Zoning Dept. 385 S. Goliad Street Rockwall, TX 75087

You may also email your comments to the Planning Department at planning@rockwall.com. If you choose to email the Planning Department please include your name and address for identification purposes.

Your comments must be received by Monday, October 16, 2023 at 4:00 PM to ensure they are included in the information provided to the City Council.

Sincerely,

Ryan Miller, AICP

Director of Planning & Zoning





--- PLEASE RETURN THE BELOW FORM ---

Case No. Z2023-047: SUP for Private Tennis Court

Please place a check mark on the appropriate line below:

I am in favor of the request for the reasons listed below.

am opposed to the request for the reasons listed below.

The	proposed court is basically right in my backyard. Too close
00	The noise will be a problem for us and our neighbors as well
as -	the noise will be a problem for us and our neighbors as well the lighting. My hope is that you will consider if you would want it in your - You could be next. This has always been a family neighbothood and Madison & Evica Lyle we would like to hep it that way.
Nam	Madison & Evica Lyle we would like to hepit that way.
Addres	1403 S. alamo Rd, Rockwall, Tx. 75087 Menteljou

Tex. Loc. Gov. Code, Sec. 211.006 (d) If a proposed change to a regulation or boundary is protested in accordance with this subsection, the proposed change must receive, in order to take effect, the affirmative vote of at least three-fourths of all members of the governing body. The protest must be written and signed by the owners of at least 20 percent of either: (1) the area of the lots or land covered by the proposed change; or (2) the area of the lots or land immediately adjoining the area covered by the proposed change and extending 200 feet from that area.

CITY OF ROCKWALL PLANNING AND ZONING DEPARTMENT PHONE: (972) 771-7745 EMAIL: PLANNING@ROCKWALL.COM

Property Owner and/or Resident of the City of Rockwall:

You are hereby notified that the City of Rockwall Planning and Zoning Commission and City Council will consider the following application:

Z2023-047: SUP for Private Tennis Court

Hold a public hearing to discuss and consider a request by Jeff Wolf of Nexcourt, Inc. on behalf of Rafael Hidalgo for the approval of a <u>Specific Use Permit (SUP)</u> for Tennis Courts (Pickleball Courts) on a 0.7940-acre parcel of land identified as Lot 3, Block B, Eagle Point Estates Addition, City of Rockwall, Rockwall County, Texas, zoned Single-Family 10 (SF-10) District, situated within the Scenic Overlay (SOV) District, addressed as 1400 Ridge Road, and take any action necessary.

For the purpose of considering the effects of such a request, the Planning and Zoning Commission will hold a public hearing on <u>Tuesday</u>, <u>October 10, 2023 at 6:00</u> <u>PM</u>, and the City Council will hold a public hearing on <u>Monday</u>, <u>October 16, 2023 at 6:00</u> <u>PM</u>. These hearings will be held in the City Council Chambers at City Hall, 385 S. Goliad Street.

As an interested property owner, you are invited to attend these meetings. If you prefer to express your thoughts in writing please return the form to:

Bethany Ross Rockwall Planning and Zoning Dept. 385 S. Goliad Street Rockwall, TX 75087

You may also email your comments to the Planning Department at planning@rockwall.com. If you choose to email the Planning Department please include your name and address for identification purposes.

Your comments must be received by Monday, October 16, 2023 at 4:00 PM to ensure they are included in the information provided to the City Council.

Sincerely,

Ryan Miller, AICP

Director of Planning & Zoning





--- PLEASE RETURN THE BELOW FORM ---

Case No. Z2023-047: SUP for Private Tennis Court

Please place a check mark on the appropriate line below:

I am in favor of the request for the reasons listed below.

am opposed to the request for the reasons listed below.

The	proposed court is basically right in my backyard. Too close
00	The noise will be a problem for us and our neighbors as well
as -	the noise will be a problem for us and our neighbors as well the lighting. My hope is that you will consider if you would want it in your - You could be next. This has always been a family neighbothood and Madison & Evica Lyle we would like to hep it that way.
Nam	Madison & Evica Lyle we would like to hepit that way.
Addres	1403 S. alamo Rd, Rockwall, Tx. 75087 Menteljou

Tex. Loc. Gov. Code, Sec. 211.006 (d) If a proposed change to a regulation or boundary is protested in accordance with this subsection, the proposed change must receive, in order to take effect, the affirmative vote of at least three-fourths of all members of the governing body. The protest must be written and signed by the owners of at least 20 percent of either: (1) the area of the lots or land covered by the proposed change; or (2) the area of the lots or land immediately adjoining the area covered by the proposed change and extending 200 feet from that area.

CITY OF ROCKWALL PLANNING AND ZONING DEPARTMENT PHONE: (972) 771-7745 EMAIL: PLANNING@ROCKWALL.COM

Property Owner and/or Resident of the City of Rockwall:

You are hereby notified that the City of Rockwall Planning and Zoning Commission and City Council will consider the following application:

Z2023-047: SUP for Private Tennis Court

Hold a public hearing to discuss and consider a request by Jeff Wolf of Nexcourt, Inc. on behalf of Rafael Hidalgo for the approval of a <u>Specific Use Permit (SUP)</u> for Tennis Courts (Pickleball Courts) on a 0.7940-acre parcel of land identified as Lot 3, Block B, Eagle Point Estates Addition, City of Rockwall, Rockwall County, Texas, zoned Single-Family 10 (SF-10) District, situated within the Scenic Overlay (SOV) District, addressed as 1400 Ridge Road, and take any action necessary.

For the purpose of considering the effects of such a request, the Planning and Zoning Commission will hold a public hearing on <u>Tuesday</u>. October 10, 2023 at 6:00 <u>PM</u>, and the City Council will hold a public hearing on <u>Monday</u>. October 16, 2023 at 6:00 PM. These hearings will be held in the City Council Chambers at City Hall, 385 S. Goliad Street.

As an interested property owner, you are invited to attend these meetings. If you prefer to express your thoughts in writing please return the form to:

Bethany Ross Rockwall Planning and Zoning Dept. 385 S. Goliad Street Rockwall, TX 75087

You may also email your comments to the Planning Department at planning@rockwall.com. If you choose to email the Planning Department please include your name and address for identification purposes.

Your comments must be received by Monday, October 16, 2023 at 4:00 PM to ensure they are included in the information provided to the City Council.

Sincerely,

Ryan Miller, AICP Director of Planning & Zoning



MORE INFORMATION ON THIS CASE CAN BE FOUND AT: https://sites.google.com/site/rockwallplanning/development-cases

Case No. Z2023-047: SUP for Private Tennis Court

PLEASE RETURN THE BELOW FORM

Please place a check mark on the appropriate line below:

I am in favor of the request for the reasons listed below.

X am opposed to the request for the reasons listed below.

IFN	he house inquestion is wanting to build a Richelo Boll court and tarn the
	into a B+Bor an air B+B We are firmly against it. Our over has
	ady voted against the assiming property being Re-Zoned fa Business
	King a protit. How ould bring in undesirable Party People. Dollas does the keit.
	Marvin + Myllis Herrin
	203 Meadowdole Drive

Tex. Loc. Gov. Code, Sec. 211.006 (d) If a proposed change to a regulation or boundary is protested in accordance with this subsection, the proposed change must receive, in order to take effect, the affirmative vote of at least three-fourths of all members of the governing body. The protest must be written and signed by the owners of at least 20 percent of either: (1) the area of the lots or land covered by the proposed change; or (2) the area of the lots or land immediately adjoining the area covered by the proposed change and extending 200 feet from that area.

September 22,2023

Mr. Derek Deckard, Chairman and Members Planning & Zoning Commission c/o Mr. Ryan Miller, AICP, Director of Planning 385 South Goliad Rockwall, Texas

RE: 1400 Ridge Road, Rockwall, Texas

Dear Mr. Deckard, Commission Members and Mr. Miller:

My husband and I will be out of town and unable to attend the Oct 10th meeting and the November 16th City Council meeting therefore we are sending this letter with our concerns. Our home is located at 1404 Ridge Rd., and we are one residential property away from **1400 Ridge Rd**. We were recently contacted by a neighbor concerning this property and two issues. The first issue is the construction of a pickle ball court at 1400 Ridge Rd. and the second issue (same property) becoming a short-term rental (similar to an Airbnb or Bed and Breakfast).

I realize the purpose of this meeting is to focus on the construction of the pickle ball court; however, we cannot fail to mention the potential future use in order to make a realistic judgement on the current issue before the commission. The short-term rental property will have a dramatic impact on how the pickle ball court will be operated. This court will not be used like a <u>single family-owned residential property</u>, it will be used commercially as a business asset. There will be an onslaught of strangers, people we know nothing about - basically tourists. Our concerns are as follows:

- The court will increase noise in our neighborhood as pickle ball is a much louder sport than tennis. This is going to destroy the serenity of our property and our neighbors.
- The footprint for the pickle ball court is adjacent to a large garage (barn type) building on the property. Both the garage and court could possibly be used for a live entertainment area. There are no guarantees once constructed that it will be used as a pickle ball court.
- The construction will be an eye sore.
- Lighting for the court will be invasive for a residential area.
- The value of our home and our neighbor's home will be at risk. No one wants to live next to a pickle ball court and possibly a party house.

Who is going to oversee its use once the construction is complete? The answer is no one. Once the structure is complete there will be no accountability. If the owner did not obtain the required permit prior to construction, then the track record for responsible ownership is not starting off well!

Per an earlier discussion with Mr. Ryan Miller, he stated that Rockwall does not have any ordinances or restrictions in place for short term rentals in Rockwall. But you do have the designation "Bed and Breakfast" which is either not permitted or limited by a Specific Use Permit in residential areas. In fact, the abbreviation for Airbnb stands for air mattress bed and breakfast. With all the bad publicity about short term rentals in Dallas, the real question is do we want this in Rockwall for our neighborhoods?

Our neighborhood has well maintained properties, we have paid property taxes and some of us have paid business taxes for decades. Please consider the detrimental effect this pickle ball court and the short-term rental is bringing to our homes in this neighborhood. The renters that rent this 5000 plus square foot home are going to have the finances to not be concerned about losing a huge deposit due to damages to this house or property and they certainly are not going to be concerned about how this impacts our neighborhood. I guarantee you this will turn into a party house and ruin our neighborhood.

Sincerely,

Mr. and Mrs. Michael and Rella Rogers

September 22,2023

Mr. Derek Deckard, Chairman and Members Planning & Zoning Commission c/o Mr. Ryan Miller, AICP, Director of Planning 385 South Goliad Rockwall, Texas

RE: 1400 Ridge Road, Rockwall, Texas

Dear Mr. Deckard, Commission Members and Mr. Miller:

My husband and I will be out of town and unable to attend the Oct 10th meeting and the November 16th City Council meeting therefore we are sending this letter with our concerns. Our home is located at 1404 Ridge Rd., and we are one residential property away from 1400 Ridge Rd. We were recently contacted by a neighbor concerning this property and two issues. The first issue is the construction of a pickle ball court at 1400 Ridge Rd. and the second issue (same property) becoming a short-term rental (similar to an Airbnb or Bed and Breakfast).

I realize the purpose of this meeting is to focus on the construction of the pickle ball court; however, we cannot fail to mention the potential future use in order to make a realistic judgement on the current issue before the commission. The short-term rental property will have a dramatic impact on how the pickle ball court will be operated. This court will not be used like a <u>single family-owned residential property</u>, it will be used commercially as a business asset. There will be an onslaught of strangers, people we know nothing about - basically tourists. Our concerns are as follows:

 The court will increase noise in our neighborhood as pickle ball is a much louder sport than tennis. This is going to destroy the serenity of our property and our neighbors.

- The footprint for the pickle ball court is adjacent to a large garage (barn type) building on the property. Both the garage and court could possibly be used for a live entertainment area. There are no guarantees once constructed that it will be used as a pickle ball court.
- The construction will be an eye sore.
- Lighting for the court will be invasive for a residential area.
- The value of our home and our neighbor's home will be at risk. No one wants to live next to a pickle ball court and possibly a party house.

Who is going to oversee its use once the construction is complete? The answer is no one. Once the structure is complete there will be no accountability. If the owner did not obtain the required permit prior to construction, then the track record for responsible ownership is not starting off well!

Per an earlier discussion with Mr. Ryan Miller, he stated that Rockwall does not have any ordinances or restrictions in place for short term rentals in Rockwall. But you do have the designation "Bed and Breakfast" which is either not permitted or limited by a Specific Use Permit in residential areas. In fact, the abbreviation for Airbnb stands for air mattress bed and breakfast. With all the bad publicity about short term rentals in Dallas, the real question is do we want this in Rockwall for our neighborhoods?

Our neighborhood has well maintained properties, we have paid property taxes and some of us have paid business taxes for decades. Please consider the detrimental effect this pickle ball court and the short-term rental is bringing to our homes in this neighborhood. The renters that rent this 5000 plus square foot home are going to have the finances to not be concerned about losing a huge deposit due to damages to this house or property and they certainly are not going to be concerned about how this impacts our neighborhood. I guarantee you this will turn into a party house and ruin our neighborhood. Sincerely,

-

а.

Mr. and Mrs. Michael and Rella Rogers 1404 RIDGE RD. RockwALL, TX. 75087

CITY OF ROCKWALL PLANNING AND ZONING DEPARTMENT PHONE: (972) 771-7745 EMAIL: PLANNING@ROCKWALL.COM

Property Owner and/or Resident of the City of Rockwall:

You are hereby notified that the City of Rockwall Planning and Zoning Commission and City Council will consider the following application:

Z2023-047: SUP for Private Tennis Court

Hold a public hearing to discuss and consider a request by Jeff Wolf of Nexcourt, Inc. on behalf of Rafael Hidalgo for the approval of a <u>Specific Use Permit (SUP)</u> for Tennis Courts (Pickleball Courts) on a 0.7940-acre parcel of land identified as Lot 3, Block B, Eagle Point Estates Addition, City of Rockwall, Rockwall County, Texas, zoned Single-Family 10 (SF-10) District, situated within the Scenic Overlay (SOV) District, addressed as 1400 Ridge Road, and take any action necessary.

For the purpose of considering the effects of such a request, the Planning and Zoning Commission will hold a public hearing on <u>Tuesday</u>. October 10, 2023 at 6:00 PM, and the City Council will hold a public hearing on <u>Monday</u>, October 16, 2023 at 6:00 PM. These hearings will be held in the City Council Chambers at City Hall, 385 S. Goliad Street.

As an interested property owner, you are invited to attend these meetings. If you prefer to express your thoughts in writing please return the form to:

Bethany Ross Rockwall Planning and Zoning Dept. 385 S. Goliad Street Rockwall, TX 75087

You may also email your comments to the Planning Department at planning@rockwall.com. If you choose to email the Planning Department please include your name and address for identification purposes.

Your comments must be received by Monday, October 16, 2023 at 4:00 PM to ensure they are included in the information provided to the City Council.

Sincerely,

Ryan Miller, AICP Director of Planning & Zoning



MORE INFORMATION ON THIS CASE CAN BE FOUND AT: https://sites.google.com/site/rockwallplanning/development/development-cases

- - - PLEASE RETURN THE BELOW FORM - -

Case No. Z2023-047: SUP for Private Tennis Court

Please place a check mark on the appropriate line below:

I am in favor of the request for the reasons listed below.

am opp	osed to the request for the reasons listed below.
	Loud noise, bright lights, neighbor hood dis ruption,
	Loud noise bright lights, neighbor hood dis ruption, neighbor hood safety, there will be absolutely no
	accoutability from the city after this pickle ball
	court is bhilt (SEE ATTACHEDLETTER)
Name:	Mike ? Rella Rogers
Address:	1404 Ridge Rd., Rockwall TX 75087

Tex. Loc. Gov. Code, Sec. 211.006 (d) If a proposed change to a regulation or boundary is protested in accordance with this subsection, the proposed change must receive, in order to take effect, the affirmative vote of at least three-fourths of all members of the governing body. The protest must be written and signed by the owners of at least 20 percent of either: (1) the area of the lots or land covered by the proposed change; or (2) the area of the lots or land immediately adjoining the area covered by the proposed change and extending 200 feet from that area.

September 22,2023

Mr. Derek Deckard, Chairman and Members Planning & Zoning Commission c/o Mr. Ryan Miller, AICP, Director of Planning 385 South Goliad Rockwall, Texas

RE: 1400 Ridge Road, Rockwall, Texas

Dear Mr. Deckard, Commission Members and Mr. Miller:

My husband and I will be out of town and unable to attend the Oct 10th meeting and the November 16th City Council meeting therefore we are sending this letter with our concerns. Our home is located at 1404 Ridge Rd., and we are one residential property away from **1400 Ridge Rd**. We were recently contacted by a neighbor concerning this property and two issues. The first issue is the construction of a pickle ball court at 1400 Ridge Rd. and the second issue (same property) becoming a short-term rental (similar to an Airbnb or Bed and Breakfast).

I realize the purpose of this meeting is to focus on the construction of the pickle ball court; however, we cannot fail to mention the potential future use in order to make a realistic judgement on the current issue before the commission. The short-term rental property will have a dramatic impact on how the pickle ball court will be operated. This court will not be used like a <u>single family-owned residential property</u>, it will be used commercially as a business asset. There will be an onslaught of strangers, people we know nothing about - basically tourists. Our concerns are as follows:

- The court will increase noise in our neighborhood as pickle ball is a much louder sport than tennis. This is going to destroy the serenity of our property and our neighbors.
- The footprint for the pickle ball court is adjacent to a large garage (barn type) building on the property. Both the garage and court could possibly be used for a live entertainment area. There are no guarantees once constructed that it will be used as a pickle ball court.
- The construction will be an eye sore.
- Lighting for the court will be invasive for a residential area.
- The value of our home and our neighbor's home will be at risk. No one wants to live next to a pickle ball court and possibly a party house.

Who is going to oversee its use once the construction is complete? The answer is no one. Once the structure is complete there will be no accountability. If the owner did not obtain the required permit prior to construction, then the track record for responsible ownership is not starting off well!

Per an earlier discussion with Mr. Ryan Miller, he stated that Rockwall does not have any ordinances or restrictions in place for short term rentals in Rockwall. But you do have the designation "Bed and Breakfast" which is either not permitted or limited by a Specific Use Permit in residential areas. In fact, the abbreviation for Airbnb stands for air mattress bed and breakfast. With all the bad publicity about short term rentals in Dallas, the real question is do we want this in Rockwall for our neighborhoods?

Our neighborhood has well maintained properties, we have paid property taxes and some of us have paid business taxes for decades. Please consider the detrimental effect this pickle ball court and the short-term rental is bringing to our homes in this neighborhood. The renters that rent this 5000 plus square foot home are going to have the finances to not be concerned about losing a huge deposit due to damages to this house or property and they certainly are not going to be concerned about how this impacts our neighborhood. I guarantee you this will turn into a party house and ruin our neighborhood.

Sincerely, Mile Rosen Mis. Rella Rogers

Mr. and Mrs. Michael and Rella Rogers 1404 Ridge Road Rockwall, Texas 75087

Case No. Z2023-047: SUP for Private Tennis Court

Please place a check mark on the appropriate line below:

I am in favor of the request for the reasons listed below.

I am opposed to the request for the reasons listed below.

moises & voices that will accompany tion the music Ina noner energene & mota Name: Address:

Tex. Loc. Gov. Code, Sec. 211.006 (d) if a proposed change to a regulation or boundary is protested in accordance with this subsection, the proposed change must receive, in order to take effect, the affirmative vote of at least three-fourths of all members of the governing body. The protest must be written and signed by the owners of at least 20 percent of either. (1) the area of the lots or land covered by the proposed change; or (2) the area of the lots or land immediately adjoining the area covered by the proposed change and extending 200 feet from that area.

PLEASE SEE LOCATION MAP OF SUBJECT PROPERTY ON THE BACK OF THIS NOTICE

CITY OF ROCKWALL • PLANNING AND ZONING DEPARTMENT • 385 S. GOLIAD STREET • ROCKWALL, TEXAS 75087 • P: (972) 771-7745 • E: PLANNING@ROCKWALL.COM

CITY OF ROCKWALL PLANNING AND ZONING DEPARTMENT PHONE: (972) 771-7745 EMAIL: PLANNING@ROCKWALL.COM

Property Owner and/or Resident of the City of Rockwall:

You are hereby notified that the City of Rockwall Planning and Zoning Commission and City Council will consider the following application:

Z2023-047: SUP for Private Tennis Court

Hold a public hearing to discuss and consider a request by Jeff Wolf of Nexcourt, Inc. on behalf of Rafael Hidalgo for the approval of a <u>Specific Use Permit (SUP)</u> for Tennis Courts (Pickleball Courts) on a 0.7940-acre parcel of land identified as Lot 3, Block B, Eagle Point Estates Addition, City of Rockwall, Rockwall County, Texas, zoned Single-Family 10 (SF-10) District, situated within the Scenic Overlay (SOV) District, addressed as 1400 Ridge Road, and take any action necessary.

For the purpose of considering the effects of such a request, the Planning and Zoning Commission will hold a public hearing on <u>*Tuesday, October 10, 2023 at 6:00 PM</u>*. These hearings will be held in the City Council Chambers at City Hall, 385 S. Goliad Street.</u>

As an interested property owner, you are invited to attend these meetings. If you prefer to express your thoughts in writing please return the form to:

Bethany Ross Rockwall Planning and Zoning Dept. 385 S. Goliad Street Rockwall, TX 75087

You may also email your comments to the Planning Department at planning@rockwall.com. If you choose to email the Planning Department please include your name and address for identification purposes.

Your comments must be received by Monday, October 16, 2023 at 4:00 PM to ensure they are included in the information provided to the City Council.

Sincerely,

Ryan Miller, AICP

Director of Planning & Zoning



MORE INFORMATION ON THIS CASE CAN BE FOUND AT: https://sites.google.com/site/rockwallplanning/development/development-cases

----- PLEASE RETURN THE BELOW FORM -

Case No. Z2023-047: SUP for Private Tennis Court

Please place a check mark on the appropriate line below:

I am in favor of the request for the reasons listed below.

am opposed to the request for the reasons listed below.

Name:	RICHARD SLAUGHTER
Address:	1515 5 ALAMORD

Tex. Loc. Gov. Code, Sec. 211.006 (d) If a proposed change to a regulation or boundary is protested in accordance with this subsection, the proposed change must receive, in order to take effect, the affirmative vote of at least three-fourths of all members of the governing body. The protest must be written and signed by the owners of at least 20 percent of either: (1) the area of the lots or land covered by the proposed change; or (2) the area of the lots or land immediately adjoining the area covered by the proposed change and extending 200 feet from that area.

CITY OF ROCKWALL PLANNING AND ZONING DEPARTMENT PHONE: (972) 771-7745 EMAIL: PLANNING@ROCKWALL.COM

Property Owner and/or Resident of the City of Rockwall:

You are hereby notified that the City of Rockwall Planning and Zoning Commission and City Council will consider the following application:

Z2023-047: SUP for Private Tennis Court

Hold a public hearing to discuss and consider a request by Jeff Wolf of Nexcourt, Inc. on behalf of Rafael Hidalgo for the approval of a <u>Specific Use Permit (SUP)</u> for Tennis Courts (Pickleball Courts) on a 0.7940-acre parcel of land identified as Lot 3, Block B, Eagle Point Estates Addition, City of Rockwall, Rockwall County, Texas, zoned Single-Family 10 (SF-10) District, situated within the Scenic Overlay (SOV) District, addressed as 1400 Ridge Road, and take any action necessary.

For the purpose of considering the effects of such a request, the Planning and Zoning Commission will hold a public hearing on <u>Tuesday</u>. October 10, 2023 at 6:00 <u>PM</u>, and the City Council will hold a public hearing on <u>Monday</u>. October 16, 2023 at 6:00 PM. These hearings will be held in the City Council Chambers at City Hall, 385 S. Goliad Street.

As an interested property owner, you are invited to attend these meetings. If you prefer to express your thoughts in writing please return the form to:

Bethany Ross Rockwall Planning and Zoning Dept. 385 S. Goliad Street Rockwall, TX 75087

You may also email your comments to the Planning Department at planning@rockwall.com. If you choose to email the Planning Department please include your name and address for identification purposes.

Your comments must be received by Monday, October 16, 2023 at 4:00 PM to ensure they are included in the information provided to the City Council.

Sincerely,

Ryan Miller, AICP Director of Planning & Zoning



MORE INFORMATION ON THIS CASE CAN BE FOUND AT: https://sites.google.com/site/rockwallplanning/development/development-cases

- - PLEASE RETURN THE BELOW FORM

Case No. Z2023-047: SUP for Private Tennis Court

Please place a check mark on the appropriate line below:

I am in favor of the request for the reasons listed below.

I am opposed to the request for the reasons listed below.

. /	No control + Monitoring of Property -No onner onsite Noise level
1834	Noise level
	lucation to other passes in the neighborhood
Name:	Thra Green + Julia Mckinney 1518 S. Alamo Li Rocknall , TR 75087
Address:	1518 S. Alamo Rd Rocknall , TX 75087

Tex. Loc. Gov. Code, Sec. 211.006 (d) If a proposed change to a regulation or boundary is protested in accordance with this subsection, the proposed change must receive, in order to take effect, the affirmative vote of at least three-fourths of all members of the governing body. The protest must be written and signed by the owners of at least 20 percent of either: (1) the area of the lots or land covered by the proposed change; or (2) the area of the lots or land immediately adjoining the area covered by the proposed change and extending 200 feet from that area.

CITY OF ROCKWALL PLANNING AND ZONING DEPARTMENT PHONE: (972) 771-7745 EMAIL: PLANNING@ROCKWALL.COM

Property Owner and/or Resident of the City of Rockwall:

You are hereby notified that the City of Rockwall Planning and Zoning Commission and City Council will consider the following application:

Z2023-047: SUP for Private Tennis Court

Hold a public hearing to discuss and consider a request by Jeff Wolf of Nexcourt, Inc. on behalf of Rafael Hidalgo for the approval of a <u>Specific Use Permit (SUP)</u> for Tennis Courts (Pickleball Courts) on a 0.7940-acre parcel of land identified as Lot 3, Block B, Eagle Point Estates Addition, City of Rockwall, Rockwall County, Texas, zoned Single-Family 10 (SF-10) District, situated within the Scenic Overlay (SOV) District, addressed as 1400 Ridge Road, and take any action necessary.

For the purpose of considering the effects of such a request, the Planning and Zoning Commission will hold a public hearing on <u>Tuesday</u>. October 10, 2023 at 6:00 <u>PM</u>, and the City Council will hold a public hearing on <u>Monday</u>. October 16, 2023 at 6:00 PM. These hearings will be held in the City Council Chambers at City Hall, 385 S. Goliad Street.

As an interested property owner, you are invited to attend these meetings. If you prefer to express your thoughts in writing please return the form to:

Bethany Ross Rockwall Planning and Zoning Dept. 385 S. Goliad Street Rockwall, TX 75087

You may also email your comments to the Planning Department at planning@rockwall.com. If you choose to email the Planning Department please include your name and address for identification purposes.

Your comments must be received by Monday, October 16, 2023 at 4:00 PM to ensure they are included in the information provided to the City Council.

Sincerely,

()

Ryan Miller, AICP

Director of Planning & Zoning

MORE INFORMATION ON THIS CASE CAN BE FOUND AT: https://sites.google.com/site/rockwallplanning/development/development-cases

Case No. Z2023-047: SUP for Private Tennis Court

Please place a check mark on the appropriate line below:

PLEASE RETURN THE BELOW FORM

I am in favor of the request for the reasons listed below.

I am opposed to the request for the reasons listed below.

1.) Lighting at the facility will disturb local residents during night time. 2.) Noise at late hours will disturb hearby residents and encourage unruly guests 3.) Low proposed per-unit/per-person rent will encourage unruly/disrespectful guests and potential drug and gang activity.

VIVI : SteVe Kelley 206 TANYA DRIVE ROCKWALL, TK. 75089

Name: 4) Safety Issue: tennis balls hit out of the facility poseq personal Address: and property hazard to nearby properties and persons.

Tex. Loc. Gov. Code, Sec. 211.006 (d) If a proposed change to a regulation or boundary is protested in accordance with this subsection, the proposed change must receive, in order to take effect, the affirmative vote of at least three-fourths of all members of the governing body. The protest must be written and signed by the owners of at least 20 percent of either: (1) the area of the lots or land covered by the proposed change; or (2) the area of the lots or land immediately adjoining the area covered by the proposed change and extending 200 feet from that area.



CITY OF ROCKWALL PLANNING AND ZONING DEPARTMENT PHONE: (972) 771-7745 EMAIL: PLANNING@ROCKWALL.COM

Property Owner and/or Resident of the City of Rockwall:

You are hereby notified that the City of Rockwall Planning and Zoning Commission and City Council will consider the following application:

Z2023-047: SUP for Private Tennis Court

Hold a public hearing to discuss and consider a request by Jeff Wolf of Nexcourt, Inc. on behalf of Rafael Hidalgo for the approval of a <u>Specific Use Permit (SUP)</u> for Tennis Courts (Pickleball Courts) on a 0.7940-acre parcel of land identified as Lot 3, Block B, Eagle Point Estates Addition, City of Rockwall, Rockwall County, Texas, zoned Single-Family 10 (SF-10) District, situated within the Scenic Overlay (SOV) District, addressed as 1400 Ridge Road, and take any action necessary.

For the purpose of considering the effects of such a request, the Planning and Zoning Commission will hold a public hearing on <u>Tuesday, October 10, 2023 at 6:00</u> <u>PM</u>, and the City Council will hold a public hearing on <u>Monday, October 16, 2023 at 6:00 PM</u>. These hearings will be held in the City Council Chambers at City Hall, 385 S. Goliad Street.

As an interested property owner, you are invited to attend these meetings. If you prefer to express your thoughts in writing please return the form to:

Bethany Ross Rockwall Planning and Zoning Dept. 385 S. Goliad Street Rockwall, TX 75087

You may also email your comments to the Planning Department at planning@rockwall.com. If you choose to email the Planning Department please include your name and address for identification purposes.

Your comments must be received by Monday, October 16, 2023 at 4:00 PM to ensure they are included in the information provided to the City Council.

Sincerely,

Ryan Miller, AICP Director of Planning & Zoning



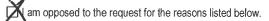
MORE INFORMATION ON THIS CASE CAN BE FOUND AT: https://sites.google.com/site/rockwallplanning/development/development-cases

Case No. Z2023-047: SUP for Private Tennis Court

PLEASE RETURN THE BELOW FORM

Please place a check mark on the appropriate line below:

I am in favor of the request for the reasons listed below.



NOISANCE CASSED BY TAK, BRUTT LIGHTS AT DIGHT
NOSE DISTORBANCE IN GENERAL BUT ESPECIPLY AT NILLAT
NO CONTROL GOVERNAPLE OF USE OF FACILITIES
INCREASED AUTO + FOOT TRAFFIC, UNKNOWNS
Name: WILLAM C CHILDS
Address: 1611 5 ALAMO, ROCKWALL, TX 75087

Tex. Loc. Gov. Code, Sec. 211.006 (d) If a proposed change to a regulation or boundary is protested in accordance with this subsection, the proposed change must receive, in order to take effect, the affirmative vote of at least three-fourths of all members of the governing body. The protest must be written and signed by the owners of at least 20 percent of either: (1) the area of the lots or land covered by the proposed change; or (2) the area of the lots or land immediately adjoining the area covered by the proposed change and extending 200 feet from that area.

Weekly menu MON RON MAXINE MASON 214-172-9610 TUE KACY + ANDREA BURKE 214-914-7174 WED RELLA + MIKE ROCERS 972-467-1015 MAQISON YERICA LYLE M-972-965-9065 E-972-965-9064 FRI SAT SUN

Rockwall, Texas

Z2023 - 047

Opposition to Special Use Permit (SUP) for Tennis and/or Pickle Ball Court

Resident Names: oson MICHTOP. lle INal R

1601 5. ALAMO RD. 1601 S. ALAMO RD. 1404 RIDGE RD. (BY PROXY) 1404 RIDGE RD. (BY PROXY) S. ALAMO RD. (BY PROXY) 1603 S. ALAMO RD. (BY PROXY) 1603 1425 5, Alama Rd 1425 Touth alamo Kood landa 202 202 alle Alamo Dd. S. 1515 1555 5 ALAMORd (LAMD RD 4mox ano TAMO Rd 19 507 1509 G- Alamo

* SIGNATURES BY PROXY EITHER HAVE TEXTS OR EMAILS SENDING THEIR SIGNATURES, AVAILABLE UPON REQUEST.

Rockwall, Texas

Z2023 - 047

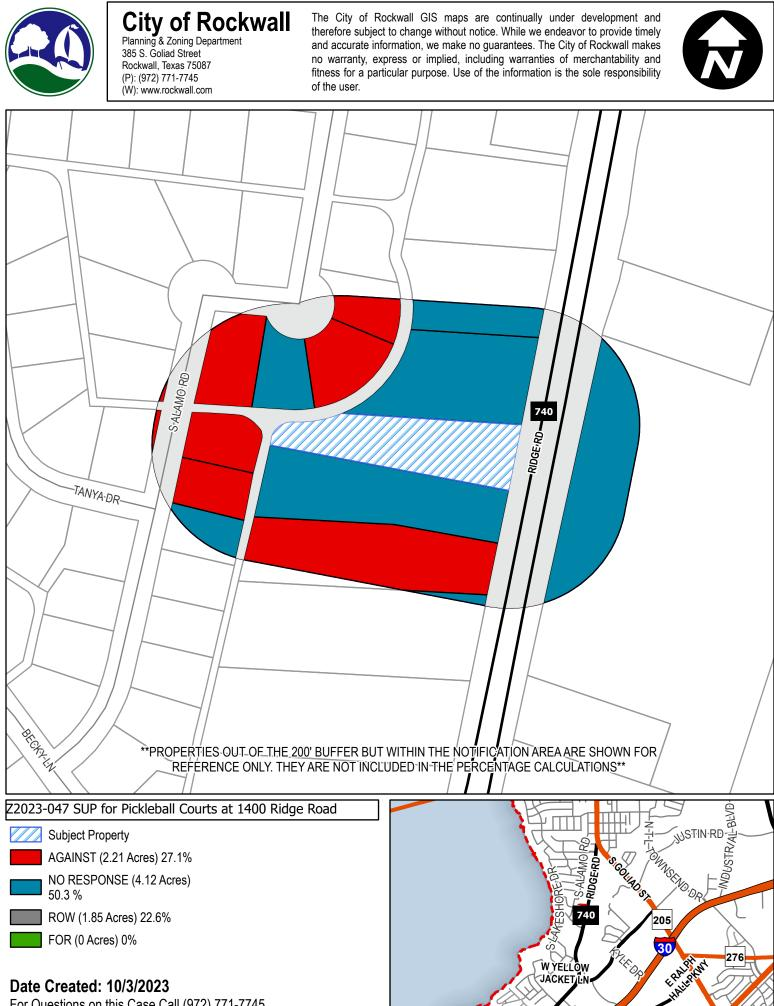
Opposition to Special Use Permit (SUP) for Tennis and/or Pickle Ball Court

. .

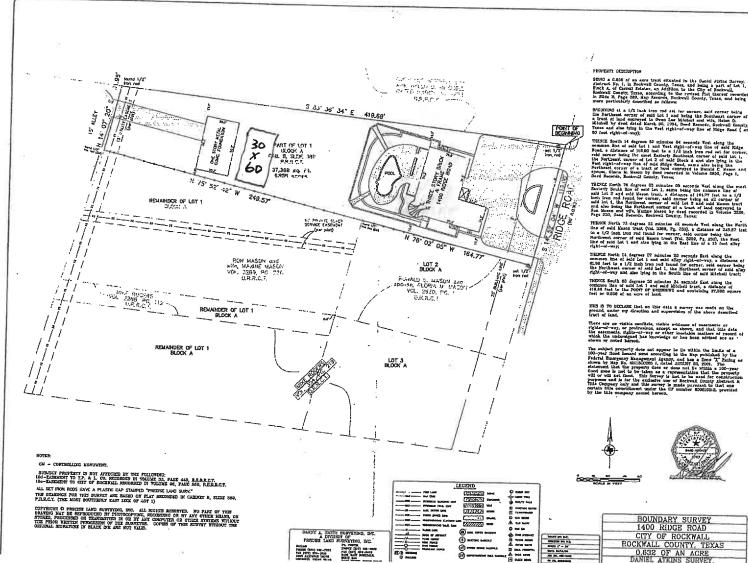
Resident Names: Emily Balli tal JUDY DICKSON Ri REN D. Herren ren BARRETT JARD arky reiniego 0 ς

1514 & Alamo Rd.
15145 Alamo Rd.
1914 SALAMO RA
205 MEADOWDALE DR.
203 Meadowolab Drive
203 Meadowdale Drive
1511 S. Alamo Rol
1511 S. ALAMO ROAD
1423. 5. Alsmao Rd.
1423. 5. Alsmoo Rd.
1423. 5. Alsmoo Rd. 1570 S Alorno 1510 S Alorno
1423. 5. Alsman Rd. 1570 5 Alorno

.



For Questions on this Case Call (972) 771-7745



For the ADDARD DATE of the ADDARD STREET ADDARD DATE ADDARD A nded

BrickWinG at a 1/2 isch iron rod set ier corter, ha ibn Ferikessk corter of said loi i and being the Sc a trad of land correged to Owno Lee Mitchell and v Nichell by ford data Karch 30, 1232, Daed Record Tease and also tring in the Vest right-of-way line

degroom 52 minutes Od seconds Ki said Lot 1 and Yesl right-of-way L of 115.00 feel to a 1/2 inch iren a the most Easterly Southeast core

TENCE period bedrauft toward, takan Easterly South Has of seed let 1, same being the common kin and let 2, and the seed let 1, same being the common kin and let 1, the first seed let 1, a finance of the first and let 1, the Nethersk corner of and (in f hash of the main have being the Nethersk corner of a next of land corre Res Manna and with Millis Masset by deed recorded in Value Per 200, David Merecke, Raccard Costry, Tarax a a 1/3 volume 3750

The transmission process process located to the process of the state of the transmission of the transmiss

THE IS TO DECLARE that an this date a survey was made on the ground, under my direction and supervision of the above described iract of land,

There are no visible conflicts, visible ordinance of same parts or righter-d-way, or problemings, succept as shown, and that this deta the same maint, righter-d-way or other households mainter of record which the undersigned has knowledge or has been sidered as so shown or noted bareon.



 Ander Y Inc.
 Contract sector
 Transmission
 Contract sector
 Contract sector BOUNDARY SURVEY 1400 RIDGE ROAD CITY OF ROCKWALL ROCKWALL COUNTY, TEXAS 0.632 OF AN ACRE DAMIEL ATKINS SURVEY, AUSTRACT NO. Teachy prints and management of the set and a set of the set of th -----

õ

RuggedGrade



The Top Rated NextGen Series Gets Better! The NextGen III Series has 140+ Lumens per Watt, bigger VP driver and is DLC 5.1 Premium Rated! New pop open Compartment for fast access and optional easy twist in Motion Sensor that can be programmed by a remote.



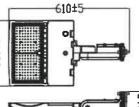
DM

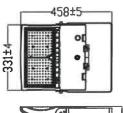
AM

A&D

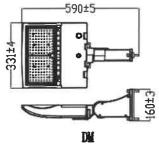


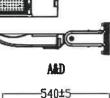
DIMENSIONS

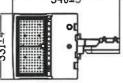




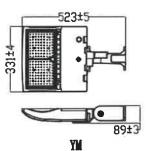








89±3 AM



P/N: RGL-NEXTGEN3-150JT3A1-abcdef

Note:

AST= Rugged Grade Lighting NEXTGEN 3= Product series, LED Shoebox Light 150= Rating Power

J= LED manufacturer, Bridgelux

T3= Diffuser light angle type, TYPE III

A1= Version number

"a" can be any two letters to represent lamp colors;

"b" can be "AM", "DM", "YM","A&D"or "FM" to represent Mounting Means;

"c" can be "DMS1", "DMS2", "DPS1", "DPS2, "DP" for DC Sensor type or blank for no sensor provided;

"d" can be "10SP" or "20SP" for Surge-Protective Device type provided or blank for no Surge-Protective Device provided;

"e" can be any numbers to represent CCT;

"f" can be "3RP", "3NP", "5RP", "5NP", "7RP" or "7NP" for Photocontrol type provided or blank for no Photocontrol provided.

ADVANTAGE

- ⋟ UL cUL DLC-V5.1(Premium) certificate.
- \geq Bridgelux Chip, high CRI.
- Input voltage 120-277VAC. \succ
- Output constant current level can be \triangleright adjusted through output cable with 0-10V.
- No UV or IR in the beam. \triangleright
- \geq Easy to install and operate.
- Energy saving, long lifespan. \geq
- \triangleright Light is soft and uniform, safe to eyes.
- Instant start, NO flickering, NO humming. \geq
- Green and eco-friendly without mercury. >

APPLICATION

- Outdoor basketball court, tennis court, \triangleright
- Badminton court, the football field. >
- The school playground, stadium. >
- \geq Community leisure entertainment plaza, road lamp etc.



SPECIFICATIONS

	Input Power (Tolerance : ±10%)	150W					
	Color Temperature	3000K	3500K	4000K	4500K	5000K	5700K
	Lumen (Tolerance : -10%)	19500L	20250LM	21000L	21000LM	21000LM	20250LM
	Efficacy (Tolerance : -3%)	130LM/	135LM/W	140LM/	140LM/	140LM/	135LM/
OPTICAL	CRI	>70					
UPTICAL	Color Consistency	<6 Steps	(or <6 SDC	M)			
	BUG	B3-U0-G4					
	Distribution Pattern	Туре Ш					
	Beam Angle (50%) (Tolerance :	155*120 0)egree				
	Input Voltage and Frequency	120-277Va	rc,50/60Hz				
	PF (Tolerance : -3%)	≥0.9					
	THD (Tolerance : +5%)	≤20%					
	Flicker Percent	<5%					
ELECTRICAL	Driver Brand	Rugged Grade Lighting					
	Driver Model	Sosen VP Driver with controls and 10KV surge					
	Driver Surge protection	L/N-PE: 10kV, L-N:6kV					
	Dimming	0-10V dim	ming standar	ď			
	Optional Accessory	Photocont	rol, Surge-pro	otective Dev	vice, Motion	Sensor	
	LED Brand	Bridgelux					
	LED Type	SMD3030	– 100,000+ h	our LEDs			
	LED QTY	189PCS					
MATERIALS	Housing	Die-cast al	uminum				
MATERIALS	Housing Color	Brown, Bla	ck, or Custor	nized			
	EPA	1.32ft ²					
	Waterproof Rating	WET (IP65)					
	Operating Temperature	Without M	lotion Sensor	: -40°С то 5	50°C; With M	lotion Senso	r: -35°C TC
	Storage Temperature	-40°C TO	80°C				
OTHERS	Operating Humidity	20% - 90	% RH				
	Storage Humidity	10% - 95	% RH				
	Warranty	7 years wa	rranty with u	inlimited op	erating hour	s	





Product ID: PLLKEJALNR33



RGL-NEXTGEN3-150JT3A1-abc[10SP;20SP]50f

Manufacturer: RuggedGrade

T

PRODUCT OVERVIEW	
Model Number	RGL-NEXTGEN3-150JT3A1- abc[105P;20SP]50f
Product ID	PLLKEJALNR33
QPL	Solid State Lighting
Manufacturer	RuggedGrade
Brand Name	RuggedGrade
Primary Use	Outdoor Pole/Arm- Mounted Area and Roadway Luminaires
DLC Family Code	EMWAFL
Listing Status	Listed
Date Qualified	2021-08-17

PRODUCT INFORMATION

Qualified Product List	Solid State Lighting	•
Technical Requirements Version 🕧	5.1	
Product ID ()	PLLKEJALNR33	
Manufacturer 🕕	RuggedGrade	l
Brand	RuggedGrade	l
Model Number	RGL-NEXTGEN3-150JT3A1-abc[10SP;20SP]50f	
Parent ()	No	
Classification	Premium	•
PRODUCT CATEGORIZATION	VIEW DETAILS	
PRODUCT CAPABILITIES	VEW DETAILS	
REPORTED PHOTOMETRIC PERFO	DRMANCE	
REPORTED PHOTOMETRIC PERFO Reported Backlight (TM-15 BUG)	DRMANCE 3	•
Reported Backlight (TM-15		h
Reported Backlight (TM-15 BUG) Reported Uplight (TM-15	3	
Reported Backlight (TM-15 BUG) (1) Reported Uplight (TM-15 BUG) (1) Reported Glare (TM-15 BUG)	3	
Reported Backlight (TM-15 BUG) () Reported Uplight (TM-15 BUG) () Reported Glare (TM-15 BUG)	3 0 4	
Reported Backlight (TM-15 BUG) Reported Uplight (TM-15 BUG) Reported Glare (TM-15 BUG) Reported Light Output ()	3 0 4 20707.4 tm	

LIGHT DISTRIBUTION TESTING PARAMETERS

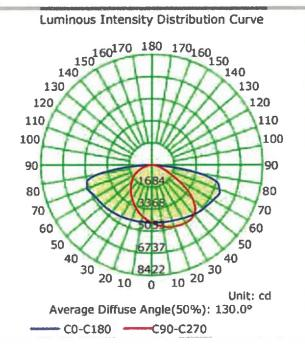
Luminaire Property

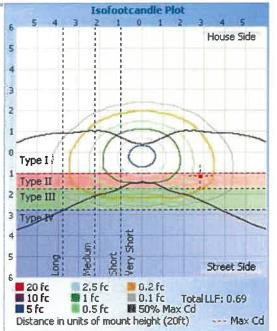
Luminaire Manufacturer: Luminaire Category: Lamp Catalog: Number of Lamps: Luminous Length (mm): Luminous Height (mm): Current: 1.245 A Power Factor: 0.998

Luminaire Description: Lamp Description: Lumens per Lamp: Luminous Width (mm): Voltage: 120.0 V Power: 149.28 W

Photometric Results

IES Classification: Type IV Total Rated Lamp Lumens: 19746.7 lm Efficiency: 100% Upward Ratio: 0% COr0 Intensity: 4393.15 cd Pos of Max. Intensity: H22.5 V69 Longitudinal Classification: Medium Measurement Flux: 19746.7 lm Downward Ratio: 100% Luminaire Efficacy Rating (LER): 132.33 Max. Intensity: 6737.67 cd






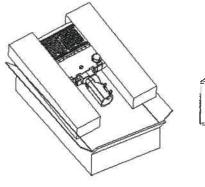


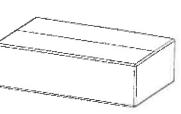
PACKAGE

Bracket Type	Carton Size	Qty / Carton	Net Weight / Carton	Gross Weight / Carton
AM	690*380*155MM	1 PC	5.97 KG	6.72KG
DM	690*380*155MM	1 PC	6.43KG	7.18KG
YM	690*380*155MM	1 PC	5.87KG	6.62KG
A&D	690*380*155MM	1 PC	6.83KG	7.58KG
FM	645*405*155MM	1 PC	5.49 KG	6.19KG

Tolerance of Carton Size: ±15 MM, Tolerance of Weight: ±10%.











NOTICE FOR USER

- > Please turn off power before install or change assembly parts.
- The input voltage and lamps should be matched, after connecting the power line, Please make sure the wiring section is insulated.
- > Non-professionals, must not install and disassemble the lamps.

TROUBLE SHOOTINGS

CERTIFIED

lssue	Check points		
Light Flickers	Check all wiring for disconnections, shorts and burnt wiring and connections.		
	Confirm steady input voltage to the light fixture, fluctuating input voltage will harm		
	the LED driver and can lead to premature failure. Lights with photocells can have		
	photocell tag from ambient light or light reflecting back at the sensor. Simply cover		
	the photocell completely and see if flickering continues while the photocell is		
	covered. Call Tech Support for help if none of the above solves the issue.		
	Check all wiring for disconnections, shorts and burnt wiring and connections.		
Light does not work at all.	Confirm steady input voltage to the light fixture, fluctuating input voltage will harm		
	the LED driver and can lead to premature failure. If input voltage is not in the voltage		
-	range of the fixture, you will need to find the source of your input voltage issue. Call		
	Tech Support for help if none of the above solves the issue.		

For more technical information, install questions, troubleshooting help or warranty claims, we have a dedicated US Tech and Customer Support Team to help solve any issues you have and can be reached by email or phone. If you need help with any of our products, we are here for you so that you are never in the dark!

BETTER LIGHTS. BETTER SUPPORT.

LISTED



US based phone and online customer support

CITY OF ROCKWALL

ORDINANCE NO. 23-XX

AN ORDINANCE OF THE CITY COUNCIL OF THE CITY OF **ROCKWALL.** TEXAS. AMENDING THE UNIFIED DEVELOPMENT CODE [ORDINANCE NO. 20-02] OF THE CITY OF ROCKWALL, AS HERETOFORE AMENDED, SO AS TO GRANT A SPECIFIC USE PERMIT (SUP) FOR A PRIVATE TENNIS COURT ON A 0.7940-ACRE PARCEL OF LAND IDENTIFIED AS LOT 3, BLOCK B, EAGLE POINT ESTATES ADDITION, CITY OF ROCKWALL, ROCKWALL COUNTY, TEXAS. AND BEING MORE SPECIFICALLY DESCRIBED AND DEPICTED IN EXHIBIT 'A' OF THIS ORDINANCE; PROVIDING FOR SPECIAL CONDITIONS; PROVIDING FOR A PENALTY OF FINE NOT TO EXCEED THE SUM OF TWO THOUSAND DOLLARS (\$2,000.00) FOR EACH OFFENSE; PROVIDING FOR A SEVERABILITY CLAUSE; PROVIDING FOR A REPEALER CLAUSE; PROVIDING FOR AN EFFECTIVE DATE.

WHEREAS, the City has received a request from Jeff Wolf of Nexcourt, Inc. on behalf of Rafael Hidalgo for the approval of a <u>Specific Use Permit (SUP)</u> for Tennis Courts (Pickleball Courts) on a 0.7940-acre parcel of land identified as Lot 3, Block B, Eagle Point Estates Addition, City of Rockwall, Rockwall County, Texas, zoned Single-Family 10 (SF-10) District, situated within the Scenic Overlay (SOV) District, addressed as 1400 Ridge Road, and more fully described and depicted in *Exhibit 'A'* of this ordinance, which hereinafter shall be referred to as the *Subject Property* and incorporated by reference herein; and

WHEREAS, the Planning and Zoning Commission of the City of Rockwall and the governing body of the City of Rockwall in compliance with the laws of the State of Texas and the ordinances of the City of Rockwall have given the requisite notices by publication and otherwise, and have held public hearings and afforded a full and fair hearing to all property owners generally and to all persons interested in and situated in the affected area, and in the vicinity thereof, and the governing body in the exercise of its legislative discretion, has concluded that the Unified Development Code (UDC) [Ordinance No. 20-02] should be amended as follows:

NOW, THEREFORE, BE IT ORDAINED BY THE CITY COUNCIL OF THE CITY OF ROCKWALL, TEXAS:

SECTION 1. That the Unified Development Code (UDC) [*Ordinance No. 20-02*] of the City of Rockwall, Texas, as heretofore amended, be and the same are hereby amended so as to grant a Specific Use Permit allowing for the establishment of a *Private Tennis Court* in a Single Family 10 (SF-10) District as stipulated by, *Article 04, Permissible Uses,* and *Article V, District Development Standards,* of the Unified Development Code [*Ordinance No. 04-38*] on the *Subject Property*; and

SECTION 2. That the Specific Use Permit (SUP) shall be subject to the requirements set forth in Subsection 03.01, *General Residential District Standards*, and Subsection 03.07, *Single-Family 10 (SF-10) District*, of Article 05, *District Development Standards*, of the Unified Development Code (UDC) [*Ordinance No. 20-02*] -- *as heretofore amended and may be amended in the future --* and with the following conditions:

2.1 OPERATIONAL CONDITIONS

The following conditions pertain to the operation of a *Private Tennis* court on the *Subject Property* and conformance to these requirements is necessary for continued operations:

- (1) The *Private Tennis Court* (*Pickleball Court*) shall maintain conformance to the approved site plan depicted in *Exhibits* 'A' of this ordinance.
- (2) Exterior lights placed or erected on the *Private Tennis Court* (*Pickleball Court*) shall <u>not</u> exceed a maximum height of 17-feet and be directed down. In addition, the lights shall be of the shielded type luminaries and installed so as to not to produce harsh, bright light or direct illumination across the property line from a visible source of illumination so as not to create a traffic hazard or public nuisance.

2.2. COMPLIANCE

Approval of this ordinance in accordance with Subsection 02.02, *Specific Use Permits (SUP)*, of Article 11, *Development Applications and Review Procedures*, of the Unified Development Code (UDC) will require compliance to the following:

(1) Upon obtaining a building permit, should the property owner operating under the guidelines of this ordinance fail to meet the minimum operational requirements set forth herein and outlined in the Unified Development Code (UDC), the City may (*after proper notice*) initiate proceedings to revoke the Specific Use Permit (SUP) in accordance with Subsection 02.02(F), *Revocation*, of Article 11, *Development Applications and Revision Procedures*, of the Unified Development Code (UDC) [Ordinance No. 20-02].

SECTION 3. That the official zoning map of the City be corrected to reflect the changes in the zoning described herein;

SECTION 4. Any person, firm, or corporation violating any of the provisions of this ordinance shall be deemed guilty of a misdemeanor and upon conviction shall be punished by a penalty of fine not to exceed the sum of *Two Thousand Dollars (\$2,000.00)* for each offence and each and every day such offense shall continue shall be deemed to constitute a separate offense;

SECTION 5. If any section, paragraph, or provision of this ordinance or the application of that section, paragraph, or provision to any person, firm, corporation or situation is for any reason judged invalid, the adjudication shall not affect any other section, paragraph, or provision of this ordinance or the application of any other section, paragraph or provision to any other person, firm, corporation or situation, nor shall adjudication affect any other section, paragraph, or provision of the Unified Development Code (UDC) of the City of Rockwall, Texas, and the City Council declares that it would have adopted the valid portions and applications of the ordinance without the invalid parts and to this end the provisions for this ordinance are declared to be severable; and


SECTION 6. That all ordinances of the City of Rockwall in conflict with the provisions of this ordinance be and the same are hereby repealed, and all other ordinances of the City of Rockwall not in conflict with the provisions of this ordinance shall remain in full force and effect;

SECTION 7. That this ordinance shall take effect immediately from and after its passage.

PASSED AND APPROVED BY THE CITY COUNCIL OF THE CITY OF ROCKWALL, TEXAS, THIS THE 6th DAY OF NOVEMBER, 2023.

	Trees, Johannaa	
ATTEST:	Trace Johanness	sen, <i>Mayor</i>
Kristy Teague, City Secretary		
APPROVED AS TO FORM:		
APPROVED AS TO FORM:		
Frank J. Garza, <i>City Attorney</i>		
1 st Reading: <u>October 16, 2023</u>		
2 nd Reading: <u>November 6, 2023</u>		
Z2023-047: SUP for a Tennis Court at 1400		
Ridge Road F Ordinance No. 23- <mark>XX</mark> ;	age 3	City of Rockwall, Texas

Exhibit 'A' Concept Plan



Z2023-047: SUP for a Tennis Court at 1400 Ridge Road Ordinance No. 23-<mark>XX</mark>;

Page | 4

City of Rockwall, Texas



CITY OF ROCKWALL

PLANNING AND ZONING COMMISSION CASE MEMO

PLANNING AND ZONING DEPARTMENT 385 S. GOLIAD STREET • ROCKWALL, TX 75087 PHONE: (972) 771-7745 • EMAIL: PLANNING@ROCKWALL.COM

TO:	Planning and Zoning Commission
DATE:	October 10, 2023
APPLICANT:	Clay Cristy; ClayMoore Engineering
CASE NUMBER:	Z2023-048; Specific Use Permit for a Restaurant with less than 2,000 SF with Drive-Through or Drive-In

SUMMARY

Hold a public hearing to discuss and consider a request by Clay Cristy of ClayMoore Engineering on behalf of Staci Bowen of Metroplex Acquisitions for the approval of a <u>Specific Use Permit (SUP)</u> for a Restaurant with Less Than 2,000 SF with a Drive-Through or Drive-In for the purpose of constructing a restaurant (*i.e.* HTeaO) on a 0.93-acre portion of a larger 5.16-acre parcel of land identified as Lot 13, Block A, Stone Creek Retail Addition, City of Rockwall, Rockwall County, Texas, zoned Planned Development District 70 (PD70) for General Retail (GR) District land uses, situated within North SH-205 Overlay (N. SH-205 OV) District, generally located at the northeast corner of the intersection of N. Goliad Street [SH-205] and Bordeaux Drive, and take any action necessary.

BACKGROUND

The subject property was annexed into the City of Rockwall on May 19, 1986 by *Ordinance No. 86-37.* On December 7, 1993, the City's historic zoning map indicates the subject property was zoned Agricultural (AG) District. On April 2, 2007, the City Council approved a zoning change for the subject property changing the zoning designation from an Agricultural (AG) District to Planned Development District 70 (PD-70) [*i.e. Ordinance No. 07-13*] for limited General Retail (GR) District land uses. On October 5, 2020, the City Council approved a replat [*i.e. Case No. P2020-038*] that replatted the subject property as Lot 11, Block A, Stone Creek Retail Addition. On May 2, 2022, the City Council approved a replat [*i.e. Case No. P2022-013*] that established the subject property as a portion of Lot 13, Block A, Stone Creek Retail Addition. The subject property is currently vacant.

PURPOSE

The applicant -- Clay Cristy of ClayMoore Engineering -- is requesting the approval of a Specific Use Permit (SUP) to allow for a Restaurant with less than 2,000 SF with Drive-Through or Drive-In on the subject property.

ADJACENT LAND USES AND ACCESS

The subject property is generally located northeast of the intersection of N. Goliad Street [SH-205] and Bordeaux Drive. The land uses adjacent to the subject property are as follows:

- <u>North</u>: Directly north of the subject is a *Restaurant with less than 2,000 SF with a Drive-Through (i.e. Salad-n-Go)*. North of this is a *Restaurant with more than 2,000 SF with a Drive-Through (i.e. McDonald's)*. Beyond this is a *Retail Store with Gasoline Sales (i.e. Tom Thumb Gas Station)*. All of these properties are zoned Planned Development District 70 (PD-70) for limited General Retail (GR) District land uses
- <u>South</u>: Directly south of the subject property is Bordeaux Drive, which is identified as a A4D (*i.e. major arterial, four [4] lane, divided roadway*) on the City's Master Thoroughfare Plan contained in the OURHometown Vision 2040 Comprehensive Plan. Beyond this is Phase 1 of the Stone Creek Subdivision, which is an 83.57-acre residential subdivision, zoned Planned Development District 70 (PD-70) for Single-Family 10 (SF-10) District land uses.

- *East*: Directly east of the subject property is the remainder of a 5.16-acre parcel of land (*i.e. Lot 13, Block A, Stone Creek Retail Addition*) -- *that includes the subject property* --, which is currently vacant. East of this is Stone Creek Drive, which is identified as a *Minor Collector* on the City's Master Thoroughfare Plan contained in the OURHometown Vision 2040 Comprehensive Plan. Beyond this is Phases 2B & 6 of the Stone Creek Subdivision, which are zoned Planned Development District 70 (PD-70) for Single-Family 10 (SF-10) District land uses.
- <u>West</u>: Directly west of the subject property is N. Goliad Street [*SH-205*], which is identified as a A4D (*i.e. major arterial, four [4] lane, divided roadway*) on the City's Master Thoroughfare Plan contained in the OURHometown Vision 2040 Comprehensive Plan. Beyond this are two (2) parcels of land (*i.e. 3069 and 3073 N. Goliad Street*), zoned Single-Family 16 (SF-16) District. Beyond this is Phase 6 of the Shores Subdivision, which consists of 70 lots and is zoned Planned Development District 3 (PD-3) for single-family land uses.

CHARACTERISTICS OF THE REQUEST

The applicant has submitted an application and a concept plan requesting a Specific Use Permit (SUP) for a *Restaurant with less than 2,000 SF with Drive-Through or Drive-In* for the purpose of establishing an restaurant (*i.e. HTeaO*). The concept plan indicates that the proposed restaurant will be approximately 1,800 SF with a drive-through lane beginning on the south side of the building leading to a pick-up window. The request appears to meet all of the *Residential Adjacency Standards*, but will require to provide increased landscaping along N. Goliad Street [*SH-205*] to provide headlight screening.

CONFORMANCE WITH THE CITY'S CODES

Article 13, *Definitions*, of the Unified Development Code (UDC), defines a *Restaurant with Drive Through or Drive-In* as "(a) place of business whose primary source of revenue is derived from the sale of prepared food to the general public for consumption on-premise or off-premises and/or in a personal vehicle or where facilities are provided on the premises that encourages the serving and consumption of food in a personal vehicle on or near the restaurant premises." In this case, the applicant's proposed business -- *HTeaO* -- falls under this classification. According to Planned Development District 70 (PD-70) the subject property is required to meet the General Retail (GR) District land uses -- *with some exceptions* --, and according to the *Permissible Use Charts* contained in Article 04, *Permitted Uses*, of the Unified Development Code (UDC), a *Restaurant with Drive Through or Drive-In* requires a Specific Use Permit (SUP) in a General Retail (GR) District. The purpose of this requirement is to acknowledge that not all *Restaurant* operations are appropriate within the City's General Retail (GR) Districts, and that the City Council should have discretionary oversite with regard to the types of *Restaurant* operations and their impacts within these types of districts. In addition, Subsection 02.03(f)(9) places the following additional conditions on this land use:

- (1) Drive-through lanes shall not have access to a local residential street.
- (2) Additional landscape screening shall be installed adjacent to drive-through lanes to impair visibility and impact of headlights from motor vehicles in the drive-through lane on adjacent properties, rights-of-way, parks and open space.
- (3) Unless otherwise approved by the Planning and Zoning Commission, stacking lanes for a drive-through service window shall accommodate a minimum of six (6) standard sized motor vehicles.

The applicant's request does appear to conform to the requirements stipulated by the Unified Development Code (UDC); however, staff has incorporated an additional condition that will require increased landscaping be planted along N. Goliad Street [*SH-205*] to provide headlight screening from N. Goliad Street [*SH-205*] and the adjacent properties. The Unified Development Code (UDC) requires headlight screening to be a minimum of three (3) feet in height. Staff requested this of the applicant, but the applicant has failed to provide the necessary changes on the submitted concept plan. Based on this, staff has added this as a condition of approval for this case.

STAFF ANALYSIS

The intent of the General Retail (GR) District is to provide limited retail and service uses for nearby residential neighborhoods. Development in these areas should not include intensive commercial land uses that carry large volumes of retail traffic. Developments should also be adequately buffered and screened from residential land uses. Since the General Retail (GR) District is located close to residential areas, the development standards are typically more stringent and similar to the Residential-Office (RO) and Neighborhood Services (NS) Districts. All of these districts are intended to create a transition from

the adjacent residential neighborhoods to less intense non-residential land uses. When reviewing this case, the proposed land use does appear to be appropriate for this location due to the separation of the subject property from the nearby residential development and its proximity to N. Goliad Street [*SH-205*] (*which is identified as a M4D [major collector, four [4] lane, divided roadway] on the City's Master Thoroughfare Plan*). With this being said, approval of a Specific Use Permit (SUP) is a discretionary decision for the City Council pending a recommendation from the Planning and Zoning Commission.

NOTIFICATIONS

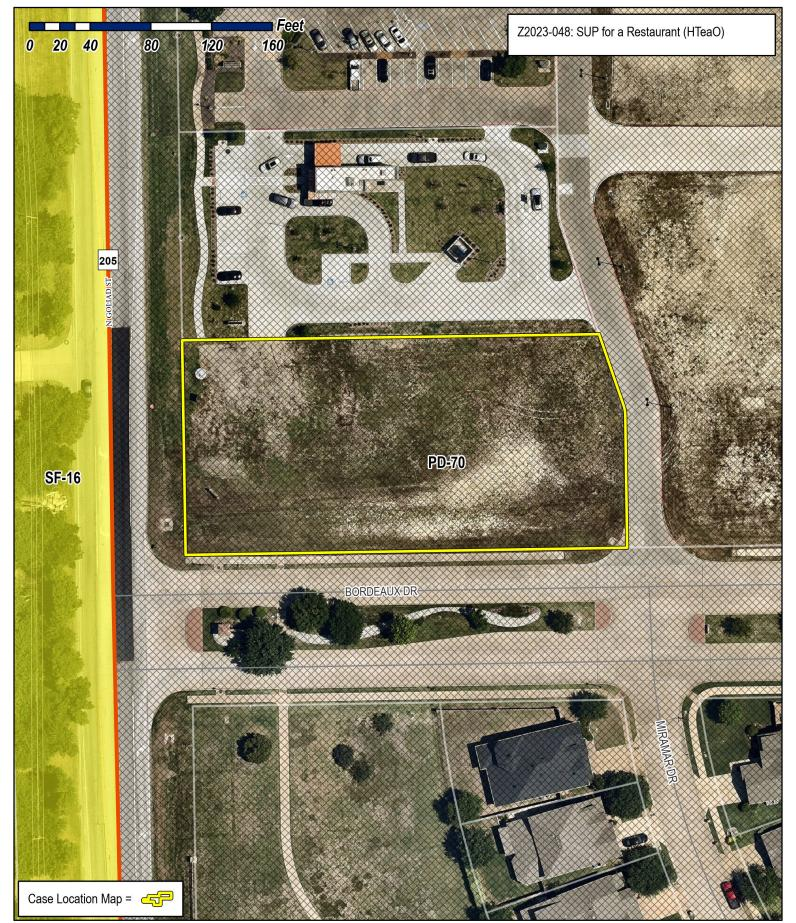
On September 22, 2023, staff mailed 35 notices to property owners and occupants within 500-feet of the subject property. Staff also notified the Stone Creek Homeowner's Association (HOA), which is the only HOA/Neighborhood Organization within 1,500-feet of the subject property participating in the Neighborhood Notification Program. Additionally, staff posted a sign on the subject property, and advertised the public hearings in the Rockwall Herald Banner as required by the Unified Development Code (UDC). At the time this report was drafted staff had received one (1) notice in favor and two (2) notices in opposition to the applicant's request.

CONDITIONS OF APPROVAL

If the Planning and Zoning Commission chooses to recommend approval of the applicant's request for a Specific Use Permit (SUP) for a *Restaurant with less than 2,000 SF with Drive-Through or Drive-In*, then staff would propose the following conditions of approval:

- (1) The applicant shall be responsible for maintaining compliance with the operational conditions contained in the Specific Use Permit (SUP) ordinance and which are detailed as follows:
 - (a) The development of the *Subject Property* shall generally conform to the <u>Concept Plan</u> as depicted in *Exhibit* 'B' of the SUP is ordinance.
 - (b) The development of the Subject Property shall generally conform to the <u>Landscape Plan</u> as depicted in Exhibit 'C' of this ordinance; however, additional landscaping shall be required around the dumpster enclosure, adjacent to N. Goliad Street [SH-205] -- especially in the areas where headlights will be visible from the drive-through lane --, and along the northern property line adjacent to the drive-through lane.
- (2) The applicant shall provide an updated landscape plan showing additional landscaping shall be required around the dumpster enclosure, adjacent to N. Goliad Street [*SH*-205] -- *especially in the areas where headlights will be visible from the drive-through lane* --, and along the northern property line adjacent to the drive-through lane. The applicant shall provide this landscape plan prior to the second reading of this case.
- (3) The applicant shall provide an updated landscape plan removing the crape myrtles and replacing it with a variety of accent tree that conforms to Appendix C, *Landscape Guidelines and Requirements*, of the Unified Development Code (UDC). The applicant shall provide this landscape plan prior to the second reading of this case.
- (4) Any construction resulting from the approval of this Specific Use Permit (SUP) shall conform to the requirements set forth by the Unified Development Code (UDC), the International Building Code (IBC), the Rockwall Municipal Code of Ordinances, city adopted engineering and fire codes and with all other applicable regulatory requirements administered and/or enforced by the state and federal government.

	City of Rockwal	oning Departmen et	TION PLA NO It SIG		TION IS NOT CONSID		
Please check the a	ppropriate box below to ir	ndicate the type of deve	lopment request	[SELECT ONLY	ONE BOX]:		
 [] Preliminary P [] Final Plat (\$30) [] Replat (\$300) [] Amending or [] Plat Reinstate Site Plan Applica [✓] Site Plan (\$25)	\$100.00 + \$15.00 Acre) ¹ 'lat (\$200.00 + \$15.00 Acre) ¹ 00.00 + \$20.00 Acre) ¹ .00 + \$20.00 Acre) ¹ Minor Plat (\$150.00) ement Request (\$100.00)		[] Zoning C [] Specific [] PD Deve Other Applia [] Tree Ren [] Variance Notes: ¹ : In determini	Jse Permit (\$20 lopment Plans (cation Fees: noval (\$75.00) Request (\$100.	+ \$15.00 Acre) ¹ 0.00 + \$15.00 Acr \$200.00 + \$15.00 00) use the exact acreaguless than one acre, t	Acre) ¹ e when multi	
PROPERTY INFO	ORMATION [PLEASE PRINT	r]					
Address	5						
Subdivision	Stone Creek Reta	il Addition		Lot	12	Block	А
General Location	North East Corner	of N. Goliad St ar	nd Bordeaux	Dr.			
ZONING. SITE F	PLAN AND PLATTING I		SE PRINT]				
	ZONING, SITE PLAN AND PLATTING INFORMATION [PLEAS Current Zoning PD-070		Current Us		Undeveloped		
	FD-010		Current US		UDEU		
					opeu		
Proposed Zoning Acreage	9 PD-070	Lots [Current]	Proposed Us	e Retail	ots [Proposed]	2	
Proposed Zoning Acreage [√] <u>SITE PLANS AN</u>	pD-070 0.93 DPLATS: By checking this box y	ou acknowledge that due to	Proposed Us 1 the passage of <u>HB3</u>	e Retail La <u>167</u> the City no la	ots [Proposed]	with regard	to its approv
Proposed Zoning Acreage [√] <u>SITE PLANS ANI</u> process, and fail	 PD-070 0.93 D PLATS: By checking this box y lure to address any of staff's compared on the staff's compared o	ou acknowledge that due to ments by the date provided o	Proposed Us 1 the passage of <u>HB3</u> on the Development of	e Retail La La Calendar will resul	ots [Proposed] onger has flexibility t in the denial of you	with regard ur case.	
Proposed Zoning Acreage [√] <u>SITE PLANS ANI</u> process, and fail	pD-070 0.93 D PLATS: By checking this box y lure to address any of staff's com CANT/AGENT INFORM	ou acknowledge that due to oments by the date provided o MATION [PLEASE PRINT/O	Proposed Us 1 the passage of <u>HB3</u> on the Development of CHECK THE PRIMARY	e Retail Lu Lu Laendar will resul	ots [Proposed] onger has flexibility t in the denial of you NAL SIGNATURES A	with regard ur case. RE REQUIRE	
Proposed Zoning Acreage [] <u>SITE PLANS ANI</u> process, and fair OWNER/APPLI [] Owner	PD-070 0.93 <u>PPLATS</u> : By checking this box y lure to address any of staff's corr CANT/AGENT INFORM Metroplex Acquisiti	ou acknowledge that due to oments by the date provided o MATION [PLEASE PRINT/O	Proposed Us 1 the passage of <u>HB3</u> on the Development of CHECK THE PRIMARY [] Applicant	e Retail La <u>167</u> the City no la Calendar will resul CONTACT/ORIGI ClayMoor	ots [Proposed] onger has flexibility t in the denial of you NAL SIGNATURES A Te Engineeri	with regard ur case. RE REQUIRE	
Proposed Zoning Acreage [] <u>SITE PLANS ANI</u> process, and fair OWNER/APPLI [] Owner Contact Person	PD-070 0.93 <u>PPLATS</u> : By checking this box y lure to address any of staff's corr CANT/AGENT INFORM Metroplex Acquisiti Staci Bowen	ou acknowledge that due to oments by the date provided o MATION [PLEASE PRINT/O ON Fund, LP	Proposed Us 1 the passage of <u>HB3</u> on the Development of CHECK THE PRIMARY [] Applicant Contact Person	e Retail La 167 the City no lo Calendar will resul CONTACT/ORIGI ClayMoor Clay Crist	ots [Proposed] onger has flexibility t in the denial of you NAL SIGNATURES A re Engineeri ty	with regard ur case. RE REQUIRE	
Proposed Zoning Acreage [] <u>SITE PLANS ANI</u> process, and fair OWNER/APPLI [] Owner	 PD-070 0.93 PLATS: By checking this box y lure to address any of staff's complex complex Acquisiti Staci Bowen 1717 Woodstead C 	ou acknowledge that due to oments by the date provided o MATION [PLEASE PRINT/O ON Fund, LP	Proposed Us 1 the passage of <u>HB3</u> on the Development of CHECK THE PRIMARY [] Applicant Contact Person	e Retail La La La La La La La ClayMoor Clay Crist 1903 Cer	ots [Proposed] onger has flexibility t in the denial of you NAL SIGNATURES A re Engineeri ty	with regard ur case. RE REQUIRE	
Proposed Zoning Acreage [] <u>SITE PLANS ANI</u> process, and fair OWNER/APPLI [] Owner Contact Person	PD-070 0.93 <i>DPLATS:</i> By checking this box y lure to address any of staff's com CANT/AGENT INFORM Metroplex Acquisiti Staci Bowen 1717 Woodstead C Ste. 207	ou acknowledge that due to oments by the date provided o MATION [PLEASE PRINT/O On Fund, LP Ct.	Proposed Us 1 the passage of <u>HB3</u> on the Development of CHECK THE PRIMARY [] Applicant Contact Person Address	e Retail La La La La La La La La ClayMoor Clay Crist 1903 Cer Ste. 406	ots [Proposed] onger has flexibility t in the denial of you NAL SIGNATURES A re Engineeri ty	with regard ir case. RE REQUIRE	
Proposed Zoning Acreage [/] <u>SITE PLANS AND</u> process, and fail OWNER/APPLI [] Owner Contact Person Address City, State & Zip	PD-070 2 0.93 2 PLATS: By checking this box y lure to address any of staff's com CANT/AGENT INFORM Metroplex Acquisiti Staci Bowen 1717 Woodstead C Ste. 207 The Woodlands, T	ou acknowledge that due to oments by the date provided o MATION [PLEASE PRINT/O On Fund, LP Ct.	Proposed Us 1 the passage of <u>HB3</u> on the Development of CHECK THE PRIMARY [] Applicant Contact Person Address City, State & Zip	e Retail La La La La La La La La ClayMoor Clay Crist 1903 Cer Ste. 406	ots [Proposed] onger has flexibility t in the denial of you NAL SIGNATURES A re Engineeri ty ntral Dr. Texas 7602	with regard ir case. RE REQUIRE	
Proposed Zoning Acreage [~] <u>SITE PLANS ANI</u> process, and fail OWNER/APPLI [] Owner Contact Person Address City, State & Zip Phone	PD-070 0.93 <i>D PLATS:</i> By checking this box y lure to address any of staff's com CANT/AGENT INFORM Metroplex Acquisiti Staci Bowen 1717 Woodstead C Ste. 207 The Woodlands, TX	ou acknowledge that due to oments by the date provided o MATION [PLEASE PRINT/O on Fund, LP Ct. X 77380	Proposed Us 1 the passage of <u>HB3</u> on the Development of CHECK THE PRIMARY [] Applicant Contact Person Address City, State & Zip Phone	e Retail La La La La La La La La La La	ots [Proposed] onger has flexibility t in the denial of you NAL SIGNATURES A re Engineeri ty ntral Dr. Texas 7602	with regard ir case. RE REQUIRE NG	
Proposed Zoning Acreage [/] <u>SITE PLANS AND</u> process, and fail OWNER/APPLI [] Owner [] Owner Contact Person Address City, State & Zip Phone E-Mail NOTARY VERIF Before me, the undersi this application to be to "I hereby certify that I of cover the cost of this ap that watting for cover	PD-070 0.93 PLATS: By checking this box y fure to address any of staff's com CANT/AGENT INFORM Metroplex Acquisiti Staci Bowen 1717 Woodstead C Ste. 207 The Woodlands, T 214.343.4477 sbowen@crestview ICATION [REQUIRED] gned authority, on this day person rue and certified the following: am the owner for the purpose of oplication, has been paid to the C all (i.e. "City") is authorized and any copyrighted information su	ou acknowledge that due to ments by the date provided of MATION [PLEASE PRINT/O ON FUND, LP Ct. X 77380 /COMPANIES.COM Billy J. Br Metroplex for this application; all information if y of Rockwall on this the permitted to provide inform builted in conjunction with the	Proposed Us 1 the passage of <u>HB3</u> on the Development of CHECK THE PRIMARY [] Applicant Contact Person Address City, State & Zip Phone E-Mail rice III, President of Acquisition Fund, LF on submitted herein iday of Soft	e Retail	ots [Proposed] onger has flexibility t in the denial of you NAL SIGNATURES A The Engineeri ty ntral Dr. Texas 7602 D572 ymooreeng. undersigned, who ; and the applicatio , 20 <u>A</u> . By sig n to the public. The	with regard ir case. RE REQUIRE NG 1 COM stated the n fee of \$ <u>-</u> ning this app e City is also	D] information $(182.57, 1)$ <i>lication, I agra authorized a</i>

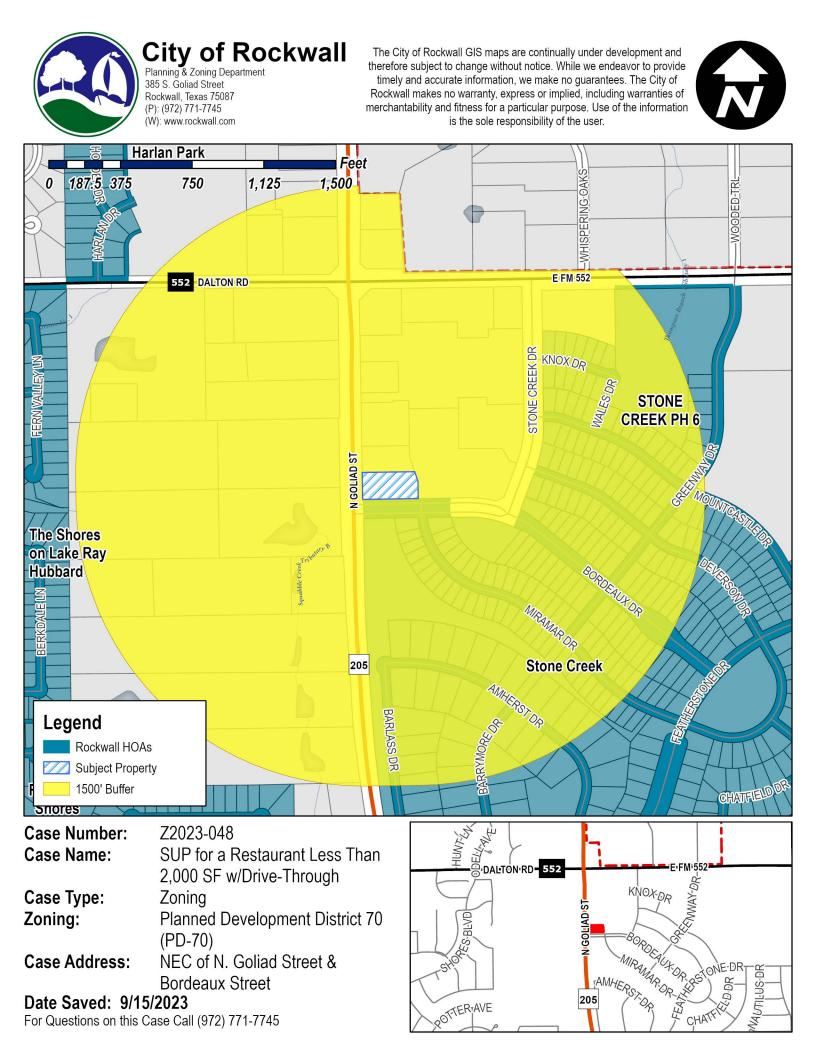




City of Rockwall Planning & Zoning Department 385 S. Goliad Street Rockwall, Texas 75087 (P): (972) 771-7745 (W): www.rockwall.com

The City of Rockwall GIS maps are continually under development and therefore subject to change without notice. While we endeavor to provide timely and accurate information, we make no guarantees. The City of Rockwall makes no warranty, express or implied, including warranties of merchantability and fitness for a particular purpose. Use of the information is the sole responsibility of the user.





From:	Zavala, Melanie	
Cc:	Miller, Ryan; Ross, Bethany; Guevara, Angelica; Lee, Henry	
Subject:	Neighborhood Notification Program [Z2023-048]	
Date:	Friday, September 22, 2023 10:30:04 AM	
Attachments:	Public Notice (P&Z) (09.18.2023).pdf HOA Map (09.18.2023).pdf	

HOA/Neighborhood Association Representative:

Per your participation in the <u>Neighborhood Notification Program</u>, you are receiving this notice to inform your organization that a zoning case has been filed with the City of Rockwall that is located within 1,500-feet of the boundaries of your neighborhood. As the contact listed for your organization, you are encouraged to share this information with the residents of your subdivision. Please find the attached map detailing the property requesting to be rezoned in relation to your subdivision boundaries. Additionally, below is the summary of the zoning case that will be published in the Rockwall Herald Banner on <u>September 22, 2023</u>. The Planning and Zoning Commission will hold a public hearing on <u>Tuesday, October 10, 2023 at 6:00 PM</u>, and the City Council will hold a public hearing on <u>Monday, October 16, 2023 at 6:00 PM</u>. Both hearings will take place at 6:00 PM at City Hall, 385 S. Goliad, Rockwall, TX 75087.

All interested parties are encouraged to submit public comments via email to <u>Planning@rockwall.com</u> at least 30 minutes in advance of the meeting. Please include your name, address, and the case number your comments are referring to. These comments will be read into the record during each of the public hearings. Additional information on all current development cases can be found on the City's website: <u>https://sites.google.com/site/rockwallplanning/development/development-cases.</u>

Z2023-048: SUP for a Restaurant w/ Less Than 2,000 SF

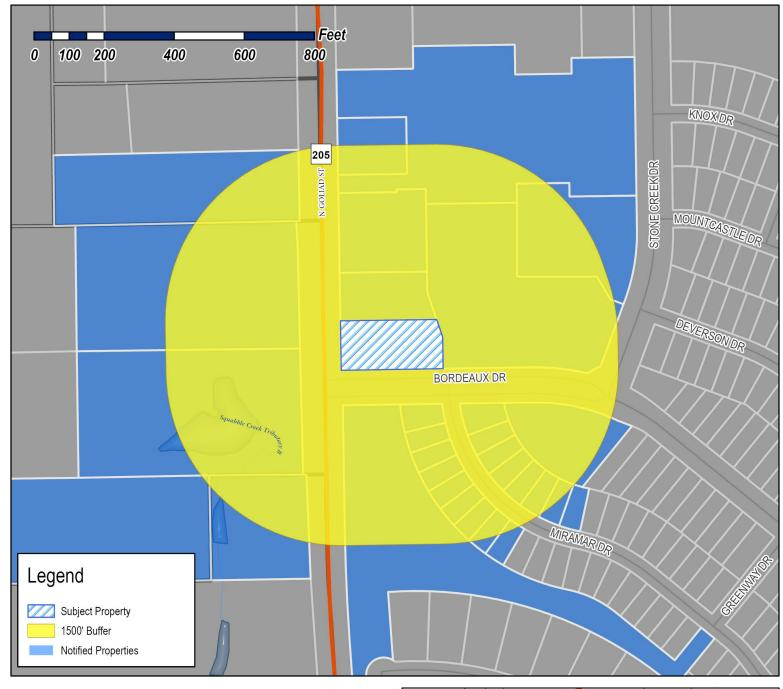
Hold a public hearing to discuss and consider a request by Clay Cristy of ClayMoore Engineering on behalf of Staci Bowen of Metroplex Acquisitions for the approval of a <u>Specific Use Permit (SUP)</u> for a Restaurant with Less Than 2,000 SF with a Drive-Through or Drive-In for the purpose of constructing a restaurant (i.e. HTeaO) on a 0.93-acre portion of a larger 5.16-acre parcel of land identified as Lot 13, Block A, Stone Creek Retail Addition, City of Rockwall, Rockwall County, Texas, zoned Planned Development District 70 (PD70) for General Retail (GR) District land uses, situated within North SH-205 Overlay (N. SH-205 OV) District, generally located at the northeast corner of the intersection of N. Goliad Street [SH-205] and Bordeaux Drive, and take any action necessary.

Thank You,

Melanie Zavala Planning & Zoning Coordinator | Planning Dept. | City of Rockwall 385 S. Goliad Street | Rockwall, TX 75087 <u>http://www.rockwall.com/</u> 972-771-7745 Ext. 6568 City of Rockwall Planning & Zoning Department 385 S. Goliad Street

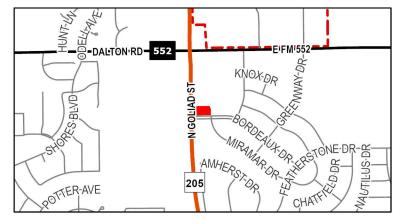
Planning & Zoning Depa 385 S. Goliad Street Rockwall, Texas 75087 (P): (972) 771-7745 (W): www.rockwall.com The City of Rockwall GIS maps are continually under development and therefore subject to change without notice. While we endeavor to provide timely and accurate information, we make no guarantees. The City of Rockwall makes no warranty, express or implied, including warranties of merchantability and fitness for a particular purpose. Use of the information is the sole responsibility of the user.





Case Number:	Z2023-048
Case Name:	SUP for a Restaurant Less Than
	2,000 SF w/Drive-Through
Case Type:	Zoning
Zoning:	Planned Development District 70
	(PD-70)
Case Address:	NEC of N. Goliad Street &
	Bordeaux Drive
Data Savad: 0/15	/2023

Date Saved: 9/15/2023 For Questions on this Case Call: (972) 771-7746



ROCKWALL STONE CREEK ESTATES HOMEOWNERS ASSOCIATION INC C/O NEIGHBORHOOD MANAGEMENT INC **1024 S GREENVILLE AVE SUITE 230** ALLEN, TX 75002

> RESIDENT 3061 N GOLIAD ST ROCKWALL, TX 75087

> RESIDENT 3068 N GOLIAD ST ROCKWALL, TX 75087

> RESIDENT 3070 N GOLIAD ST ROCKWALL, TX 75087

> RESIDENT 3077 N GOLIAD ST ROCKWALL, TX 75087

NORTH ROCKWALL REAL-ESTATE LLC 6245 RYEWORTH DRIVE FRISCO, TX 75035

> MARTIN VICTORIA C 798 MIRAMAR DR ROCKWALL, TX 75087

FRITCHIE FAMILY REVOCABLE TRUST RANDALL S FRITCHIE AND SANDRA L FRITCHIE-COTRUSTEES 801 MIRAMAR DR ROCKWALL, TX 75087

> KIM YUN HYUN & JIN HEE JUNG 804 MIRAMAR DRIVE ROCKWALL, TX 75087

> > RESIDENT 807 MIRAMAR DR ROCKWALL, TX 75087

METROPLEX ACQUISITION FUND, LP 1717 WOODSTEAD CT STE 207 THE WOODLANDS, TX 77380

STEED JASON & NATALIE MARIE 3065 N GOLIAD STREET ROCKWALL, TX 75087

LIU JOHN AND CONNIE Q 3069 N GOLIAD ROCKWALL, TX 75087

RESIDENT 3073 N GOLIAD ST ROCKWALL, TX 75087

METROPLEX ACQUISITION FUND LP C/O RONALD DRIBBEN 357 MARIAH BAY DRIVE HEATH, TX 75032

> 794 MIRAMAR DRIVE ROCKWALL, TX 75087

MCCORMICK KEVIN & JULIA 799 MIRAMAR DRIVE ROCKWALL, TX 75087

CRAWFORD KATHY **802 MIRAMAR DRIVE** ROCKWALL, TX 75087

GODINEZ KAREN W 805 MIRAMAR DRIVE ROCKWALL, TX 75087

BAILEY JERRY SCOTT & KAREN RENEE 808 MIRAMAR DRIVE ROCKWALL, TX 75087

WEST JEFFREY A & CHANTEL M 3059 N GOLIAD STREET ROCKWALL, TX 75087

> RESIDENT 3066 N GOLIAD ROCKWALL, TX 75087

LIU JOHN & CONNIE 3069 N GOLIAD ROCKWALL, TX 75087

RESIDENT 3074 N GOLIAD ROCKWALL, TX 75087

GEISENDORFF ALBERT G AND ANN M 3057 N GOLIAD ST ROCKWALL, TX 75087

VOLL ANDREW W AND JOANNA 796 MIRAMAR DR ROCKWALL, TX 75087

> RESIDENT 801 BORDEAUX DR ROCKWALL, TX 75087

EMBRY DAVID M AND ASHLEY **803 MIRAMAR DRIVE** ROCKWALL, TX 75087

> **CYPERT LYNDOL & JERE** 806 MIRAMAR DRIVE ROCKWALL, TX 75087

GREER KRISTEN N 809 MIRAMAR DR ROCKWALL, TX 75087

VALK CATHLEEN A

SHING RICHARD L & IVEY D 810 MIRAMAR DR ROCKWALL, TX 75087 HASSAN ALAA E & PATRICIA ANN HASSAN IBRAHIM 811 MIRAMAR DRIVE ROCKWALL, TX 75087

CONFIDENTIAL 813 MIRAMAR DRIVE ROCKWALL, TX 75087

RAJBHANDARI SANJAY KUMAR 815 MIRAMAR DRIVE ROCKWALL, TX 75087 SN DFW LLC 8390 E VIA DE VENTURA F-110 #303 SCOTTSDALE, AZ 85258

PUBLIC NOTICE

CITY OF ROCKWALL PLANNING AND ZONING DEPARTMENT PHONE: (972) 771-7745 EMAIL: PLANNING@ROCKWALL.COM

Property Owner and/or Resident of the City of Rockwall:

You are hereby notified that the City of Rockwall Planning and Zoning Commission and City Council will consider the following application:

Z2023-048: SUP for Restaurant w/ Less Than 2,000 SF

Hold a public hearing to discuss and consider a request by Clay Cristy of ClayMoore Engineering on behalf of Staci Bowen of Metroplex Acquisitions for the approval of a <u>Specific Use Permit (SUP)</u> for a Restaurant with Less Than 2,000 SF with a Drive-Through or Drive-In for the purpose of constructing a restaurant (i.e. HTeaO) on a 0.93-acre portion of a larger 5.16-acre parcel of land identified as Lot 13, Block A, Stone Creek Retail Addition, City of Rockwall, Rockwall County, Texas, zoned Planned Development District 70 (PD70) for General Retail (GR) District land uses, situated within North SH-205 Overlay (N. SH-205 OV) District, generally located at the northeast corner of the intersection of N. Goliad Street [SH-205] and Bordeaux Drive, and take any action necessary.

For the purpose of considering the effects of such a request, the Planning and Zoning Commission will hold a public hearing on <u>*Tuesday, October 10, 2023 at 6:00 PM,*</u> and the City Council will hold a public hearing on <u>*Monday, October 16, 2023 at 6:00 PM.*</u> These hearings will be held in the City Council Chambers at City Hall, 385 S. Goliad Street.

As an interested property owner, you are invited to attend these meetings. If you prefer to express your thoughts in writing please return the form to:

Angelica Guevara Rockwall Planning and Zoning Dept. 385 S. Goliad Street Rockwall, TX 75087

You may also email your comments to the Planning Department at planning@rockwall.com. If you choose to email the Planning Department please include your name and address for identification purposes.

Your comments must be received by Monday, October 16, 2023 at 4:00 PM to ensure they are included in the information provided to the City Council.

Sincerely,

Ryan Miller, AICP

Director of Planning & Zoning



MORE INFORMATION ON THIS CASE CAN BE FOUND AT: https://sites.google.com/site/rockwallplanning/development/development-cases

PLEASE RETURN THE BELOW FORM

Case No. Z2023-048: SUP for Restaurant w/ Less Than 2,000 SF

Please place a check mark on the appropriate line below:

I am in favor of the request for the reasons listed below.

I am opposed to the request for the reasons listed below.

Name: Address:

Tex. Loc. Gov. Code, Sec. 211.006 (d) If a proposed change to a regulation or boundary is protested in accordance with this subsection, the proposed change must receive, in order to take effect, the affirmative vote of at least three-fourths of all members of the governing body. The protest must be written and signed by the owners of at least 20 percent of either: (1) the area of the lots or land covered by the proposed change; or (2) the area of the lots or land immediately adjoining the area covered by the proposed change and extending 200 feet from that area.

PLEASE SEE LOCATION MAP OF SUBJECT PROPERTY ON THE BACK OF THIS NOTICE

Zoning & Specific Use Permit Input Form

Case Number *

Please provide the Case Reference Number of the Zoning or Specific Use Permit (SUP) request that you are providing input on (Example: Z2019-001).

Z2023-048

Please place a check mark on the appropriate line below *

I am in favor of the request.

I am in opposition to the request.

Please provide any additional information concerning your support or opposition to the request.

This type of business, HTeaO, is more desirable than other businesses I have seen in such a small SQF area, i.e. Vap shops, Nail Salons, Donut shops and etc.

Respondent Information Please provide your information.

First Name *

Richard

Last Name * Shing
Address *
City *
State *
Zip Code *
 Please check all that apply: * I live nearby the proposed Zoning or Specific Use Permit (SUP) request. I work nearby the proposed Zoning or Specific Use Permit (SUP) request. I own property nearby the proposed Zoning or Specific Use Permit (SUP) request. I own a business nearby the proposed Zoning or Specific Use Permit (SUP) request.
 I work nearby the proposed Zoning or Specific Use Permit (SUP) request. I own property nearby the proposed Zoning or Specific Use Permit (SUP) request.

How did you hear about this Zoning or Specific Use Permit (SUP) request? *
I received a property owner notification in the mail.
I read about the request on the City's website.
I saw a zoning sign on the property.
I read about the request in the Rockwall Herald Banner.
O My neighbors told me about the request.
O Other:

This content is neither created nor endorsed by Google.

Google Forms

Ross, Bethany

From:	Robin Mullins
Sent:	Monday, September 25, 2023 10:06 AM
То:	Planning
Subject:	Opposed to Z2023-048

Robin Mullins

I am very much opposed to this. In our neighborhood the children have been kept at a safe distance from the retail shops and drive thrus made possible by the buffer roads keeping them on their internal tract. Stone Creek does not get the cars coming directly out of the drive thrus- the people undoubtedly digging in their laps looking for straws, unwrapping their first bites, wrestling with straw wrappers. Salad N Go's lanes have to maneuver out of the parking lot and around the establishment before reaching any actual street. McDonald's exit is out to Goliad or again through a mini maze before landing on a residential street belonging to Stone Creek.

By putting this drive thru establishment on the corner of Bordeaux, it will directly NEGATIVELY affect the safety of our children who ride bikes, walk dogs, drive golf carts, and walk to friends houses and to the swimming pool together.

Also, the turn there out of the neighborhood of Stone Creek out onto Goliad is hard enough as it is. I don't even let my new driver attempt it. Now we're going to add in those looking for a quick beverage- not the most patient group.

There is NOT that much of a need for tea. Salad N Go (LITERALLY right next door) offers specialty teas at affordable prices.

Seems redundant and the last thing we need is a failed business in a community that has just changed hands from it's developer into our own Neighborhood governing board. The visual appeal of our neighborhood has been a bone of contention recently and the homeowners are now working to regain control over retention ponds, etc.

Thank you for your attention, Robin Mullins- resident of Stone Creek with 3 children since 2014

CAUTION: This email originated from outside of the organization. Do not click links or open attachments unless you recognize the sender and know the content is safe.

CAUTION: This email originated from outside of the organization. Do not click links or open attachments unless you recognize the sender and know the content is safe.

Zoning & Specific Use Permit Input Form

Case Number *

Please provide the Case Reference Number of the Zoning or Specific Use Permit (SUP) request that you are providing input on (Example: Z2019-001).

Z2023-048 SUP restaurant less than 2,000 SF

Please place a check mark on the appropriate line below *

I am in favor of the request.

I am in opposition to the request.

Please provide any additional information concerning your support or opposition to the request.

I have witnessed several near accidents cars coming out from Salad to Go & McDonalds the traffic is congested. I foresee the traffic is create a major problem. This location is not conducive for a restaurant. Cars zoom speeding out of the fast-food businesses. The side road near Bordeaux behind the businesses doesn't have any speed limit signs posted.

Respondent Information Please provide your information.

First Name *

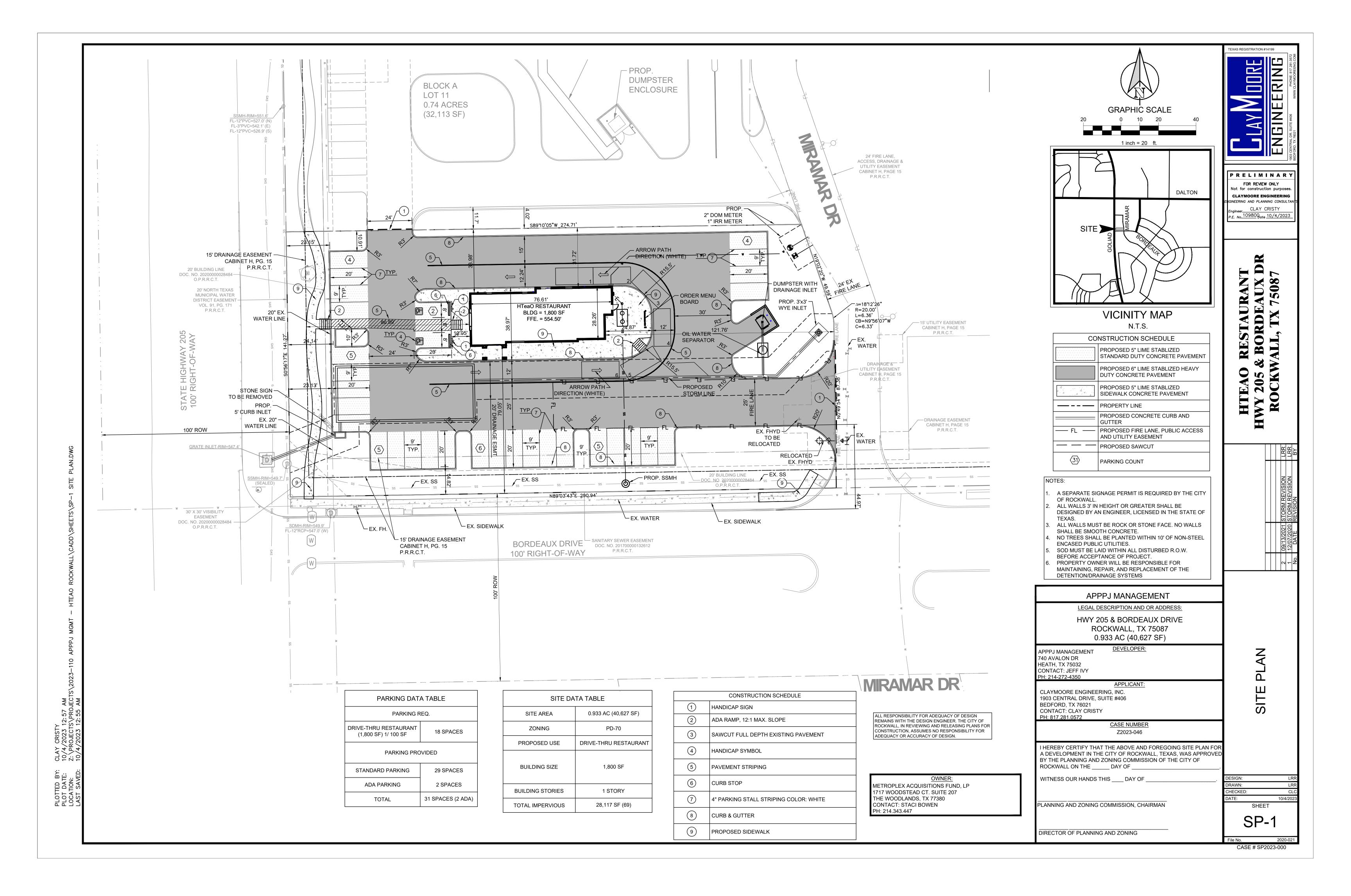
Victoria

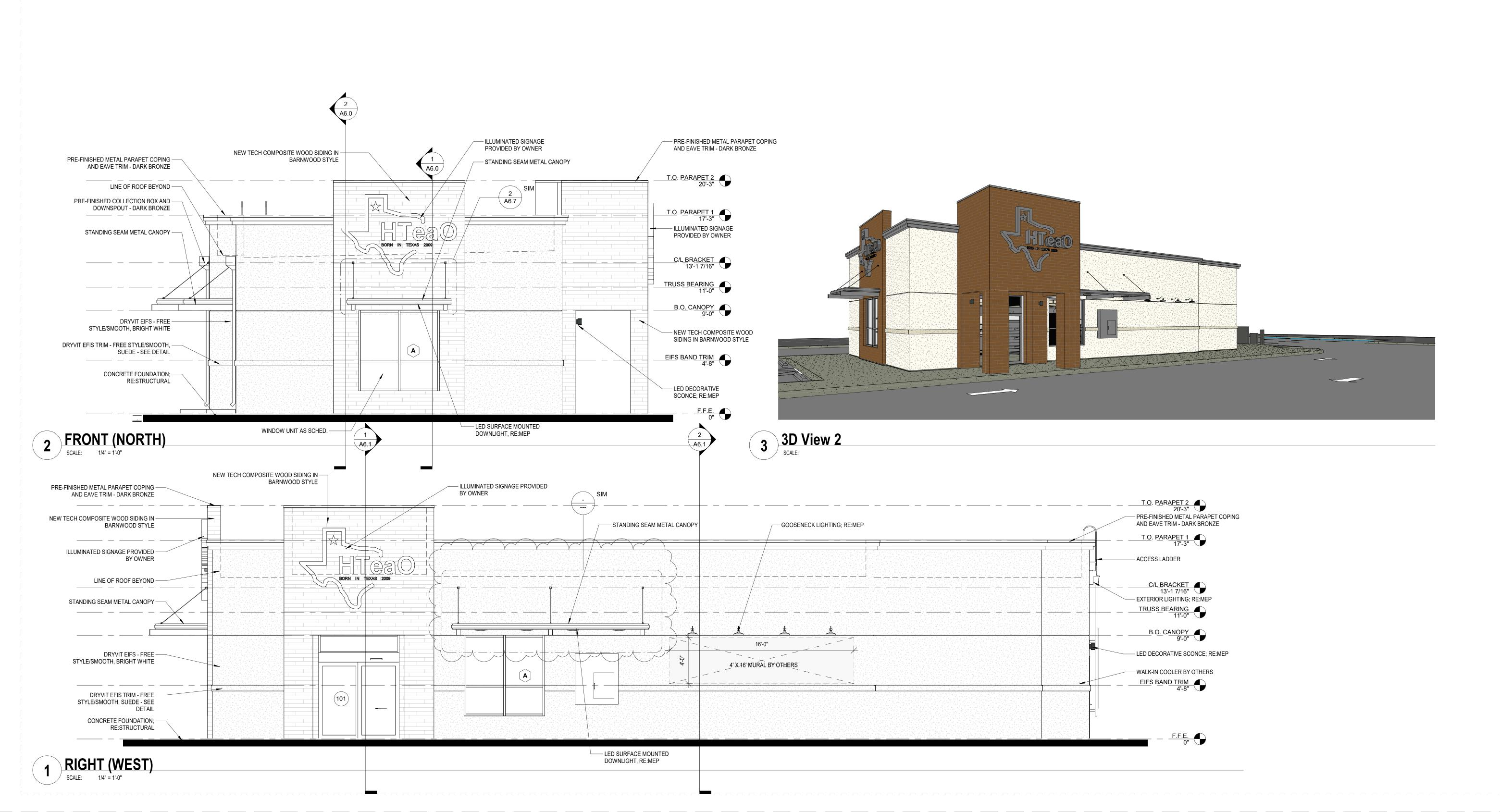
Last Name *
Martin
Address *
City *
State *
Zip Code *
Please check all that apply: *
I live nearby the proposed Zoning or Specific Use Permit (SUP) request.
I work nearby the proposed Zoning or Specific Use Permit (SUP) request.
I own property nearby the proposed Zoning or Specific Use Permit (SUP) request.
I own a business nearby the proposed Zoning or Specific Use Permit (SUP) request.
Other:

How did you hear about this Zoning or Specific Use Permit (SUP) request? *
I received a property owner notification in the mail.
I read about the request on the City's website.
I saw a zoning sign on the property.
I read about the request in the Rockwall Herald Banner.
O My neighbors told me about the request.
O ther:

This content is neither created nor endorsed by Google.

Google Forms



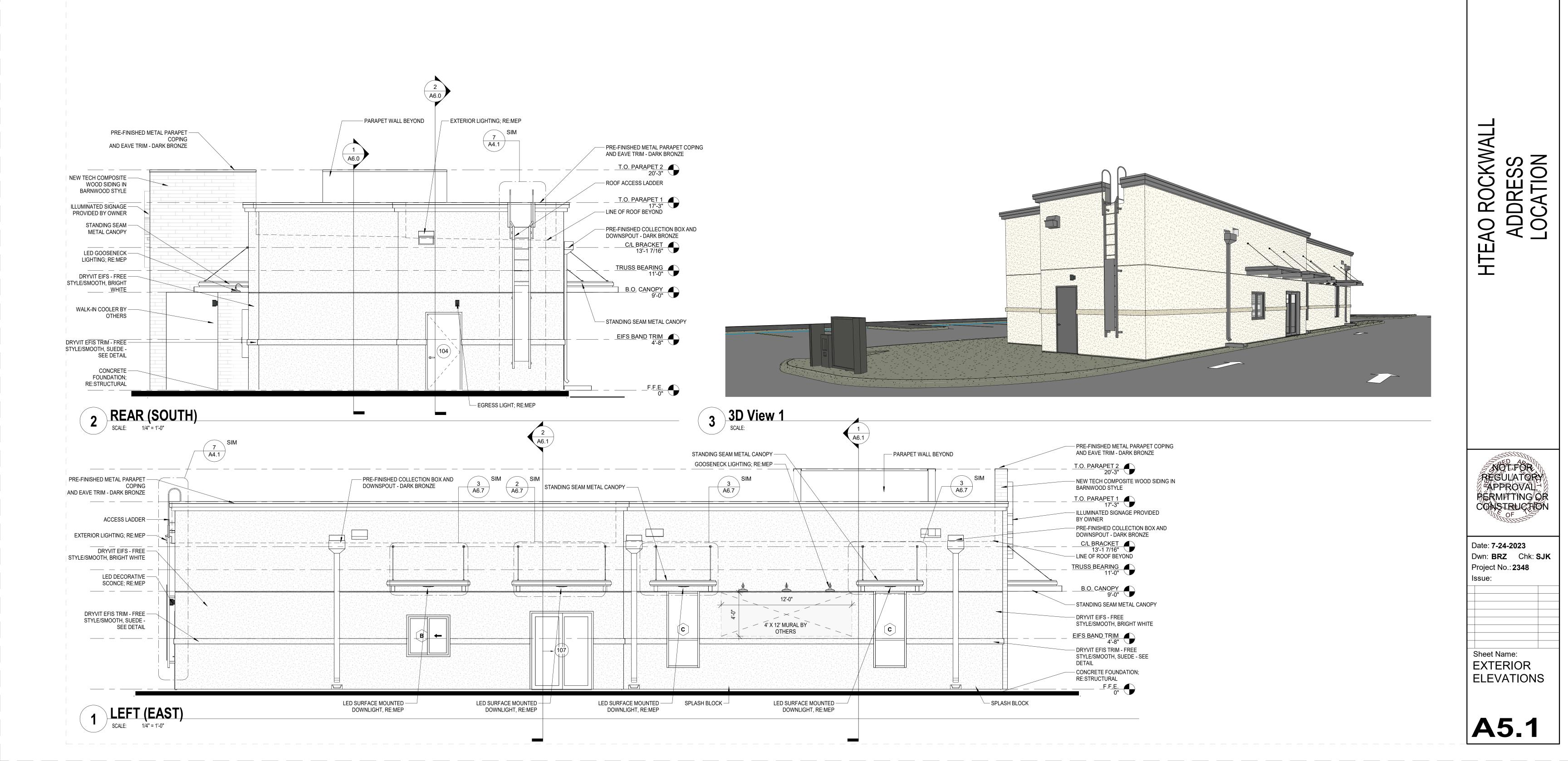


GENERAL NOTES

- 1. CONTRACTOR TO VERIFY ALL FINISHES WITH OWNER BEFORE ORDERING.
- 2. CONTRACTOR TO VERIFY ALL OPENINGS FOR DOORS AND WINDOWS BEFORE ORDERING
- 3. THE GENERAL CONTRACTOR SHALL BE RESPONSIBLE FOR PROPER PREPARATION OF ALL SURFACES IN SATISFACTORY MANOR. TOUCH-UP AND/OR REFINISH OF SURFACES DAMAGED BY SUBSEQUENT WORK SHALL BE THE RESPONSIBILITY OF THE GENERAL CONTRACTOR. ALL WORK SHALL BE PERFORMED IN CONFORMANCE WITH THE MANUFACTURER'S RECOMMENDED INSTALLATION METHODS.
- 4. ALL GLASS SUBJECT TO HUMAN IMPACT SHALL CONFORM TO THE STANDARDS SET FORTH BY CHAPTER 24 OF THE I.B.C.



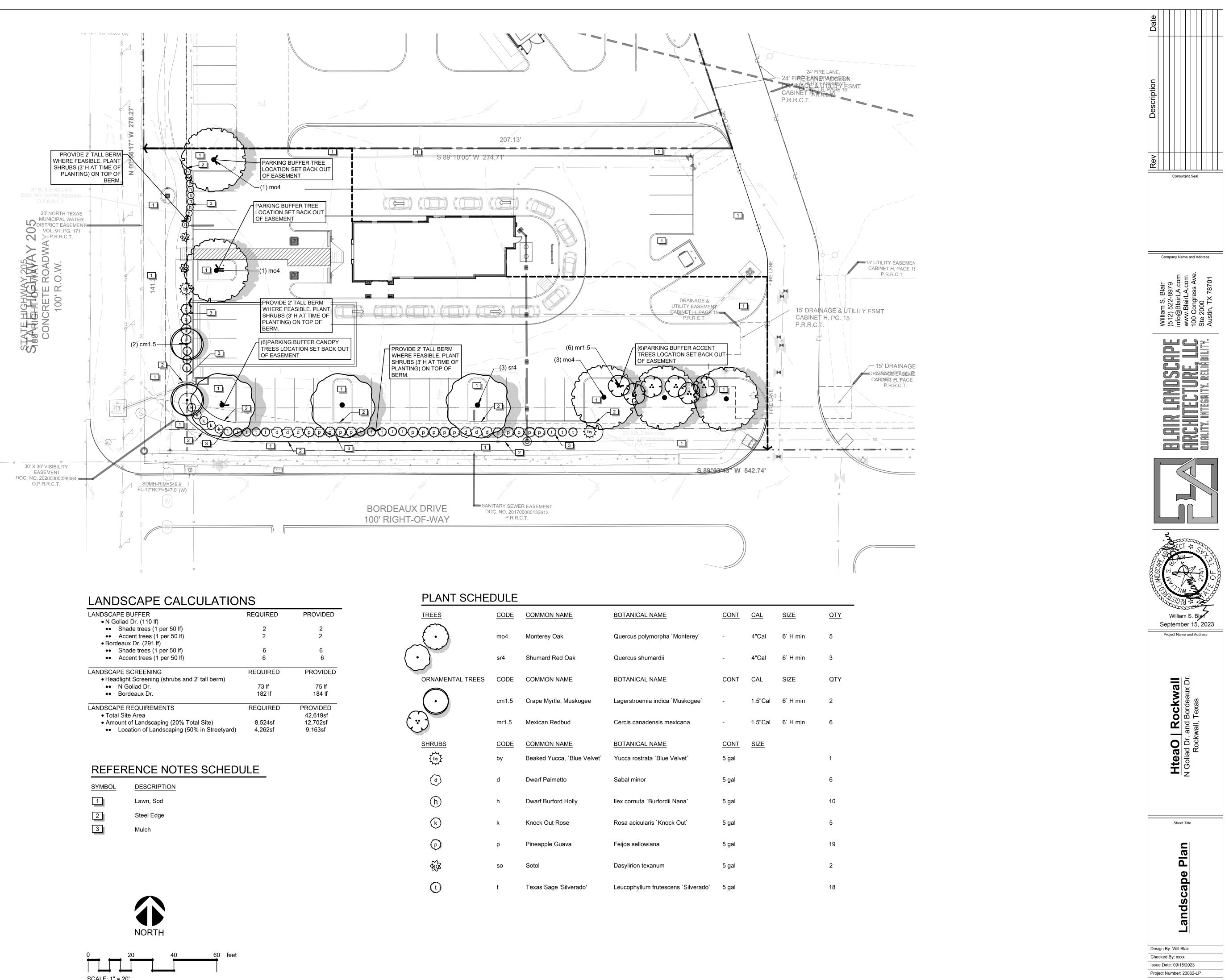
HTEAO ROCKWALL	ADDRESS	LOCATION	
REGI APF PERM CONS	ED AG TAFQ ULATO ROV ITTIN ITTIN OF C		1
Date: 7-2 Dwn: BR Project N Issue: 1 Revision 1	Z Cł	3	K te 1
Sheet Na EXTE ELEV	RIOF	-	
A	5.	0	



GENERAL NOTES

- 1. CONTRACTOR TO VERIFY ALL FINISHES WITH OWNER BEFORE ORDERING.
- 2. CONTRACTOR TO VERIFY ALL OPENINGS FOR DOORS AND WINDOWS BEFORE ORDERING
- 3. THE GENERAL CONTRACTOR SHALL BE RESPONSIBLE FOR PROPER PREPARATION OF ALL SURFACES IN SATISFACTORY MANOR. TOUCH-UP AND/OR REFINISH OF SURFACES DAMAGED BY SUBSEQUENT WORK SHALL BE THE RESPONSIBILITY OF THE GENERAL CONTRACTOR. ALL WORK SHALL BE PERFORMED IN CONFORMANCE WITH THE MANUFACTURER'S RECOMMENDED INSTALLATION METHODS.
- 4. ALL GLASS SUBJECT TO HUMAN IMPACT SHALL CONFORM TO THE STANDARDS SET FORTH BY CHAPTER 24 OF THE I.B.C.

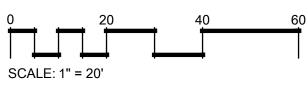




NDSCAPE BUFFER
• N Coliad Dr. (110 lf)

SYMBOL	DESCRIPTION
1	Lawn, Sod
2	Steel Edge
3	Mulch







	REQUIRED	PROVIDED
	2	2
	2	2
	6	6
	6	6
)	REQUIRED	PROVIDED
/	73 lf 182 lf	75 lf 184 lf
	REQUIRED	PROVIDED
	8,524sf	42,619sf 12,702sf
/ard)	4,262sf	9,163sf

PLANT SCHEDULE

PLANT SCHEDULE								
TREES	CODE	COMMON NAME	BOTANICAL NAME	CONT	CAL			
\bigcirc	mo4	Monterey Oak	Quercus polymorpha `Monterey`	-	4"C			
·	sr4	Shumard Red Oak	Quercus shumardii	-	4"C;			
ORNAMENTAL TREES	CODE	COMMON NAME	BOTANICAL NAME	CONT	CAL			
$\overline{\bigcirc}$	cm1.5	Crape Myrtle, Muskogee	Lagerstroemia indica `Muskogee`	-	1.5"			
	mr1.5	Mexican Redbud	Cercis canadensis mexicana	-	1.5"			
SHRUBS	CODE	COMMON NAME	BOTANICAL NAME	CONT	SIZE			
ۍکې ک by ک کېر	by	Beaked Yucca, `Blue Velvet`	Yucca rostrata `Blue Velvet`	5 gal				
d	d	Dwarf Palmetto	Sabal minor	5 gal				
h	h	Dwarf Burford Holly	llex cornuta `Burfordii Nana`	5 gal				
K	k	Knock Out Rose	Rosa acicularis `Knock Out`	5 gal				
\odot	р	Pineapple Guava	Feijoa sellowiana	5 gal				
ર્ફકે	SO	Sotol	Dasylirion texanum	5 gal				
Ð	t	Texas Sage 'Silverado'	Leucophyllum frutescens `Silverado`	5 gal				

OF 2

LANDSCAPE PLANTING SPECIFICATIONS

1) Guarantee - All labor, materials and plants will be guaranteed for a period of twelve (12) months after the final acceptance of work by Owner. All plants that have died or are unhealthy shall be replaced no later than 30 days from the anniversary date of the final acceptance. This guarantee does not apply to plant material that dies due to abnormal freezes, hail, abnormal high winds, or other acts of God, vandalism or lack of normal maintenance and watering. This guarantee does not apply to annual plantings.

2) Contractor is to verify all site dimensions and layout prior to the commencement of landscape construction. Any discrepancies between the drawings and the actual site conditions shall be brought to the attention of the owner's representative immediately. 3) Contractor is responsible for verification of the location of all underground utilities, repair to said utilities as a result of the work of the contractor shall be the responsibility of the contractor. Refer to the drawing for any additional information

4) Contractor is responsible for maintaining positive drainage in all shrub and turf planting areas.

5) Tree pits are to be the same depth as the root ball and 24" wider. Prior to planting the tree pit should be filled with water to check for good drainage. If water does not drain the Contractor should check with the Landscape Architect to relocate the tree. 6) Trees should be positioned in the center of the tree pits, back filled with soil that was excavated from the pit until the surface is level with the surrounding area and the crown of the plant is at the finished grade. Build a water basin around the tree (36" dia.). Water until planting pit is soaked and soil has settled. Add soil necessary to bring soil level flush with surrounding ground. Fill the basin with three (3) inches of compost.

7) All plant material shall conform to the standards of the latest edition of "American Standard for Nursery Stock" by The American Association of Nurserymen and "Grades and Standards" by The Texas Association of Nurserymen. A plant shall be dimensioned as it stands in its natural position. All plants shall be at least the minimum size indicated. Larger stock is acceptable at no additional cost, and providing that the larger plants will not be cut back to size indicated.

8) It is the landscape contractor's responsibility to provide plants free of disease or pests.

9) Space specified quantity of plant materials to evenly fill designated areas, adjusting spacing indicated on the drawings as required. Landscape architect or owner to have final approval of locations of all trees, shrubs and groundcover beds. 10) Contractor is responsible for removing all clods, rocks, concrete, trash and any other debris from beds prior to adding soil ix or plant material.

11) All planting beds should have three (3) inches of compost tilled into them to a depth of six (6) inches. A three (3) inch layer of shredded hardwood bark mulch should be applied to all beds after planting is completed. Four (4) inch pots and ground cover may be planted through the mulch.

12) Contractor is responsible for removal of trash and repair of hazardous conditions (tools, open holes, et.) on a daily basis by the end of the work day. 13) Water all plantings in bed areas thoroughly on a daily basis until final acceptance.

14) To prepare turf areas treat them with a selective herbicide two weeks prior to sodding or seeding. Then rake area to remove stones, sticks and other debris. Add two (2) inches of topsoil to the turf area. Rake area to a finish grade (1" below walks and curbs).

15) If sodding is to take place the sod should be gathered and planted within a 48 hour period. Lay the sod to form a solid mass with tight fitting joints. Butt ends and sides of sod and offset joints in adjacent courses. Roll sod to ensure good contact with soil. If planting on a slope be sure to lay courses parallel to the contours and secure sod with pins if necessary. Site preparation and maintenance will be the same for hydromulching. 16) Water sod daily so as to not allow turf blades to wilt. If necessary water twice per day.

17) Apply slow release fertilizer 15-15-15 or equal at a rate of 2 lbs. per 100 s.f. to all turf or planted areas.

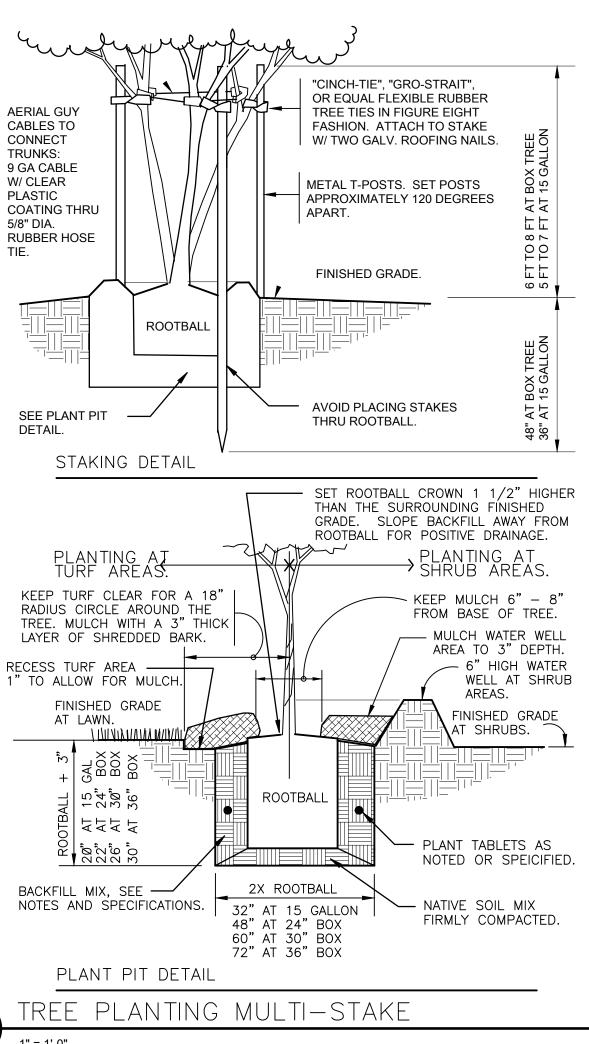
REFERENCE NOTE SPECIFICATIONS

LAWN AREAS - SOD / HYDROMULCH / SEED MIX structurally sound condition. 1. Lawn, Bermuda "Tif 419" Sod. Provide spray irrigation. Temporary irrigation only within septic fields 3) The regular maintenance, repair, or replacement, where necessary, of any reor Right of Way (R.O.W.). Pre emergent weed treatment recommended. screening or buffering.

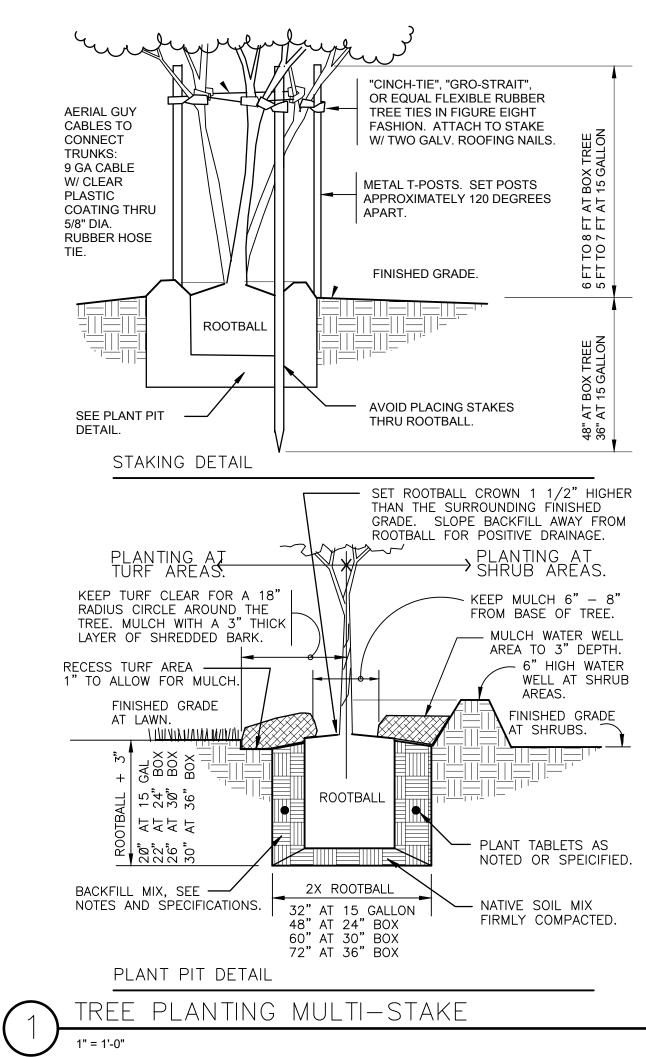
STEEL EDGE

be 1" above height of soil mat of sod.

MULCHES / GRAVELS / RIVER ROCK / BOULDERS 3. Mulch, Native Hardwood. 3" deep with drip irrigation. Ensure that drip line is placed above rootballs



FIN AT	IISHED GRADE LAWN.
`۲ +	GAL BOX BOX
ALL	15 24" 36"
DOTBALI	AT AT AT
Ō	



2. Steel edge, 3/16" x 4" landscape edging as manufactured by Ryerson, or equal, dark green and furnished with steel stakes. Install edging in smooth curves free of kinks. Final height of edging to

19) Contractor shall keep all construction areas and public streets free from accu of waste material. Upon completion of construction and prior to final approval con shall thoroughly clean the site of all trash, spilled soil, and litter, etc. that has resu from landscape construction operations. Repair all damage to finish grade include tailings from excavations, wheel ruts, etc. caused from construction. All debris, the excess materials and equipment shall be removed from the site prior to final acce 20) Remove all tags, ribbons and wires from all newly installed plant material.

LANDSCAPE MAINTENANCE REQUIREMENTS

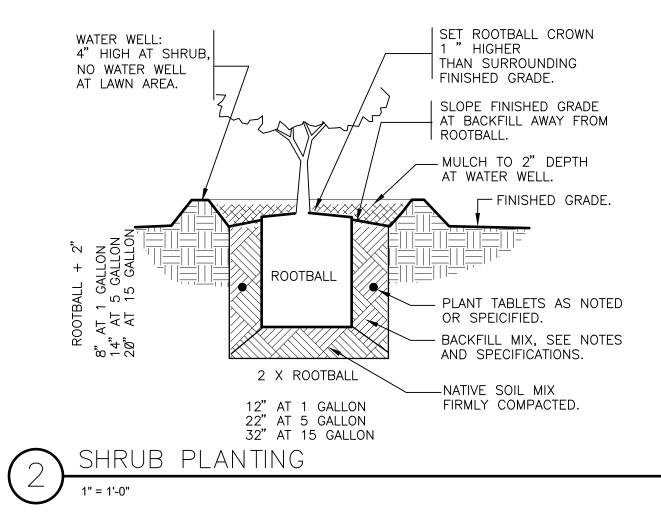
The owner shall be responsible for:

1) Regular maintenance of all required landscape areas and plant materials in a and healthy condition, free from diseases, pests, weeds, and litter. This mainten shall include weeding, watering, fertilization, pruning, mowing, edging, mulching needed maintenance, in accordance with generally accepted horticultural practic 2) The repair or replacement of required landscape structures (walls, fences, etc

4) All open space areas that are to be preserved as natural plant communities sh trimmed, at least once a year, of all exotic vegetation, lawn grasses, trash, or oth debris. Natural area should be mulched, pruned and otherwise maintained so th are vigorous.


IRRIGATION SPECIFICATIONS

1) Irrigation contractor will provide pipes for sleeves and specify locations for place of sleeves by general contractor prior to pouring concrete or laying asphalt. 2) Irrigation contractor will install all backflow prevention devices and all piping b the point of connection and the backflow preventer as per local governing author 3) Find location of backflow preventer, and automatic controller location shall be approved by the owner's authorized representative.




cumulation	4) 120 VAC electrical power source at controller location shall be provided by	.
ontractor sulted	others. The irrigation contractor shall make the final connection from the electrical source to the controller.	1
uding trash and	All sprinkler heads shall be set perpendicular to finish grade unless otherwise specified.	
ceptance.	6) The irrigation contractor shall flush and adjust all sprinkler heads and valves for	
	optimum coverage with minimal overspray onto walks, streets, walls, etc.	
	Head location is the responsibility of the irrigation contractor, with the understanding that all landscape areas will receive adequate water to provide for	
	vigorous growth of vegetation.	
	8) Irrigation contractor will replace or repair all items damaged by his work.	ľ
a vigorous	9) All work shall be installed in accordance with applicable codes and ordinances	
enance	for the City of Rockwall, Texas and the National Electrical Code and all governing	
g or other	authorities.	
ice.	10) The irrigation contractor is responsible for reporting any deficiency in water	
ic.) to a	pressure that would affect the operation of the irrigation system.	
	11) The irrigation contractor shall be a Registered Licensed Irrigator in the State of	
equired	Texas. Contractor must conform to all codes as stated in section 34 of the Texas Water Code and TNRCC.	
shall be	12) All remote control valves, gate valves, quick couplers and control wire and	
ther	computer cable pull pints shall be installed in approved valve boxes.	
hat plants	13) Irrigation Contractor shall procure all permits, licenses, and pay all charges and fees and give all necessary notices for the completion of work.	
	14) Contractor shall not disturb roots of existing trees. There shall be no machine	
	trenching below the dripline of existing trees.	
	15) Extreme care shall be exercised in excavating and working near utilities.	
acement	Contractor shall verify the location and condition of all utilities and be responsible	
	for damage to any utilities.	
between	16) Contractor shall clearly mark all exposed excavations, materials, and	
orities.	equipment. Cover or barricade trenches when the contractor is not on the site. Take	
e	all necessary precautions to protect and prevent injury to any persons on the site. 17) All automatic irrigation systems shall be equipped with a controller of dual or	
	multiple programming. Controllers shall have multiple cycle start capacity and a	
	flexible calendar program, including the capacity of being set to water every five	
	days. All automatic irrigation systems shall be equipped with a rain sensor shutoff	
	device.	


18) Irrigation in Texas is regulated by the Texas Commission on Environmental Quality, www.tceq.texas.gov, (512) 239-1000



Consultant Seal









Landscape Details & pecification

S

Sheet Title

Design By: Will Blair Checked By: xxxx Issue Date: 09/15/2023 Project Number: 23062-LP

CITY OF ROCKWALL

ORDINANCE NO. <u>23-XX</u>

SPECIFIC USE PERMIT NO. <u>S-2XX</u>

AN ORDINANCE OF THE CITY COUNCIL OF THE CITY OF ROCKWALL, TEXAS, AMENDING PLANNED DEVELOPMENT DISTRICT 70 (PD-70) [ORDINANCE NO. 19-41] AND THE UNIFIED DEVELOPMENT CODE (UDC) [ORDINANCE NO. 20-02] OF THE CITY OF ROCKWALL, ROCKWALL COUNTY, TEXAS, AS PREVIOUSLY AMENDED, SO AS TO GRANT A SPECIFIC USE PERMIT (SUP) FOR A RESTAURANT WITH LESS THAN 2.000 SF WITH DRIVE-THROUGH OR DRIVE-IN ON A 0.93-ACRE PORTION OF A LARGER 5.16-ACRE PARCEL OF LAND IDENTIFIED AS LOT 13, BLOCK A, STONE CREEK RETAIL ADDITION, CITY OF ROCKWALL, ROCKWALL COUNTY, TEXAS: AND MORE SPECIFICALLY DESCRIBED AND DESCRIBED IN EXHIBIT 'A' AND DEPICTED IN EXHIBIT 'B' OF THIS ORDINANCE; PROVIDING FOR SPECIAL CONDITIONS; PROVIDING FOR A PENALTY OF FINE NOT TO EXCEED THE SUM OF TWO THOUSAND DOLLARS (\$2,000.00) FOR EACH OFFENSE; PROVIDING FOR A SEVERABILITY CLAUSE; PROVIDING FOR A REPEALER CLAUSE; PROVIDING FOR AN EFFECTIVE DATE.

WHEREAS, the City has received a request from Clay Cristy of ClayMoore Engineering for the approval of a Specific Use Permit (SUP) for a *Restaurant with Less Than 2,000 SF with Drive-Through or Drive-In* for the purpose of constructing a restaurant with drive-through on a 0.93-acre portion of a larger 5.16-acre parcel of land identified as Lot 13, Block A, Stone Creek Retail Addition, City of Rockwall, Rockwall County, Texas, zoned Planned Development District 70 (PD-70) for General Retail (GR) District land uses, situated within the North SH-205 Overlay (N. SH-205 OV) District, generally located at the northeast corner of the intersection of N. Goliad Street [*SH-205*] and Bordeaux Drive, and being more specifically described in *Exhibit 'A'* and depicted in *Exhibit 'B'* of this ordinance, which herein after shall be referred to as the *Subject Property* and incorporated by reference herein; and

WHEREAS, the Planning and Zoning Commission of the City of Rockwall and the governing body of the City of Rockwall, in compliance with the laws of the State of Texas and the ordinances of the City of Rockwall, have given the requisite notices by publication and otherwise, and have held public hearings and afforded a full and fair hearing to all property owners generally, and to all persons interested in and situated in the affected area and in the vicinity thereof, the governing body in the exercise of its legislative discretion has concluded that Planned Development District 70 (PD-70) [*Ordinance No. 19-41*] and the Unified Development Code (UDC) [*Ordinance No. 20-02*] of the City of Rockwall should be amended as follows:

NOW, THEREFORE, **BE IT ORDAINED** by the City Council of the City of Rockwall, Texas;

SECTION 1. Planned Development District 70 (PD-70) [*Ordinance No. 19-41*] and the Unified Development Code (UDC) [*Ordinance No. 20-02*] of the City of Rockwall, as heretofore amended, be and the same is hereby amended so as to grant a Specific Use Permit (SUP) for a *Restaurant*

with Less Than 2,000 SF with Drive-Through or Drive-In in accordance with Article 04, Permissible Uses, of the Unified Development Code (UDC) [Ordinance No. 20-02] on the Subject Property; and,

SECTION 2. That the Specific Use Permit (SUP) shall be subject to the requirements set forth in Subsection 04.04, *General Retail (GR) District*, and Subsection 06.11, North *SH-205 Overlay (N. SH-205 OV) District*, of Article 05, *District Development Standards*, of the Unified Development Code (UDC) [*Ordinance No. 20-02*] and to the requirements set forth in Planned Development District 70 (PD-70) [*Ordinance No. 19-41*] -- as heretofore amended and may be amended in the future -- and with the following conditions:

2.1 OPERATIONAL CONDITIONS

The following conditions pertain to the operation of a *Restaurant with Less Than 2,000 SF with Drive-Through or Drive-In* on the *Subject Property* and conformance to these conditions is required for continued operation:

- 1) The development of the *Subject Property* shall generally conform to the <u>Concept Plan</u> as depicted in *Exhibit 'B'* of this ordinance.
- 2) The development of the Subject Property shall generally conform to the <u>Landscape Plan</u> as depicted in Exhibit 'C' of this ordinance; however, additional landscaping shall be required around the dumpster enclosure, adjacent to N. Goliad Street [SH-205] -- especially in the areas where headlights will be visible from the drive-through lane --, and along the northern property line adjacent to the drive-through lane.

2.2 COMPLIANCE

Approval of this ordinance in accordance with Subsection 02.02, *Specific Use Permits (SUP)* of Article 11, *Development Applications and Review Procedures*, of the Unified Development Code (UDC) will require the *Subject Property* to comply with the following:

 Upon obtaining a Certificate of Occupancy (CO), should the business owner operating under the guidelines of this ordinance fail to meet the minimum operational requirements set forth herein and outlined in the Unified Development Code (UDC), the City may (after proper notice) initiate proceedings to revoke the Specific Use Permit (SUP) in accordance with Subsection 02.02(F), Revocation, of Article 11, Development Applications and Revision Procedures, of the Unified Development Code (UDC) [Ordinance No. 20-02].

SECTION 3. That the official zoning map of the City be corrected to reflect the changes in zoning described herein.

SECTION 4. That all ordinances of the City of Rockwall in conflict with the provisions of this ordinance be, and the same are hereby repealed to the extent of that conflict.

SECTION 5. Any person, firm, or corporation violating any of the provisions of this ordinance shall be deemed guilty of a misdemeanor and upon conviction shall be punished by a penalty of fine not to exceed the sum of *TWO THOUSAND DOLLARS (\$2,000.00)* for each offence and each and every day such offense shall continue shall be deemed to constitute a separate offense.

SECTION 6. If any section or provision of this ordinance or the application of that section or

provision to any person, firm, corporation, situation or circumstance is for any reason judged invalid, the adjudication shall not affect any other section or provision of this ordinance or the application of any other section or provision to any other person, firm, corporation, situation or circumstance, and the City Council declares that it would have adopted the valid portions and applications of the ordinance without the invalid parts and to this end the provisions of this ordinance shall remain in full force and effect.

SECTION 7. That this ordinance shall take effect immediately from and after its passage.

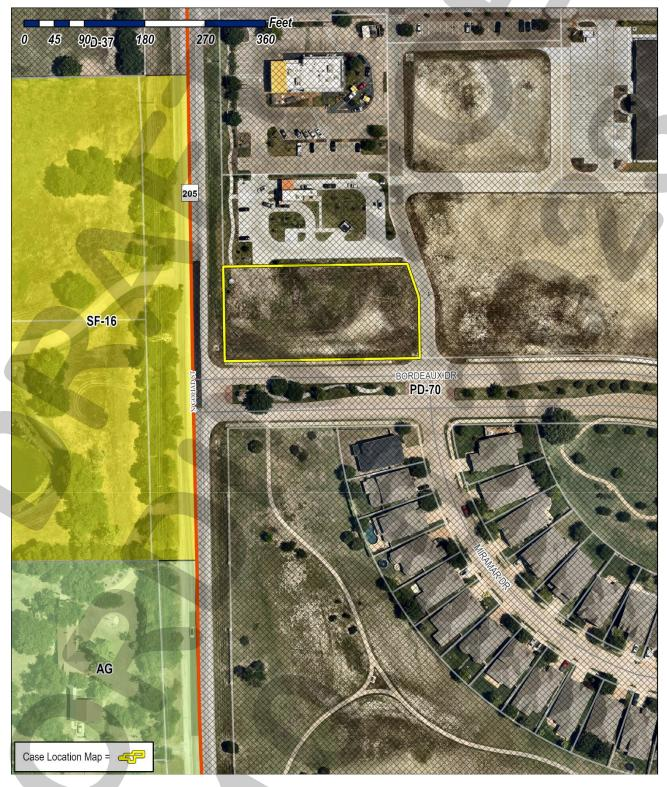
PASSED AND APPROVED BY THE CITY COUNCIL OF THE CITY OF ROCKWALL, TEXAS, THIS THE 6th DAY OF NOVEMBER, 2023.

	Trace Johannessen, Mayor	
ATTEST:		
Kristy Teague, <i>City Secretary</i>		
APPROVED AS TO FORM:		
Frank J. Garza, City Attorney		
1 st Reading: <u>October 18, 2023</u>		
2 nd Reading: <u>November 6, 2023</u>		

Exhibit 'A' Location Map

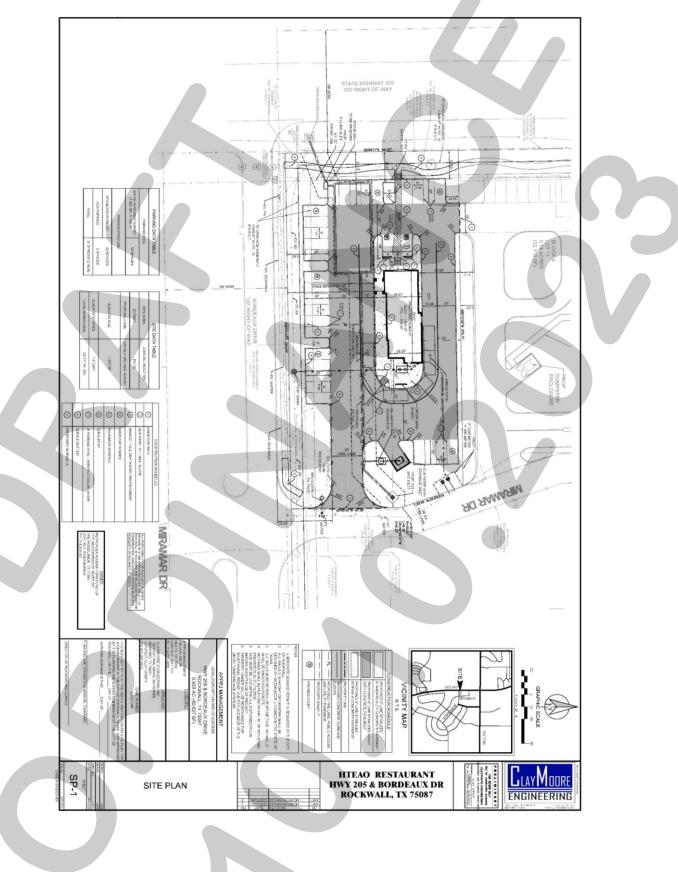
Address: NEC of N. Goliad Street [SH-205] and Bordeaux Drive

Legal Description: Lot 13, Block A, Stone Creek Retail Addition



Z2023-048: SUP for Restaurant Less Than 2,000 SF Page | 4 Ordinance No. 23-XX; SUP # S-2XX

Exhibit 'B': Concept Plan



Z2023-048: SUP for Restaurant Less Than 2,000 SF Page | 5 Ordinance No. 23-XX; SUP # S-2XX

Exhibit 'C': Landscape Plan

